Templeogue / Rathfarnham to City Centre Core Bus Corridor Scheme

Compulsory Purchase Order

**Site Notices** 



SUSTAINABLE TRANSPORT FOR A BETTER CITY.

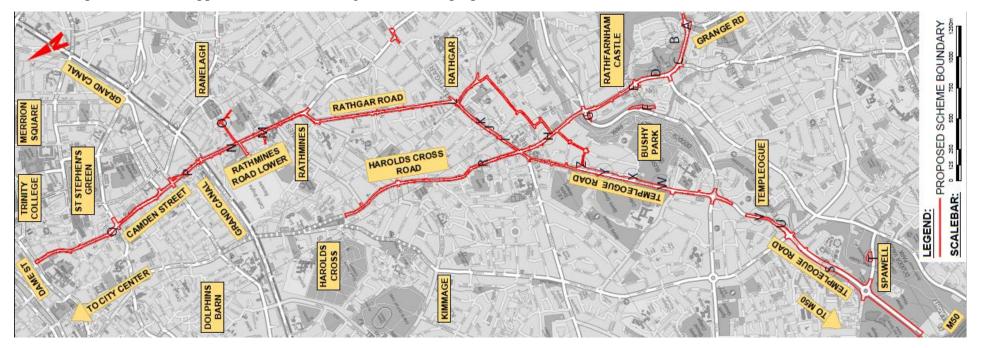
Templeogue / Rathfarnham to **City Centre Core Bus Corridor** Scheme Compulsory Purchase Order **Site Notice Locations** 



**Date** 12 April 2023 **Job No/Ref** 268401-00

### 1 Templeogue /Rathfarnham to City Centre Proposed Location for Site Notices

This document has been prepared to outline the locations for site notices along the Templeogue / Rathfarnham to City Centre Core Bus Corridor (CBC) Scheme as part of the CPO application. The following locations are proposed:



Arup | F0.13 Page 1 of 24

Subject Templeogue / Rathfarnham to City Centre Core Bus Corridor Scheme - Proposed Locations of Site Notices

**Date** 12 April 2023 **Job No/Ref** 268401-00



Location	Qty of A3 Notices	Fixing
1	2	To pole
2	1	To pole
3a	2	To pole
3b	2	Stakes
4a	4	To railings
4b	4	To railings
4c	4	To railings
5	2	To pole
6	2	To pole
7a	2	To pole
7b	2	To pole
8	4	To pole
9	3	To pole
10	3	To pole
11	3	To pole
12	2	To pole
13	4	To pole
14	2	To railings
15	2	To pole
16	2	To pole

Location	Qty of A3 Notices	Fixing
17	1	To pole
18	1	To pole
19	2	To pole
20	1	To pole
21	1	To pole
22	2	To railing
23	1	To pole
24	4	To pole
25	4	To railing
26	2	To railing
27	1	To pole
28	1	To pole
29	3	To railings
30a	2	To pole
30b	2	Stakes
31a	3	Stakes
31b	3	Stakes
31c	3	To railing
32	1	Stakes

Page 2 of 24

**Date** 12 April 2023 **Job No/Ref** 268401-00

ID	CPO Ref	Description	Number/Location of Notices	Placement and Quantum
1	1022(1).1h	SDCC Land – Currently being used as a construction compound	1 no. notice at Grange Road (R822)	2 x A3 fixed to public lighting pole with sign facing footpath
2	AA	Grange Road Car Park Public ROW to be extinguished	1 no. notice at Grange Road (R822)	1 x A3 fixed to public lighting pole with sign facing footpath

Page 3 of 24

**Date** 12 April 2023 **Job No/Ref** 268401-00

ID	CPO Ref	Description	Number/Location of Notices	Placement and Quantum
3a & 3b	1021(1).1h	SDCC Land – Bring centre and Grassed area	1 no. notices at Grange Road (R822) and 1 no. notice at Grange Road (R821)	2 x A3 driven into grass in verge between boundary wall and footpath to SDCC bring centre.

Page 4 of 24

**Date** 12 April 2023 **Job No/Ref** 268401-00

ID	CPO Ref	Description	Number/Location of Notices	Placement and Quantum
4a 4b & 4c	CPO Ref  1001(1).1f 1002(1).1f 1005(1).1f 1001(2).2f 1002(2).2f CB CC EB	Description  Rathfarnham  Castle	Number/Location of Notices   The state of th	Placement and Quantum  Openion  Openion
			3 no. notices at entrance/exit to Rathfarnham Castle & Park	4 x A3 fixed to railing adjacent to entrance to Rathfarnham Castle Park

Page 5 of 24

**Date** 12 April 2023 **Job No/Ref** 268401-00

ID	CPO Ref	Description	Number/Location of Notices	Placement and Quantum
				4 x A3 fixed to railing adjacent to entrance to Rathfarnham Castle from the cark park.
				4 x A3 fixed to railing adjacent to entrance to Rathfarnham Castle from Rathfarnham Wood

Page 6 of 24

**Date** 12 April 2023 **Job No/Ref** 268401-00

ID	CPO Ref	Description	Number/Location of Notices	Placement and Quantum
5	1006(1).2d EC	Village Green entrance – Multi- Occupancy property		
6	1004(1).2f	SDCC Land - Existing compound	1 no. notice at entrance to Village Green  1 no. notice at entrance to existing compound	2 x A3 fixed on overhead cable pole with sign facing footpath  2 x A3 fixed on public lighting pole

Page 7 of 24

**Date** 12 April 2023 **Job No/Ref** 268401-00

ID	CPO Ref	Description	Number/Location of Notices	Placement and Quantum
7a & 7b	1068(1).1f	SDCC Land – Grassed area adjacent to Dodder View Road	2 no. notices at Dodder View Road	2 x A3 fixed on pole  2 x A3 fixed on public lighting pole

Page 8 of 24

**Date** 12 April 2023 **Job No/Ref** 268401-00

ID	CPO Ref	Description	Number/Location of Notices	Placement and Quantum
8	1034(1).1d 1034(2).2d CD ED	Wasdale House & McGlynn Car Dealership entrance	1 no. notice at entrance to Wasdale House and McGlynn Car Dealership	4 x A3 fixed to ramps sign pole approx. 30m south of entrance
9	1040(1).1d 1040(2).2d	Earls Court Entrance – Multi- occupancy property	1 no. notice at entrance to Earls Court	3 x A3 fixed to public lighting pole with sign facing footpath

Page 9 of 24

**Date** 12 April 2023 **Job No/Ref** 268401-00

ID	CPO Ref	Description	Number/Location of Notices	Placement and Quantum
10	1042(1).1d 1042(2).2d	76A Terenure Road East - Multi- occupancy property	1 no. notice at entrance to Annsley Lodge	3 x A3 fixed on adjacent telephone pole facing footpath
11	1063(1).1d 1063(2).2d	Private property entrance	1 no. notice at entrance to 65 Terenure Road East (R114)	3 x A3 fixed on lighting column approx. 20m west of property entrance

Arup | F0.13

**Date** 12 April 2023 **Job No/Ref** 268401-00

ID	CPO Ref	Description	Number/Location of Notices	Placement and Quantum
12	1058(1).1d 1058(2).2d	60 Terenure Road East – Multi- occupancy property	1 no. notice at entrance to 60 Terenure Road East (R114)	2 x A3 fixed on public lighting pole with sign facing footpath
13	1067(1).1d 1067(2).2d CE EE	Laneway adjacent to 57 Terenure Road East	1 no. notice to entrance to laneway at Terenure Road East (R114)	4 x A3 fixed to public lighting pole with sign facing footpath

Page 11 of 24

**Date** 12 April 2023 **Job No/Ref** 268401-00

ID	CPO Ref	Description	Number/Location of Notices	Placement and Quantum
14	1059(1).1d 1059(2).2d	58 Terenure Road East – Multi- occupancy property	1 no. notice at entrance to 58 Terenure Road East (R114)	2 x A3 fixed to property railings

Arup | F0.13 Page 12 of 24

**Date** 12 April 2023 **Job No/Ref** 268401-00

ID	CPO Ref	Description	Number/Location of Notices	Placement and Quantum
15	1060(1).1d 1060(2).2d	56 Terenure Road East – Multi- occupancy property	1 no. notice on Terenure Road East (R114)	2 x A3 on public lighting pole approx. 15m east of property entrance, with sign facing footpath

Arup | F0.13 Page 13 of 24

**Date** 12 April 2023 **Job No/Ref** 268401-00

ID	CPO Ref	Description	Number/Location of Notices	Placement and Quantum
16	1061(1).1d 1061(2).2d	Private property entrance	1 no. notice on Terenure Road East (R114)	2 x A3 fixed 'ramps' sign pole, with sign facing footpath

Arup | F0.13 Page 14 of 24

**Date** 12 April 2023 **Job No/Ref** 268401-00

ID	CPO Ref	Description	Number/Location of Notices	Placement and Quantum
17	BA	Public Right of Way at Highfield Road	1 no. notice at Rathgar Road	1 x A3 fixed to public lighting pole with sign facing footpath
18	BB	Public Right of Way at Williams Park	1 no. notice at Williams Park	1 x A3 fixed to public lighting pole with sign facing footpath

Arup | F0.13 Page 15 of 24

**Date** 12 April 2023 **Job No/Ref** 268401-00

ID	CPO Ref	Description	Number/Location of Notices	Placement and Quantum
19	1077(1).2d	Lissenfield – Multi- occupancy property	1 no. notice at entrance to Lissenfield.	2 x A3 fixed to public lighting pole facing footpath
20	BC	Public Right of Way at Mountpleasant Avenue Lower	1 no. notice at Mountpleasant Avenue Lower	1 x A3 fixed on overhead cable pole, facing footpath

Arup | F0.13 Page 16 of 24

**Date** 12 April 2023 **Job No/Ref** 268401-00

ID	CPO Ref	Description	Number/Location of Notices	Placement and Quantum
21	BD	Public Right of Way at Lennox Street	1 no. notice at Lennox Street	1 x A3 fixed on 'no right turn' sign pole, with sign facing footpath

Arup | F0.13 Page 17 of 24

**Date** 12 April 2023 **Job No/Ref** 268401-00

ID	CPO Ref	Description	Number/Location of Notices	Placement and Quantum
22	1099(1).1e	DCC Land – Grassed area at Redmond's Hill	1 no. notice at Redmond's Hill	2 x A3 fixed to railings adjacent apartment entrance
23	BE	Public Right of Way at Bishop Street	1 no. notice at Bishop Street	1 x A3 fixed on public lighting column, with sign facing footpath

Arup | F0.13 Page 18 of 24

**Date** 12 April 2023 **Job No/Ref** 268401-00

ID	CPO Ref	Description	Number/Location of Notices	Placement and Quantum
24	1056(1).1e 1056(2).2e CF EF	Eaton Hall Entrance – Multi- occupancy property	1 no. notice at Eaton Hall entrance	4 x A3 on parking sign pole, with sign facing footpath
25	1021(2).1f 1100(1).1f 1100(2).2f CG EG	SDCC Land – Landscaped area	1 no. notice at Templeogue Road	4 x A3 on railing adjacent to pedestrian access to Rossmore Lawns, with sign facing Templeogue Road.

Arup | F0.13 Page 19 of 24

**Date** 12 April 2023 **Job No/Ref** 268401-00

ID	CPO Ref	Description	Number/Location of Notices	Placement and Quantum
26	1021(3).2f	SDCC Land – Existing compound	1 no. notice at Spawell Road	2 x A3 fixed to permanent railing
27	AB	Public Right of Way at first access to 248- 258 Templeogue Road	1 no. notice at Temeplogue Road	1 x A3 fixed to directional information sign pole

Arup | F0.13

**Date** 12 April 2023 **Job No/Ref** 268401-00

ID	CPO Ref	Description	Number/Location of Notices	Placement and Quantum
28	BF	Public Right of Way at second access to 248- 258 Templeogue Road	1 no. notice at Temeplogue Road	1 x A3 fixed on overhead cable pole, with sign facing footpath
29	1110(1).1d 1110(2).2d	Ashfield Place Entrance – Multi- occupancy property	1 no. notice at Ashfield Place entrance	3 x A3 fixed on railing adjacent to entrace, with sign facing public footpath

Arup | F0.13 Page 21 of 24

**Date** 12 April 2023 **Job No/Ref** 268401-00

ID	CPO Ref	Description	Number/Location of Notices	Placement and Quantum
30a & 30b	1099(4).1f 1099(5).2f	DCC Land – Bushy Park	2 no. notices at Bushy Park	2 x A3 fixed to share space sign pole  2 x A3 fixed on stake to the tree

Arup | F0.13

**Date** 12 April 2023 **Job No/Ref** 268401-00

ID	CPO Ref	Description	Number/Location of Notices	Placement and Quantum
31a 31b & 31c	1099(2).1h 1099(3).1h	DCC Land – Landscaped area	3 no. notices at landscaped area between Tempelogue Road and Rathdown Drive	3 x A3 driven into grass area at the start of trail with sign facing the trail  3 x A3 driven into grass west of where path intersects, sign to face north-east direction

Arup | F0.13 Page 23 of 24

**Date** 12 April 2023 **Job No/Ref** 268401-00

ID	CPO Ref	Description	Number/Location of Notices	Placement and Quantum
				3 x A3 fixed to the railing north-east of the mini-roundabout
32	AC	Public Right of Way at Templeogue Road	1 no. notice at Tempelogue Road	1 x A3 driven into grass adjacent to bus stop

Arup | F0.13

Templeogue / Rathfarnham to City Centre Core Bus Corridor Scheme Compulsory Purchase Order **Site Notices** 







# TEMPLEOGUE / RATHFARNHAM TO CITY CENTRE CORE BUS CORRIDOR SCHEME COMPULSORY PURCHASE ORDER 2023 SITE NOTICE

NOTICE IS HEREBY GIVEN THAT THE NATIONAL TRANSPORT AUTHORITY HAS MADE:

## TEMPLEOGUE / RATHFARNHAM TO CITY CENTRE CORE BUS CORRIDOR SCHEME COMPULSORY PURCHASE ORDER 2023

WHICH IS BEING SUBMITTED TO AN BORD PLEANÁLA FOR CONFIRMATION

IF CONFIRMED, THIS ORDER WILL AUTHORISE THE NATIONAL TRANSPORT AUTHORITY TO ACQUIRE COMPULSORILY THE FOLLOWING LAND AS DESCRIBED IN PART I OF THE SCHEDULE (SEE ACCOMPANYING EXTRACT) FOR THE PURPOSES OF CONSTRUCTION OF THE TEMPLEOGUE / RATHFARNHAM TO CITY CENTRE CORE BUS CORRIDOR SCHEME FOR THE PURPOSES OF FACILITATING PUBLIC TRANSPORT, AND TOGETHER WITH ALL ANCILLARY AND CONSEQUENTIAL WORKS ASSOCIATED THEREWITH.

A copy of the Order and of the maps referred to in it may be seen at:

National Transport Authority
Dún Scéine
Harcourt Lane
Dublin 2, D02 WT20

Opening Hours Monday to Friday 9:15 to 16:00 An Bord Pleanála, 64 Marlborough Street, Dublin 1, D01 V902

Opening Hours Monday to Friday 9:15 to 17:30

on working days between the times shown from Tuesday 25th of April to Tuesday 30th June 2023.

A copy of the Order and of the maps referred to in it are also available on the National Transport Authority website for the Templeogue / Rathfarnham to City Centre Core Bus Corridor Scheme at: <a href="https://www.templeoguerathfarnhamscheme.ie">www.templeoguerathfarnhamscheme.ie</a>

Any objection to the Order should be made in writing to An Bord Pleanála (Strategic Infrastructure Division), 64 Marlborough Street, Dublin 1, D01 V902, so as to reach the said Board before 5.30pm on the 30<sup>th</sup> day of June 2023.

Additional information in relation to the Templeogue / Rathfarnham to City Centre Core Bus Corridor Scheme including a copy of the Environmental Impact Assessment Report (EIAR) and the Natura Impact Statement (NIS) are also available at the above location for inspection and/or purchase (in the case of the EIAR/NIS) and for inspection and downloading on the above mentioned website. Submissions may be made in writing to An Bord Pleanála in relation to (i) the likely effects on the environment of the proposed road development, if carried out, (ii) the implications of the proposed road development, if carried out, for proper planning and sustainable development in the area in which it is proposed to situate the proposed road development, and (iii) the likely significant effects of the proposed road development on European Sites between **Tuesday 25**th **April** and **Tuesday 30**th **June 2023**. Any submissions/observations must be accompanied by a fee of €50 (except for certain prescribed bodies) and must be received by the Board not later than 5.30 p.m. on the 30th June 2023.

Such submissions/observations must also include the following information:

- The name of the person making the submission or observation, the name of the person acting on his or her behalf, if any, and the address to which any correspondence relating the application should be sent,
- The subject matter of the submission or observation, and
- The reasons, consideration and arguments on which the submission or observation is based in full (Article 217 of the Planning and Development Regulations 2001, as amended, refers)

Submissions/observations can also be made on the An Bord Pleanála website at the following address: <a href="https://online.pleanala.ie/en-ie/sid/observation">https://online.pleanala.ie/en-ie/sid/observation</a>. Any enquiries relating to the application process should be directed to the Strategic Infrastructure Development Section of An Bord Pleanála (Tel. 01-8588100).

A person may question the validity of any decision by the Board on a proposed road development by way of an application for judicial review under the Rules of the Superior Courts (and in particular Order 84 of the Rules of the Superior Courts contained in S.I. No. 15 of 1986 as amended) and in accordance with sections 50, 50A and 50B of the Planning and Development Act 2000 (as amended).

Practical information on the review mechanism can also be accessed under the heading: "Legal Notices - Judicial Review Notice" on An Bord Pleanála website www.pleanala.ie. This information is also available on the Citizens Information Service website www.citizensinformation.ie.

Signed:

Aidan Gallagher

Head of Bus Connects Dublin Infrastructure,

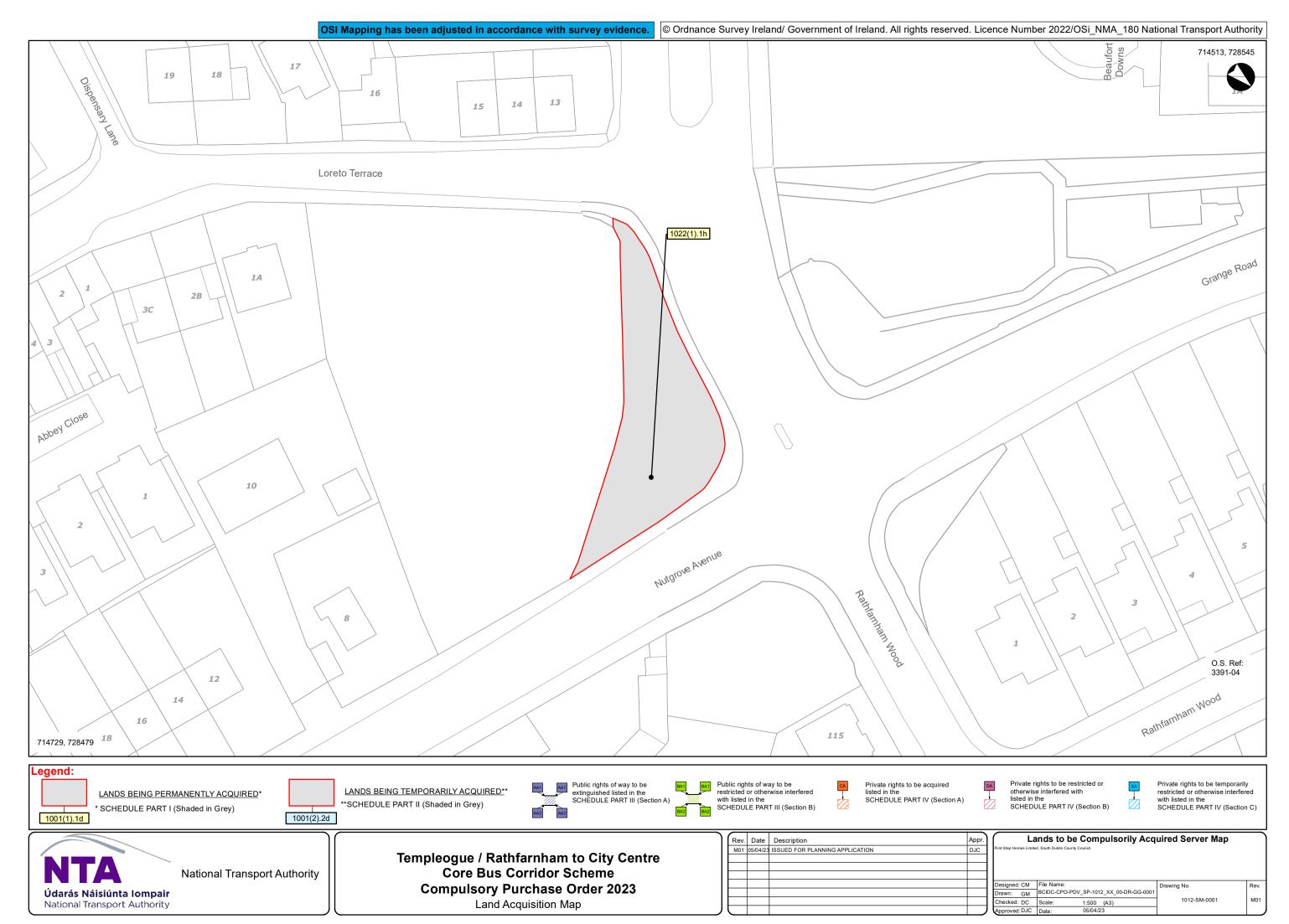
National Transport Authority

### SCHEDULE (EXTRACT)

PART I
Lands Being Permanently Acquired

Date of erection of site notice: 20/04/2023

Number on map deposited at		y, Description and nation of land	Owners or Reputed Owners	Lessees or Reputed Lessees	Occupiers
NTA					
1022(1).1h	Area (Ha):	0.05657	First Step Homes	None	Owner(s)
	Area (m2):	565.7	Limited,		
	Description:	Zoned	12 Northbrook Road,		
	County:	Dublin	Ranelagh,		
	Address:	Green Area at	Dublin 6		
		junction of Grange			
		Road & Nutgrove	South Dublin County		
		Avenue,	Council,		
		Rathfarnham, Dublin	County Hall,		
		14	Tallaght,		
			Dublin 24,		
			D24A3XC		











# TEMPLEOGUE / RATHFARNHAM TO CITY CENTRE CORE BUS CORRIDOR SCHEME COMPULSORY PURCHASE ORDER 2023

# NOTICE OF EXTINGUISHMENT OF EXISTING PUBLIC RIGHT OF WAY

### SITE NOTICE

NOTICE IS HEREBY GIVEN THAT THE NATIONAL TRANSPORT AUTHORITY HAS MADE:

# TEMPLEOGUE / RATHFARNHAM TO CITY CENTRE CORE BUS CORRIDOR SCHEME COMPULSORY PURCHASE ORDER 2023

WHICH IS BEING SUBMITTED TO AN BORD PLEANÁLA FOR CONFIRMATION

IF CONFIRMED, THIS ORDER WILL AUTHORISE THE NATIONAL TRANSPORT AUTHORITY TO EXTINGUISH THE FOLLOWING PUBLIC RIGHT OF WAY AS DESCRIBED IN PART III (SECTION A) OF THE SCHEDULE (EXTRACT BELOW).

# SCHEDULE (EXTRACT) PART III (Section A)

	,
Reference on the deposited	Description of public rights of way to be extinguished
map at the nominated office	
locations or NTA website	
AA	All rights over that section of the public right of way on the existing
	footpath connecting to the Grange Road Car Park in the County of Dublin
	and between the lines AA1 and AA2, shown coloured purple on the Deposit
	Map reference 1012-DM-0001.
	and between the lines AA1 and AA2, shown coloured purple on the Deposi

A copy of the Order and of the maps referred to in it are also available on the National Transport Authority website for the Templeogue / Rathfarnham to City Centre Core Bus Corridor Scheme at: www.templeoguerathfarnhamscheme.ie

Any objection to the order should be made in writing to An Bord Pleanála (Strategic Infrastructure Division), 64 Marlborough Street, Dublin 1, D01 V902, so as to reach the said Board before 5.30pm on the 30<sup>th</sup> day of June 2023.

Additional information in relation to the Templeogue / Rathfarnham to City Centre Core Bus Corridor Scheme including a copy of the Environmental Impact Assessment Report (EIAR) and the Natura Impact Statement (NIS) are also available at the above location for inspection and/or purchase (in the case of the EIAR/NIS) and for inspection and downloading on the above mentioned website. Submissions/observations may be made in writing to An Bord Pleanála in relation to (i) the likely effects on the environment of the proposed road development, if carried out, (ii) the implications of the proposed road development, if carried out, for proper planning and sustainable development in the area in which it is proposed to situate the proposed road development, and (iii) the likely significant effects of the proposed road development on a European site between **Tuesday 25<sup>th</sup> April** and **Tuesday 30<sup>th</sup> June 2023.** 

Any submissions/observations must be accompanied by a fee of €50 (except for certain prescribed bodies) and must be received by the Board not later than 5.30 p.m. on the 30<sup>th</sup> June 2023.

Such submissions/observations must also include the following information:

- The name of the person making the submission or observation, the name of the person acting on his or her behalf, if any, and the address to which any correspondence relating the application should be sent,
- The subject matter of the submission or observation, and
- The reasons, consideration and arguments on which the submission or observation is based in full (Article 217 of the Planning and Development Regulations 2001, as amended, refers)

Submissions/observations can also be made on the An Bord Pleanála website at the following address: <a href="https://online.pleanala.ie/en-ie/sid/observations">https://online.pleanala.ie/en-ie/sid/observations</a>. Any enquiries relating to the application process should be directed to the Strategic Infrastructure Development Section of An Bord Pleanála (Tel. 01-8588100).

A person may question the validity of any decision by the Board on a proposed road development by way of an application for judicial review under the Rules of the Superior Courts (and in particular Order 84 of the Rules of the Superior Courts contained in S.I. No. 15 of 1986 as amended) and in accordance with sections 50, 50A and 50B of the Planning and Development Act 2000 (as amended).

Practical information on the review mechanism can also be accessed under the heading: "Legal Notices - Judicial Review Notice" on An Bord Pleanála website www.pleanala.ie. This information is also available on the Citizens Information Service website www.citizensinformation.ie.

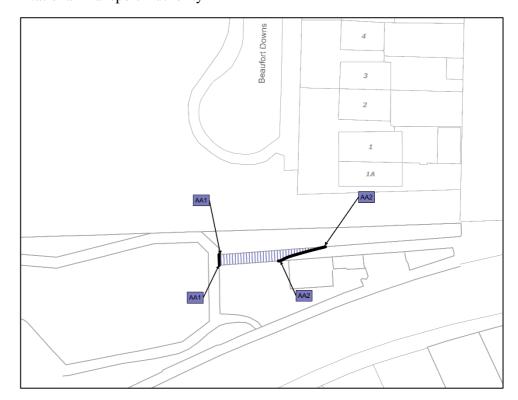
Signed:

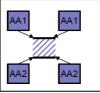
r lden Sally

**Date of erection of site notice:** 20/04/2023

Aidan Gallagher

Head of Bus Connects Dublin Infrastructure, National Transport Authority





Public rights of way to be extinguished listed in the SCHEDULE PART III (Section A)







# TEMPLEOGUE / RATHFARNHAM TO CITY CENTRE CORE BUS CORRIDOR SCHEME COMPULSORY PURCHASE ORDER 2023 SITE NOTICE

NOTICE IS HEREBY GIVEN THAT THE NATIONAL TRANSPORT AUTHORITY HAS MADE:

## TEMPLEOGUE / RATHFARNHAM TO CITY CENTRE CORE BUS CORRIDOR SCHEME COMPULSORY PURCHASE ORDER 2023

WHICH IS BEING SUBMITTED TO AN BORD PLEANÁLA FOR CONFIRMATION

IF CONFIRMED, THIS ORDER WILL AUTHORISE THE NATIONAL TRANSPORT AUTHORITY TO ACQUIRE COMPULSORILY THE FOLLOWING LAND AS DESCRIBED IN PART I OF THE SCHEDULE (SEE ACCOMPANYING EXTRACT) FOR THE PURPOSES OF CONSTRUCTION OF THE TEMPLEOGUE / RATHFARNHAM TO CITY CENTRE CORE BUS CORRIDOR SCHEME FOR THE PURPOSES OF FACILITATING PUBLIC TRANSPORT, AND TOGETHER WITH ALL ANCILLARY AND CONSEQUENTIAL WORKS ASSOCIATED THEREWITH.

A copy of the Order and of the maps referred to in it may be seen at:

National Transport Authority
Dún Scéine
Harcourt Lane
Dublin 2, D02 WT20

Opening Hours Monday to Friday 9:15 to 16:00 An Bord Pleanála, 64 Marlborough Street, Dublin 1, D01 V902

Opening Hours Monday to Friday 9:15 to 17:30

on working days between the times shown from Tuesday 25th of April to Tuesday 30th June 2023.

A copy of the Order and of the maps referred to in it are also available on the National Transport Authority website for the Templeogue / Rathfarnham to City Centre Core Bus Corridor Scheme at: www.templeoguerathfarnhamscheme.ie

Any objection to the Order should be made in writing to **An Bord Pleanála** (**Strategic Infrastructure Division**), **64 Marlborough Street**, **Dublin 1**, **D01 V902**, so as to reach the said Board before **5.30pm on the 30<sup>th</sup> day** of **June 2023**.

Additional information in relation to the Templeogue / Rathfarnham to City Centre Core Bus Corridor Scheme including a copy of the Environmental Impact Assessment Report (EIAR) and the Natura Impact Statement (NIS) are also available at the above location for inspection and/or purchase (in the case of the EIAR/NIS) and for inspection and downloading on the above mentioned website. Submissions may be made in writing to An Bord Pleanála in relation to (i) the likely effects on the environment of the proposed road development, if carried out, (ii) the implications of the proposed road development, if carried out, for proper planning and sustainable development in the area in which it is proposed to situate the proposed road development, and (iii) the likely significant effects of the proposed road development on European Sites between **Tuesday 25**th **April** and **Tuesday 30**th **June 2023**. Any submissions/observations must be accompanied by a fee of €50 (except for certain prescribed bodies) and must be received by the Board not later than 5.30 p.m. on the 30th June 2023.

Such submissions/observations must also include the following information:

- The name of the person making the submission or observation, the name of the person acting on his or her behalf, if any, and the address to which any correspondence relating the application should be sent,
- The subject matter of the submission or observation, and
- The reasons, consideration and arguments on which the submission or observation is based in full (Article 217 of the Planning and Development Regulations 2001, as amended, refers)

Submissions/observations can also be made on the An Bord Pleanála website at the following address: <a href="https://online.pleanala.ie/en-ie/sid/observation">https://online.pleanala.ie/en-ie/sid/observation</a>. Any enquiries relating to the application process should be directed to the Strategic Infrastructure Development Section of An Bord Pleanála (Tel. 01-8588100).

A person may question the validity of any decision by the Board on a proposed road development by way of an application for judicial review under the Rules of the Superior Courts (and in particular Order 84 of the Rules of the Superior Courts contained in S.I. No. 15 of 1986 as amended) and in accordance with sections 50, 50A and 50B of the Planning and Development Act 2000 (as amended).

Practical information on the review mechanism can also be accessed under the heading: "Legal Notices - Judicial Review Notice" on An Bord Pleanála website www.pleanala.ie. This information is also available on the Citizens Information Service website www.citizensinformation.ie.

Date of erection of site notice: 20/04/2023

Signed:

Aidan Gallagher

Head of Bus Connects Dublin Infrastructure,

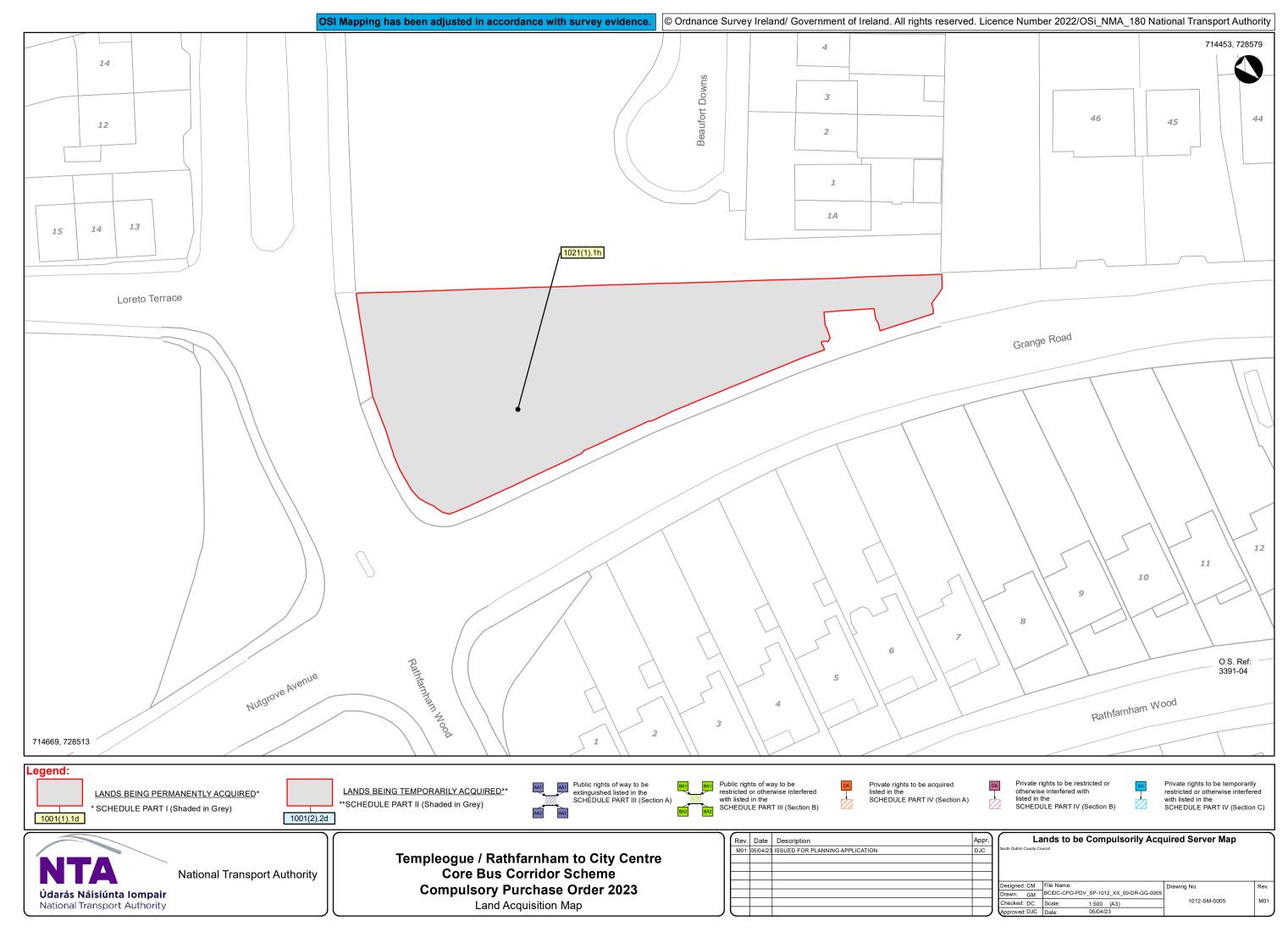
National Transport Authority

### SCHEDULE (EXTRACT)

PART I
Lands Being Permanently Acquired

Number on map deposited at	Quantity, Description and situation of land		Owners or Reputed Owners	Lessees or Reputed Lessees	Occupiers
NTA					
1021(1).1h	Area (Ha):	0.18040	South Dublin County	None	Owner(s)
	Area (m2):	1804.0	Council,		
	Description:	Zoned	County Hall,		
	County:	Dublin	Tallaght,		
	Address:	Public car park	Dublin 24,		
		adjacent to	D24A3XC		
		Rathfarnham Wood,			
		Dublin 14			

A-3









# TEMPLEOGUE / RATHFARNHAM TO CITY CENTRE CORE BUS CORRIDOR SCHEME COMPULSORY PURCHASE ORDER 2023 SITE NOTICE

NOTICE IS HEREBY GIVEN THAT THE NATIONAL TRANSPORT AUTHORITY HAS MADE:

## TEMPLEOGUE / RATHFARNHAM TO CITY CENTRE CORE BUS CORRIDOR SCHEME COMPULSORY PURCHASE ORDER 2023

WHICH IS BEING SUBMITTED TO AN BORD PLEANÁLA FOR CONFIRMATION

IF CONFIRMED, THIS ORDER WILL AUTHORISE THE NATIONAL TRANSPORT AUTHORITY TO ACQUIRE COMPULSORILY THE FOLLOWING LAND AS DESCRIBED IN PART I OF THE SCHEDULE (SEE ACCOMPANYING EXTRACT) FOR THE PURPOSES OF CONSTRUCTION OF THE TEMPLEOGUE / RATHFARNHAM TO CITY CENTRE CORE BUS CORRIDOR SCHEME FOR THE PURPOSES OF FACILITATING PUBLIC TRANSPORT, AND TOGETHER WITH ALL ANCILLARY AND CONSEQUENTIAL WORKS ASSOCIATED THEREWITH.

A copy of the Order and of the maps referred to in it may be seen at:

National Transport Authority
Dún Scéine
Harcourt Lane
Dublin 2, D02 WT20

Opening Hours Monday to Friday 9:15 to 16:00 An Bord Pleanála, 64 Marlborough Street, Dublin 1, D01 V902

Opening Hours Monday to Friday 9:15 to 17:30

on working days between the times shown from Tuesday 25th of April to Tuesday 30th June 2023.

A copy of the Order and of the maps referred to in it are also available on the National Transport Authority website for the Templeogue / Rathfarnham to City Centre Core Bus Corridor Scheme at: <a href="https://www.templeoguerathfarnhamscheme.ie">www.templeoguerathfarnhamscheme.ie</a>

Any objection to the Order should be made in writing to **An Bord Pleanála** (**Strategic Infrastructure Division**), **64 Marlborough Street**, **Dublin 1**, **D01 V902**, so as to reach the said Board before **5.30pm on the 30<sup>th</sup> day** of **June 2023**.

Additional information in relation to the Templeogue / Rathfarnham to City Centre Core Bus Corridor Scheme including a copy of the Environmental Impact Assessment Report (EIAR) and the Natura Impact Statement (NIS) are also available at the above location for inspection and/or purchase (in the case of the EIAR/NIS) and for inspection and downloading on the above mentioned website. Submissions may be made in writing to An Bord Pleanála in relation to (i) the likely effects on the environment of the proposed road development, if carried out, (ii) the implications of the proposed road development, if carried out, for proper planning and sustainable development in the area in which it is proposed to situate the proposed road development, and (iii) the likely significant effects of the proposed road development on European Sites between **Tuesday 25**th **April** and **Tuesday 30**th **June 2023**. Any submissions/observations must be accompanied by a fee of €50 (except for certain prescribed bodies) and must be received by the Board not later than 5.30 p.m. on the 30th June 2023.

Such submissions/observations must also include the following information:

- The name of the person making the submission or observation, the name of the person acting on his or her behalf, if any, and the address to which any correspondence relating the application should be sent,
- The subject matter of the submission or observation, and
- The reasons, consideration and arguments on which the submission or observation is based in full (Article 217 of the Planning and Development Regulations 2001, as amended, refers)

Submissions/observations can also be made on the An Bord Pleanála website at the following address: <a href="https://online.pleanala.ie/en-ie/sid/observation">https://online.pleanala.ie/en-ie/sid/observation</a>. Any enquiries relating to the application process should be directed to the Strategic Infrastructure Development Section of An Bord Pleanála (Tel. 01-8588100).

A person may question the validity of any decision by the Board on a proposed road development by way of an application for judicial review under the Rules of the Superior Courts (and in particular Order 84 of the Rules of the Superior Courts contained in S.I. No. 15 of 1986 as amended) and in accordance with sections 50, 50A and 50B of the Planning and Development Act 2000 (as amended).

Practical information on the review mechanism can also be accessed under the heading: "Legal Notices - Judicial Review Notice" on An Bord Pleanála website www.pleanala.ie. This information is also available on the Citizens Information Service website www.citizensinformation.ie.

Signed:

Aidan Gallagher

Head of Bus Connects Dublin Infrastructure,

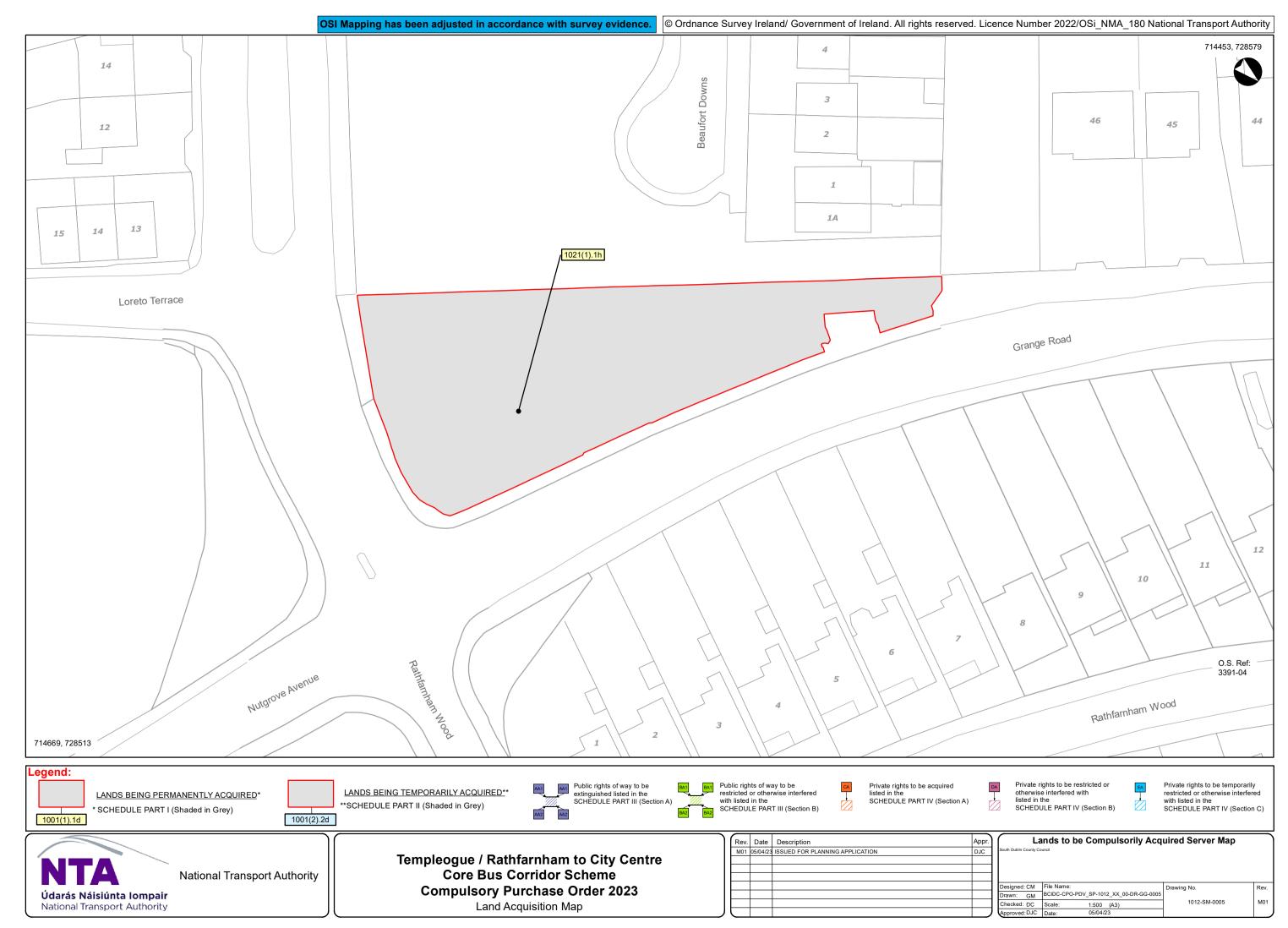
National Transport Authority

#### SCHEDULE (EXTRACT)

PART I
Lands Being Permanently Acquired

Date of erection of site notice: 20/04/2023

Number on map deposited at NTA	Quantity, Description and situation of land		Owners or Reputed Owners	Lessees or Reputed Lessees	Occupiers
1021(1).1h	Area (Ha): Area (m2): Description: County: Address:	0.18040 1804.0 Zoned Dublin Public car park adjacent to Rathfarnham Wood, Dublin 14	South Dublin County Council, County Hall, Tallaght, Dublin 24, D24A3XC	None	Owner(s)
		Duoini I I			









# TEMPLEOGUE / RATHFARNHAM TO CITY CENTRE CORE BUS CORRIDOR SCHEME COMPULSORY PURCHASE ORDER 2023 SITE NOTICE

NOTICE IS HEREBY GIVEN THAT THE NATIONAL TRANSPORT AUTHORITY HAS MADE:

# TEMPLEOGUE / RATHFARNHAM TO CITY CENTRE CORE BUS CORRIDOR SCHEME COMPULSORY PURCHASE ORDER 2023

WHICH IS BEING SUBMITTED TO AN BORD PLEANÁLA FOR CONFIRMATION

IF CONFIRMED, THIS ORDER WILL AUTHORISE THE NATIONAL TRANSPORT AUTHORITY TO ACQUIRE COMPULSORILY THE FOLLOWING LAND AND/OR RIGHTS AS DESCRIBED IN PART I, PART IV (SECTION A) AND ALSO TO TEMPORARILY RESTRICT OR OTHERWISE INTERFERE WITH THE PRIVATE RIGHTS DESCRIBED IN PART IV (SECTION C) OF THE SCHEDULE (SEE ACCOMPANYING EXTRACT) FOR THE PURPOSES OF CONSTRUCTION OF THE TEMPLEOGUE / RATHFARNHAM TO CITY CENTRE CORE BUS CORRIDOR SCHEME FOR THE PURPOSES OF FACILITATING PUBLIC TRANSPORT, AND TOGETHER WITH ALL ANCILLARY AND CONSEQUENTIAL WORKS ASSOCIATED THEREWITH.

A copy of the order and of the maps referred to in it may be seen at:

National Transport Authority Dún Scéine Harcourt Lane Dublin 2, D02 WT20

Opening Hours Monday to Friday 9:15 to 16:00 An Bord Pleanála, 64 Marlborough Street, Dublin 1, D01 V902

Opening Hours
Monday to Friday 9:15 to 17:30

on working days between the times shown from Tuesday 25th of April to Tuesday 30th June 2023.

A copy of the Order and of the maps referred to in it are also available on the National Transport Authority website for the Templeogue / Rathfarnham to City Centre Core Bus Corridor Scheme at: www.templeoguerathfarnhamscheme.ie

Any objection to the Order should be made in writing to An Bord Pleanála (Strategic Infrastructure Division), 64 Marlborough Street, Dublin 1, D01 V902, so as to reach the said Board before 5.30pm on the 30<sup>th</sup> day of June 2023.

Additional information in relation to the Templeogue / Rathfarnham to City Centre Core Bus Corridor Scheme including a copy of the Environmental Impact Assessment Report (EIAR) and the Natura Impact Statement (NIS) are also available at the above location for inspection and/or purchase (in the case of the EIAR/NIS) and for inspection and downloading on the above mentioned website. Submissions may be made in writing to An Bord Pleanála in relation to (i) the likely effects on the environment of the proposed road development, if carried out, (ii) the implications of the proposed road development, if carried out, for proper planning and sustainable development in the area in which it is proposed to situate the proposed road development, and (iii) the likely significant effects of the proposed road development on a European site between **Tuesday 25**th **April** and **Tuesday 30**th **June 2023**. Any submissions/observations must be accompanied by a fee of €50 (except for certain prescribed bodies) and must be received by the Board not later than 5.30 p.m. on the 30th June 2023.

Such submissions/observations must also include the following information:

- The name of the person making the submission or observation, the name of the person acting on his or her behalf, if any, and the address to which any correspondence relating the application should be sent,
- The subject matter of the submission or observation, and
- The reasons, consideration and arguments on which the submission or observation is based in full (Article 217 of the Planning and Development Regulations 2001, as amended, refers)

Submissions/observations can also be made on the An Bord Pleanála website at the following address: <a href="https://online.pleanala.ie/en-ie/sid/observation">https://online.pleanala.ie/en-ie/sid/observation</a>. Any enquiries relating to the application process should be directed to the Strategic Infrastructure Development Section of An Bord Pleanála (Tel. 01-8588100).

A person may question the validity of any decision by the Board on a proposed road development by way of an application for judicial review under the Rules of the Superior Courts (and in particular Order 84 of the Rules of the Superior Courts contained in S.I. No. 15 of 1986 as amended) and in accordance with sections 50, 50A and 50B of the Planning and Development Act 2000 (as amended).

Practical information on the review mechanism can also be accessed under the heading: "Legal Notices - Judicial Review Notice" on An Bord Pleanála website www.pleanala.ie. This information is also available on the Citizens Information Service website www.citizensinformation.ie.

Date of erection of site notice: 20/04/2023

Signed:

Aidan Gallagher

Head of Bus Connects Dublin Infrastructure,

National Transport Authority

#### SCHEDULE (EXTRACT) PART I

Lands Being Permanently Acquired

Number on map	Quantity	y, Description and	Owners or Reputed	Lessees or	Occupiers
deposited at	situation of land		Owners	Reputed	
NTA				Lessees	
1001(1).1f	Area (Ha):	0.13831	South Dublin County	None	Owner(s)
	Area (m2):	1383.1	Council,		
	Description:	Recreational	County Hall,		Office of Public Works,
	County:	Dublin	Tallaght,		Head Office,
	Address:	Rathfarnham Castle,	Dublin 24,		Jonathan Swift Street,
		Grange Road,	D24A3XC		Trim,
		Rathfarnham, Dublin			Co. Meath,
		14			C15 NX36
1002(1).1f	Area (Ha):	0.00384	Office of Public Works,	None	Owner(s)
	Area (m2):	38.4	Head Office,		South D. Him Co. at
	Description:	Recreational	Jonathan Swift Street,		South Dublin County
	County:	Dublin	Trim,		Council,
	Address:	Rathfarnham Castle,	Co. Meath,		County Hall,
		Grange Road,	C15 NX36		Tallaght,
		Rathfarnham, Dublin			Dublin 24,
		14			D24A3XC
1005(1) 15	A (II )	0.01142	O.C. CD 11' W 1	N	0 ()
1005(1).1f	Area (Ha):	0.01143	Office of Public Works,	None	Owner(s)
	Area (m2):	114.3	Head Office,		
	Description:	Recreational	Jonathan Swift Street,		
	County:	Dublin	Trim,		
	Address:	Rathfarnham Castle	Co. Meath,		
		Car Park Roadway,	C15 NX36		

Number on map deposited at NTA	Quantity, Description and situation of land	Owners or Reputed Owners	Lessees or Reputed Lessees	Occupiers
	Rathfarnham, Dublin			
	14	South Dublin County		
		Council,		
		County Hall,		
		Tallaght,		
		Dublin 24,		
		D24A3XC		

#### SCHEDULE (EXTRACT) PART II

**Lands Being Temporarily Acquired** 

Lands being Temporarny Acquired						
Number on map	Quantity	y, Description and	Owners or Reputed	Lessees or	Occupiers	
deposited at	situation of land		Owners	Reputed Lessees		
NTA						
1001(2).2f	Area (Ha): Area (m2): Description: County: Address:	0.07874 787.4 Recreational Dublin Rathfarnham Castle, Grange Road, Rathfarnham, Dublin 14	South Dublin County Council, County Hall, Tallaght, Dublin 24, D24A3XC	None	Owner(s)  Office of Public Works, Head Office, Jonathan Swift Street, Trim, Co. Meath, C15 NX36	
1002(2).2f	Area (Ha): Area (m2): Description: County: Address:	0.03811 381.1 Recreational Dublin Rathfarnham Castle, Grange Road, Rathfarnham, Dublin 14	Office of Public Works, Head Office, Jonathan Swift Street, Trim, Co. Meath, C15 NX36	None	Owner(s)  South Dublin County Council, County Hall, Tallaght, Dublin 24, D24A3XC	

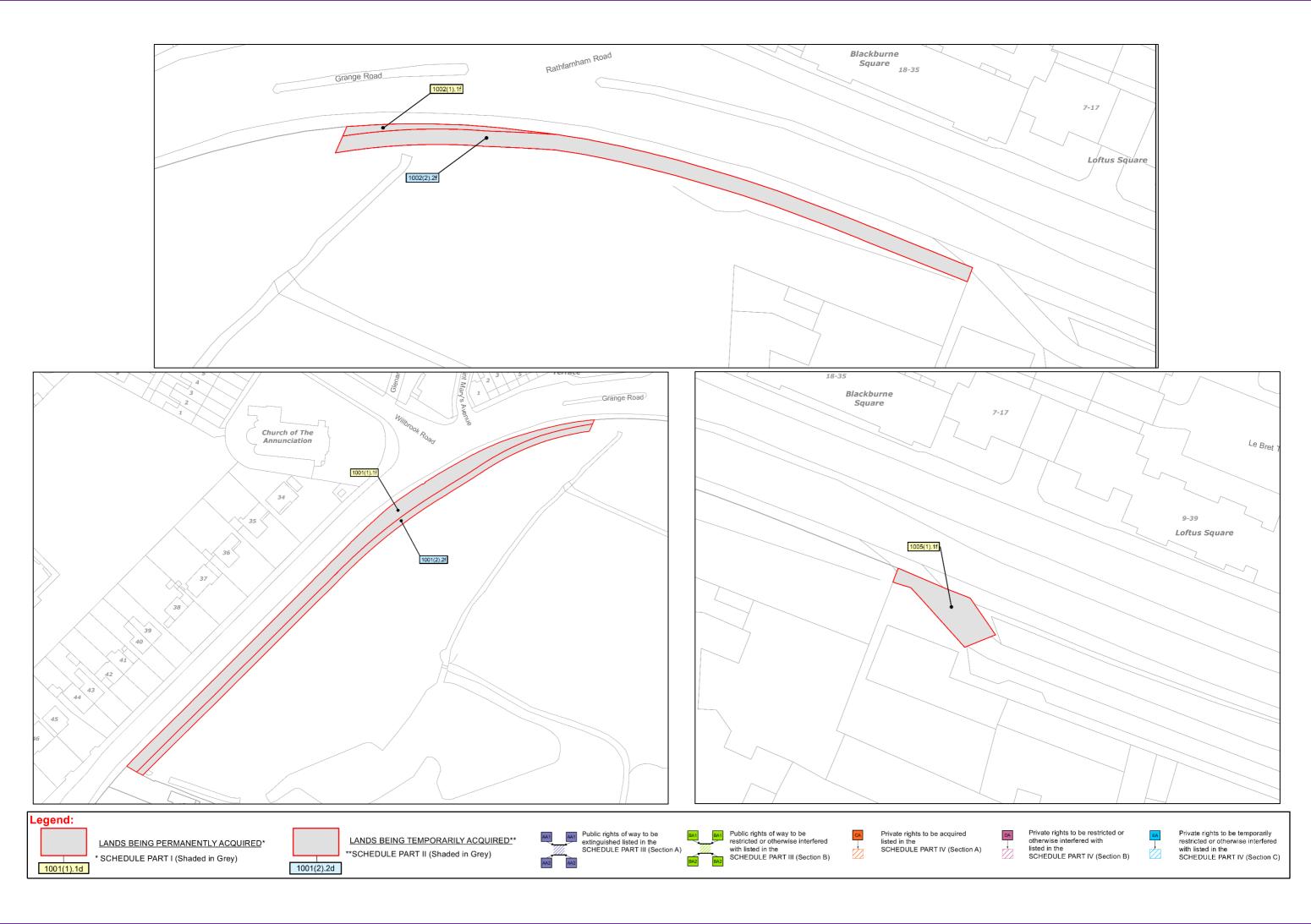
# SCHEDULE (EXTRACT) PART IV (SECTION A) Description of private rights to be acquired

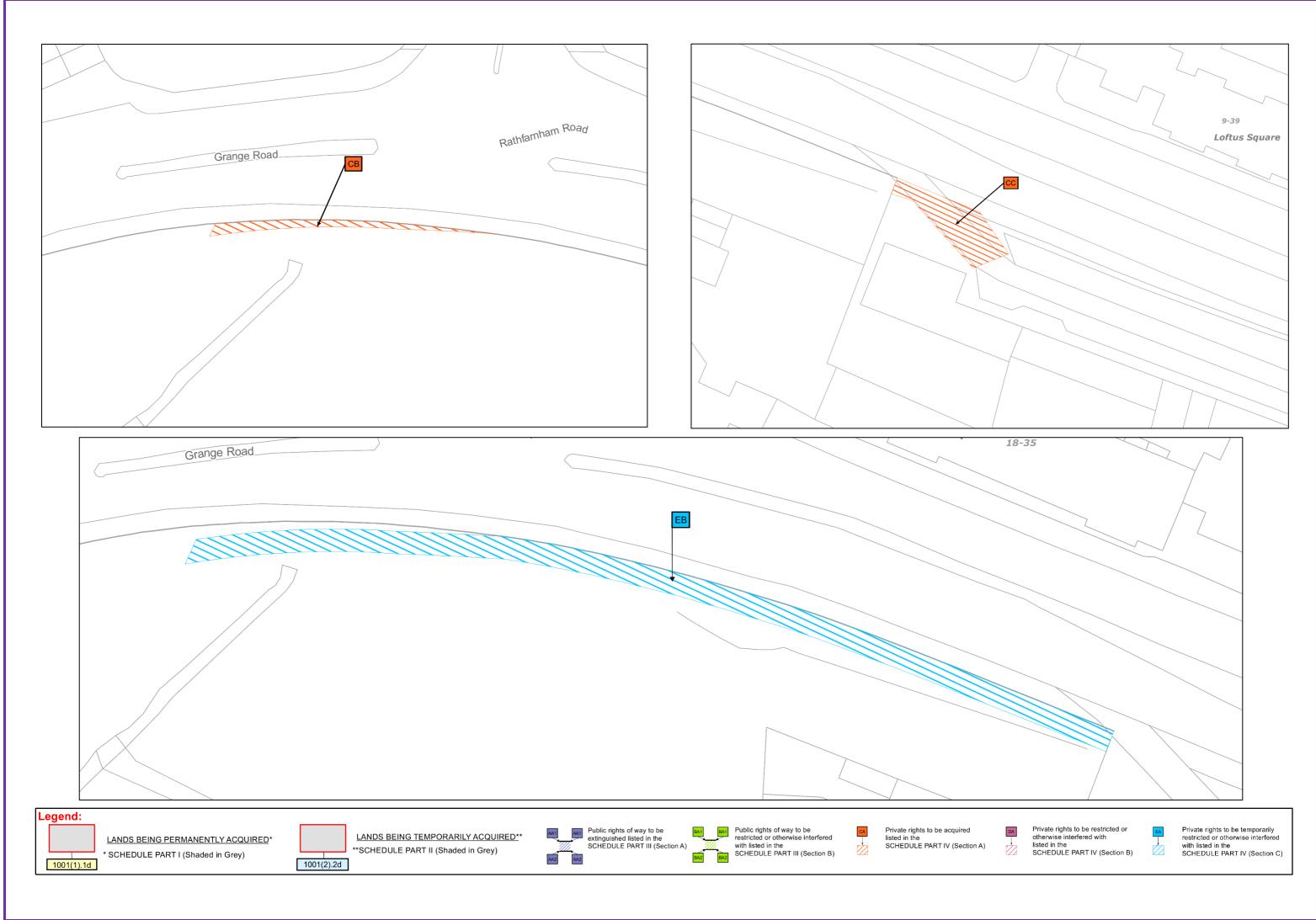
Reference Number	Description	Owners or reputed owners of the Right to be Acquired
CB	All private rights within the area shaded orange and labelled 'CB' on the deposit	South Dublin County
	map reference 1012-DM-0002 associated with plot reference 1002(1).1f as	Council,
	described in Part I of the Schedule.	County Hall,
		Tallaght,
		Dublin 24,
		D24A3XC
CC	All private rights within the area shaded orange and labelled 'CC' on the deposit	Office of Public Works,
	map reference 1012-DM-0002 associated with plot reference 1005(1).1f as	Head Office,
	described in Part I of the Schedule.	Jonathan Swift Street,
		Trim,
		Co. Meath,
		C15 NX36
		South Dublin County
		Council,
		County Hall,
		Tallaght,
		Dublin 24,
		D24A3XC

#### SCHEDULE (EXTRACT) PART IV (SECTION C)

### Description of private rights to be restricted or otherwise interfered with

Reference Number	Description	Owners or reputed owners of the Right to be Acquired
EB	All private rights within the area shaded blue and labelled 'EB' on the deposit map reference 1012-DM-0002 associated with plot reference 1002(2).2f as	South Dublin County Council,
	described in Part II of the Schedule.	County Hall, Tallaght, Dublin 24, D24A3XC











# TEMPLEOGUE / RATHFARNHAM TO CITY CENTRE CORE BUS CORRIDOR SCHEME COMPULSORY PURCHASE ORDER 2023 SITE NOTICE

NOTICE IS HEREBY GIVEN THAT THE NATIONAL TRANSPORT AUTHORITY HAS MADE:

## TEMPLEOGUE / RATHFARNHAM TO CITY CENTRE CORE BUS CORRIDOR SCHEME COMPULSORY PURCHASE ORDER 2023

WHICH IS BEING SUBMITTED TO AN BORD PLEANÁLA FOR CONFIRMATION

IF CONFIRMED, THIS ORDER WILL AUTHORISE THE NATIONAL TRANSPORT AUTHORITY TO ACQUIRE COMPULSORILY THE FOLLOWING LAND AND/OR RIGHTS AS DESCRIBED IN PART I, PART IV (SECTION A) AND ALSO TO TEMPORARILY RESTRICT OR OTHERWISE INTERFERE WITH THE PRIVATE RIGHTS DESCRIBED IN PART IV (SECTION C) OF THE SCHEDULE (SEE ACCOMPANYING EXTRACT) FOR THE PURPOSES OF CONSTRUCTION OF THE TEMPLEOGUE / RATHFARNHAM TO CITY CENTRE CORE BUS CORRIDOR SCHEME FOR THE PURPOSES OF FACILITATING PUBLIC TRANSPORT, AND TOGETHER WITH ALL ANCILLARY AND CONSEQUENTIAL WORKS ASSOCIATED THEREWITH.

A copy of the order and of the maps referred to in it may be seen at:

National Transport Authority
Dún Scéine
Harcourt Lane
Dublin 2, D02 WT20

Opening Hours Monday to Friday 9:15 to 16:00 An Bord Pleanála, 64 Marlborough Street, Dublin 1, D01 V902

Opening Hours Monday to Friday 9:15 to 17:30

on working days between the times shown from Tuesday 25th of April to Tuesday 30th June 2023.

A copy of the Order and of the maps referred to in it are also available on the National Transport Authority website for the Templeogue / Rathfarnham to City Centre Core Bus Corridor Scheme at: www.templeoguerathfarnhamscheme.ie

Any objection to the Order should be made in writing to An Bord Pleanála (Strategic Infrastructure Division), 64 Marlborough Street, Dublin 1, D01 V902, so as to reach the said Board before 5.30pm on the 30<sup>th</sup> day of June 2023.

Additional information in relation to the Templeogue / Rathfarnham to City Centre Core Bus Corridor Scheme including a copy of the Environmental Impact Assessment Report (EIAR) and the Natura Impact Statement (NIS) are also available at the above location for inspection and/or purchase (in the case of the EIAR/NIS) and for inspection and downloading on the above mentioned website. Submissions may be made in writing to An Bord Pleanála in relation to (i) the likely effects on the environment of the proposed road development, if carried out, (ii) the implications of the proposed road development, if carried out, for proper planning and sustainable development in the area in which it is proposed to situate the proposed road development, and (iii) the likely significant effects of the proposed road development on a European site between **Tuesday 25**th **April** and **Tuesday 30**th **June 2023**. Any submissions/observations must be accompanied by a fee of €50 (except for certain prescribed bodies) and must be received by the Board not later than 5.30 p.m. on the 30th June 2023.

Such submissions/observations must also include the following information:

- The name of the person making the submission or observation, the name of the person acting on his or her behalf, if any, and the address to which any correspondence relating the application should be sent,
- The subject matter of the submission or observation, and
- The reasons, consideration and arguments on which the submission or observation is based in full (Article 217 of the Planning and Development Regulations 2001, as amended, refers)

Submissions/observations can also be made on the An Bord Pleanála website at the following address: <a href="https://online.pleanala.ie/en-ie/sid/observation">https://online.pleanala.ie/en-ie/sid/observation</a>. Any enquiries relating to the application process should be directed to the Strategic Infrastructure Development Section of An Bord Pleanála (Tel. 01-8588100).

A person may question the validity of any decision by the Board on a proposed road development by way of an application for judicial review under the Rules of the Superior Courts (and in particular Order 84 of the Rules of the Superior Courts contained in S.I. No. 15 of 1986 as amended) and in accordance with sections 50, 50A and 50B of the Planning and Development Act 2000 (as amended).

Practical information on the review mechanism can also be accessed under the heading: "Legal Notices - Judicial Review Notice" on An Bord Pleanála website www.pleanala.ie. This information is also available on the Citizens Information Service website www.citizensinformation.ie.

Date of erection of site notice: 20/04/2023

Signed:

Aidan Gallagher

Head of Bus Connects Dublin Infrastructure,

National Transport Authority

#### SCHEDULE (EXTRACT) PART I

Number on map deposited at NTA		y, Description and nation of land	Owners or Reputed Owners	Lessees or Reputed Lessees	Occupiers
1001(1).1f	Area (Ha): Area (m2): Description: County: Address:	0.13831 1383.1 Recreational Dublin Rathfarnham Castle, Grange Road, Rathfarnham, Dublin	South Dublin County Council, County Hall, Tallaght, Dublin 24, D24A3XC	None	Owner(s)  Office of Public Works, Head Office, Jonathan Swift Street, Trim, Co. Meath, C15 NX36
1002(1).1f	Area (Ha): Area (m2): Description: County: Address:	0.00384 38.4 Recreational Dublin Rathfarnham Castle, Grange Road, Rathfarnham, Dublin	Office of Public Works, Head Office, Jonathan Swift Street, Trim, Co. Meath, C15 NX36	None	Owner(s)  South Dublin County Council, County Hall, Tallaght, Dublin 24, D24A3XC
1005(1).1f	Area (Ha): Area (m2): Description: County: Address:	0.01143 114.3 Recreational Dublin Rathfarnham Castle Car Park Roadway,	Office of Public Works, Head Office, Jonathan Swift Street, Trim, Co. Meath, C15 NX36	None	Owner(s)

Number on map deposited at NTA	Quantity, Description and situation of land	Owners or Reputed Owners	Lessees or Reputed Lessees	Occupiers
	Rathfarnham, Dublin			
	14	South Dublin County		
		Council,		
		County Hall,		
		Tallaght,		
		Dublin 24,		
		D24A3XC		

**Lands Being Temporarily Acquired** 

	Lands Being Temporarily Acquired					
Number on map	Quantity	y, Description and	Owners or Reputed	Lessees or	Occupiers	
deposited at	situ	ation of land	Owners	Reputed Lessees		
NTA						
1001(2).2f	Area (Ha): Area (m2): Description: County: Address:	0.07874 787.4 Recreational Dublin Rathfarnham Castle, Grange Road, Rathfarnham, Dublin 14	South Dublin County Council, County Hall, Tallaght, Dublin 24, D24A3XC	None	Owner(s)  Office of Public Works, Head Office, Jonathan Swift Street, Trim, Co. Meath, C15 NX36	
1002(2).2f	Area (Ha): Area (m2): Description: County: Address:	0.03811 381.1 Recreational Dublin Rathfarnham Castle, Grange Road, Rathfarnham, Dublin 14	Office of Public Works, Head Office, Jonathan Swift Street, Trim, Co. Meath, C15 NX36	None	Owner(s)  South Dublin County Council, County Hall, Tallaght, Dublin 24, D24A3XC	

## SCHEDULE (EXTRACT) PART IV (SECTION A) Description of private rights to be acquired

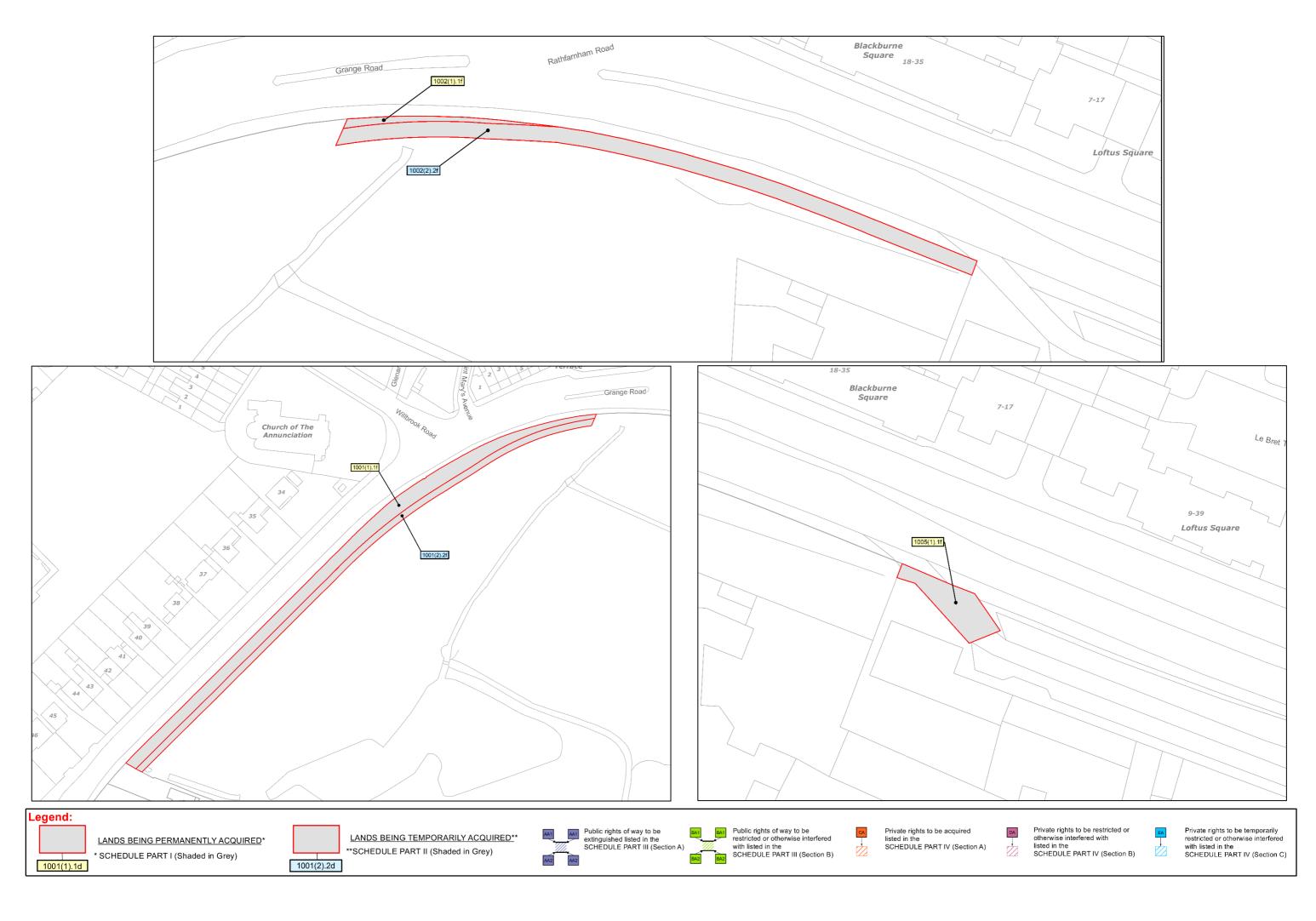
Reference Number	Description	Owners or reputed owners of the Right to be Acquired
СВ	All private rights within the area shaded orange and labelled 'CB' on the deposit	South Dublin County
	map reference 1012-DM-0002 associated with plot reference 1002(1).1f as	Council,
	described in Part I of the Schedule.	County Hall,
		Tallaght,
		Dublin 24,
		D24A3XC
CC	All private rights within the area shaded orange and labelled 'CC' on the deposit	Office of Public Works,
	map reference 1012-DM-0002 associated with plot reference 1005(1).1f as	Head Office,
	described in Part I of the Schedule.	Jonathan Swift Street,
		Trim,
		Co. Meath,
		C15 NX36
		South Dublin County
		Council,
		County Hall,
		Tallaght,
		Dublin 24,
		D24A3XC

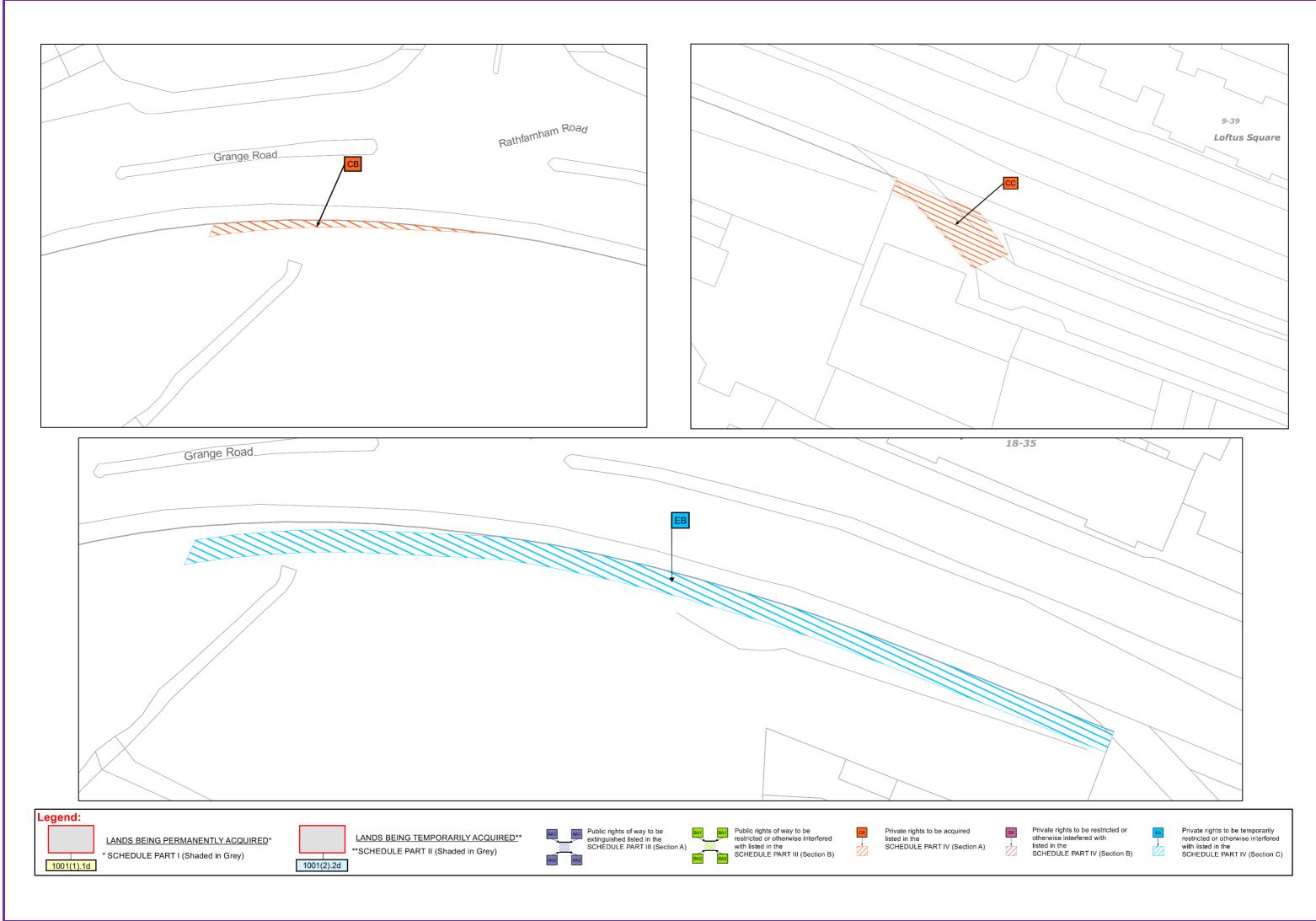
### SCHEDULE (EXTRACT) PART IV (SECTION C)

### Description of private rights to be restricted or otherwise interfered with

Reference Number	Description	Owners or reputed owners of the Right to be Acquired
ЕВ	All private rights within the area shaded blue and labelled 'EB' on the deposit map reference 1012-DM-0002 associated with plot reference 1002(2).2f as described in Part II of the Schedule.	South Dublin County Council, County Hall, Tallaght, Dublin 24,
		D24A3XC

C-4a











# TEMPLEOGUE / RATHFARNHAM TO CITY CENTRE CORE BUS CORRIDOR SCHEME COMPULSORY PURCHASE ORDER 2023 SITE NOTICE

NOTICE IS HEREBY GIVEN THAT THE NATIONAL TRANSPORT AUTHORITY HAS MADE:

## TEMPLEOGUE / RATHFARNHAM TO CITY CENTRE CORE BUS CORRIDOR SCHEME COMPULSORY PURCHASE ORDER 2023

WHICH IS BEING SUBMITTED TO AN BORD PLEANÁLA FOR CONFIRMATION

IF CONFIRMED, THIS ORDER WILL AUTHORISE THE NATIONAL TRANSPORT AUTHORITY TO ACQUIRE COMPULSORILY THE FOLLOWING LAND AND/OR RIGHTS AS DESCRIBED IN PART I, PART IV (SECTION A) AND ALSO TO TEMPORARILY RESTRICT OR OTHERWISE INTERFERE WITH THE PRIVATE RIGHTS DESCRIBED IN PART IV (SECTION C) OF THE SCHEDULE (SEE ACCOMPANYING EXTRACT) FOR THE PURPOSES OF CONSTRUCTION OF THE TEMPLEOGUE / RATHFARNHAM TO CITY CENTRE CORE BUS CORRIDOR SCHEME FOR THE PURPOSES OF FACILITATING PUBLIC TRANSPORT, AND TOGETHER WITH ALL ANCILLARY AND CONSEQUENTIAL WORKS ASSOCIATED THEREWITH.

A copy of the order and of the maps referred to in it may be seen at:

National Transport Authority
Dún Scéine
Harcourt Lane
Dublin 2, D02 WT20

Opening Hours Monday to Friday 9:15 to 16:00 An Bord Pleanála, 64 Marlborough Street, Dublin 1, D01 V902

Opening Hours Monday to Friday 9:15 to 17:30

on working days between the times shown from Tuesday 25th of April to Tuesday 30th June 2023.

A copy of the Order and of the maps referred to in it are also available on the National Transport Authority website for the Templeogue / Rathfarnham to City Centre Core Bus Corridor Scheme at: <a href="https://www.templeoguerathfarnhamscheme.ie">www.templeoguerathfarnhamscheme.ie</a>

Any objection to the Order should be made in writing to An Bord Pleanála (Strategic Infrastructure Division), 64 Marlborough Street, Dublin 1, D01 V902, so as to reach the said Board before 5.30pm on the 30<sup>th</sup> day of June 2023.

Additional information in relation to the Templeogue / Rathfarnham to City Centre Core Bus Corridor Scheme including a copy of the Environmental Impact Assessment Report (EIAR) and the Natura Impact Statement (NIS) are also available at the above location for inspection and/or purchase (in the case of the EIAR/NIS) and for inspection and downloading on the above mentioned website. Submissions may be made in writing to An Bord Pleanála in relation to (i) the likely effects on the environment of the proposed road development, if carried out, (ii) the implications of the proposed road development, if carried out, for proper planning and sustainable development in the area in which it is proposed to situate the proposed road development, and (iii) the likely significant effects of the proposed road development on a European site between **Tuesday 25**th **April** and **Tuesday 30**th **June 2023**. Any submissions/observations must be accompanied by a fee of €50 (except for certain prescribed bodies) and must be received by the Board not later than 5.30 p.m. on the 30th June 2023.

Such submissions/observations must also include the following information:

- The name of the person making the submission or observation, the name of the person acting on his or her behalf, if any, and the address to which any correspondence relating the application should be sent,
- The subject matter of the submission or observation, and
- The reasons, consideration and arguments on which the submission or observation is based in full (Article 217 of the Planning and Development Regulations 2001, as amended, refers)

Submissions/observations can also be made on the An Bord Pleanála website at the following address: <a href="https://online.pleanala.ie/en-ie/sid/observation">https://online.pleanala.ie/en-ie/sid/observation</a>. Any enquiries relating to the application process should be directed to the Strategic Infrastructure Development Section of An Bord Pleanála (Tel. 01-8588100).

A person may question the validity of any decision by the Board on a proposed road development by way of an application for judicial review under the Rules of the Superior Courts (and in particular Order 84 of the Rules of the Superior Courts contained in S.I. No. 15 of 1986 as amended) and in accordance with sections 50, 50A and 50B of the Planning and Development Act 2000 (as amended).

Practical information on the review mechanism can also be accessed under the heading: "Legal Notices - Judicial Review Notice" on An Bord Pleanála website www.pleanala.ie. This information is also available on the Citizens Information Service website www.citizensinformation.ie.

Date of erection of site notice: 20/04/2023

Signed:

Aidan Gallagher

Head of Bus Connects Dublin Infrastructure,

National Transport Authority

#### SCHEDULE (EXTRACT) PART I

Number on map	Quantity	y, Description and	Owners or Reputed	Lessees or	Occupiers
deposited at	situ	ation of land	Owners	Reputed	
NTA		T		Lessees	
1001(1).1f	Area (Ha):	0.13831	South Dublin County	None	Owner(s)
	Area (m2):	1383.1	Council,		
	Description:	Recreational	County Hall,		Office of Public Works,
	County:	Dublin	Tallaght,		Head Office,
	Address:	Rathfarnham Castle,	Dublin 24,		Jonathan Swift Street,
		Grange Road,	D24A3XC		Trim,
		Rathfarnham, Dublin			Co. Meath,
		14			C15 NX36
1000(1) 10		0.00001	0.00		
1002(1).1f	Area (Ha):	0.00384	Office of Public Works,	None	Owner(s)
	Area (m2):	38.4	Head Office,		Courth Dublin Country
	Description:	Recreational	Jonathan Swift Street,		South Dublin County
	County:	Dublin	Trim,		Council,
	Address:	Rathfarnham Castle,	Co. Meath,		County Hall,
		Grange Road,	C15 NX36		Tallaght,
		Rathfarnham, Dublin			Dublin 24,
		14			D24A3XC
1005(1) 15	Ama (IIa).	0.01143	Office of Public Works,	Nana	O
1005(1).1f	Area (Ha):		·	None	Owner(s)
	Area (m2):	114.3	Head Office,		
	Description:	Recreational	Jonathan Swift Street,		
	County:	Dublin	Trim,		
	Address:	Rathfarnham Castle	Co. Meath,		
		Car Park Roadway,	C15 NX36		

Number on map deposited at NTA	Quantity, Description and situation of land		Owners or Reputed Owners	Lessees or Reputed Lessees	Occupiers
	R	Rathfarnham, Dublin			
	1	4	South Dublin County		
			Council,		
			County Hall,		
			Tallaght,		
			Dublin 24,		
			D24A3XC		

**Lands Being Temporarily Acquired** 

Lands being Temporarny Acquired					
Number on map	Quantity	y, Description and	Owners or Reputed	Lessees or	Occupiers
deposited at	situ	ation of land	Owners	Reputed Lessees	
NTA					
1001(2).2f	Area (Ha): Area (m2): Description: County: Address:	0.07874 787.4 Recreational Dublin Rathfarnham Castle, Grange Road, Rathfarnham, Dublin 14	South Dublin County Council, County Hall, Tallaght, Dublin 24, D24A3XC	None	Owner(s)  Office of Public Works, Head Office, Jonathan Swift Street, Trim, Co. Meath, C15 NX36
1002(2).2f	Area (Ha): Area (m2): Description: County: Address:	0.03811 381.1 Recreational Dublin Rathfarnham Castle, Grange Road, Rathfarnham, Dublin 14	Office of Public Works, Head Office, Jonathan Swift Street, Trim, Co. Meath, C15 NX36	None	Owner(s)  South Dublin County Council, County Hall, Tallaght, Dublin 24, D24A3XC


## SCHEDULE (EXTRACT) PART IV (SECTION A) Description of private rights to be acquired

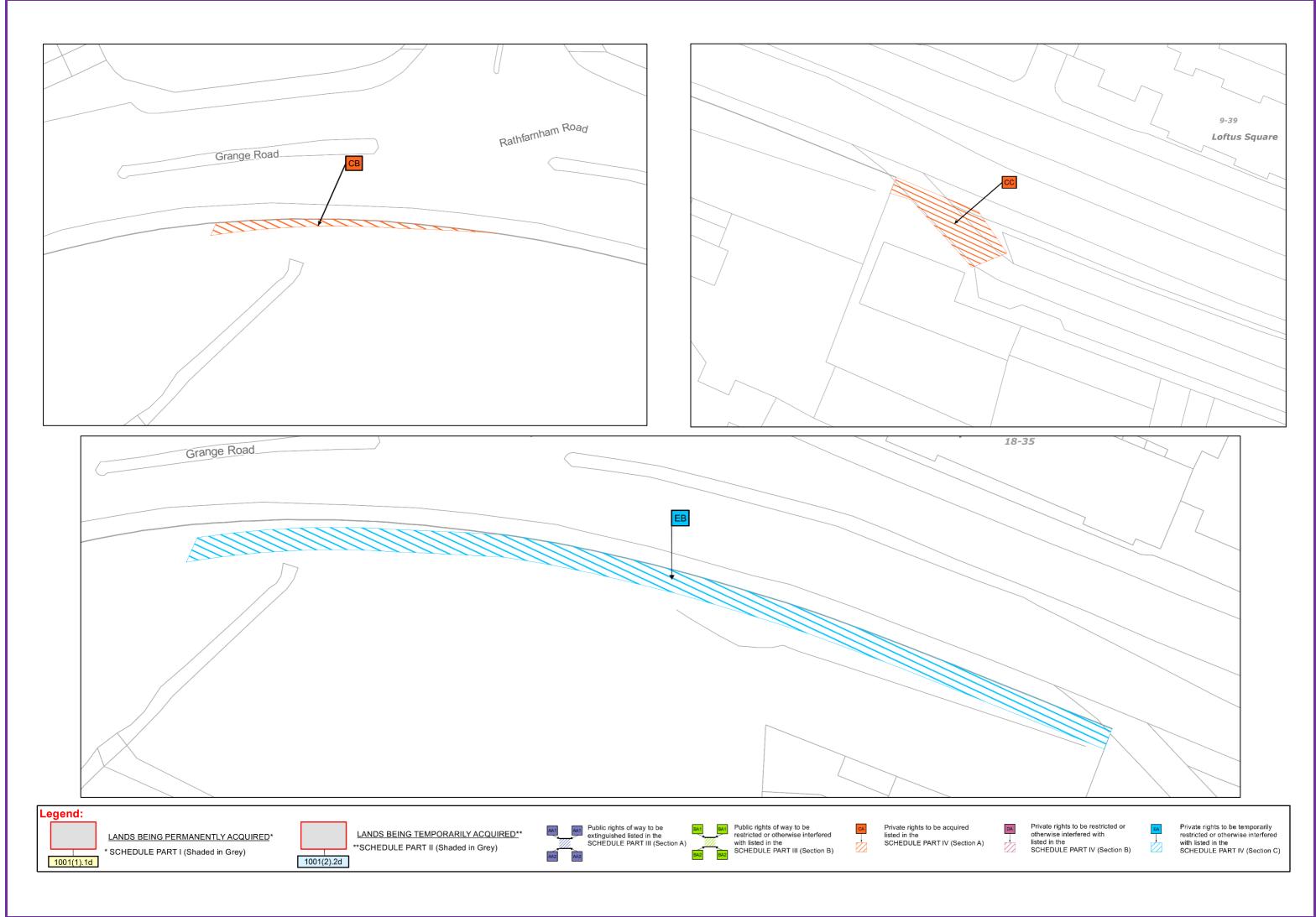
Reference Number	Description	Owners or reputed owners of the Right to be Acquired
СВ	All private rights within the area shaded orange and labelled 'CB' on the deposit	South Dublin County
	map reference 1012-DM-0002 associated with plot reference 1002(1).1f as	Council,
	described in Part I of the Schedule.	County Hall,
		Tallaght,
		Dublin 24,
		D24A3XC
CC	All private rights within the area shaded orange and labelled 'CC' on the deposit	Office of Public Works,
	map reference 1012-DM-0002 associated with plot reference 1005(1).1f as	Head Office,
	described in Part I of the Schedule.	Jonathan Swift Street,
		Trim,
		Co. Meath,
		C15 NX36
		South Dublin County
		Council,
		County Hall,
		Tallaght,
		Dublin 24,
		D24A3XC

### SCHEDULE (EXTRACT) PART IV (SECTION C)

### Description of private rights to be restricted or otherwise interfered with

Reference Number	Description	Owners or reputed owners of the Right to be Acquired
ЕВ	All private rights within the area shaded blue and labelled 'EB' on the deposit map reference 1012-DM-0002 associated with plot reference 1002(2).2f as described in Part II of the Schedule.	South Dublin County Council, County Hall, Tallaght, Dublin 24, D24A3XC











# TEMPLEOGUE / RATHFARNHAM TO CITY CENTRE CORE BUS CORRIDOR SCHEME COMPULSORY PURCHASE ORDER 2023 SITE NOTICE

NOTICE IS HEREBY GIVEN THAT THE NATIONAL TRANSPORT AUTHORITY HAS MADE:

### TEMPLEOGUE / RATHFARNHAM TO CITY CENTRE CORE BUS CORRIDOR SCHEME COMPULSORY PURCHASE ORDER 2023

WHICH IS BEING SUBMITTED TO AN BORD PLEANÁLA FOR CONFIRMATION

IF CONFIRMED, THIS ORDER WILL AUTHORISE THE NATIONAL TRANSPORT AUTHORITY TO ACQUIRE COMPULSORILY THE FOLLOWING LAND AS DESCRIBED IN PART II OF THE SCHEDULE AND ALSO TO TEMPORARILY RESTRICT OR OTHERWISE INTERFERE WITH THE PRIVATE RIGHTS DESCRIBED IN PART IV (SECTION C) OF THE SCHEDULE (SEE ACCOMPANYING EXTRACT) FOR THE PURPOSES OF CONSTRUCTION OF THE TEMPLEOGUE / RATHFARNHAM TO CITY CENTRE CORE BUS CORRIDOR SCHEME FOR THE PURPOSES OF FACILITATING PUBLIC TRANSPORT, AND TOGETHER WITH ALL ANCILLARY AND CONSEQUENTIAL WORKS ASSOCIATED THEREWITH.

A copy of the Order and of the maps referred to in it may be seen at:

National Transport Authority
Dún Scéine
Harcourt Lane
Dublin 2, D02 WT20

Opening Hours Monday to Friday 9:15 to 16:00 An Bord Pleanála, 64 Marlborough Street, Dublin 1, D01 V902

Opening Hours Monday to Friday 9:15 to 17:30

on working days between the times shown from Tuesday 25th of April to Tuesday 30th June 2023.

A copy of the Order and of the maps referred to in it are also available on the National Transport Authority website for the Templeogue / Rathfarnham to City Centre Core Bus Corridor Scheme at: <a href="https://www.templeoguerathfarnhamscheme.ie">www.templeoguerathfarnhamscheme.ie</a>

Any objection to the Order should be made in writing to An Bord Pleanála (Strategic Infrastructure Division), 64 Marlborough Street, Dublin 1, D01 V902, so as to reach the said Board before 5.30pm on the 30<sup>th</sup> day of June 2023.

Additional information in relation to the Templeogue / Rathfarnham to City Centre Core Bus Corridor Scheme including a copy of the Environmental Impact Assessment Report (EIAR) and the Natura Impact Statement (NIS) are also available at the above location for inspection and/or purchase (in the case of the EIAR/NIS) and for inspection and downloading on the above mentioned website. Submissions may be made in writing to An Bord Pleanála in relation to (i) the likely effects on the environment of the proposed road development, if carried out, (ii) the implications of the proposed road development, if carried out, for proper planning and sustainable development in the area in which it is proposed to situate the proposed road development, and (iii) the likely significant effects of the proposed road development on European Sites between **Tuesday 25**th **April** and **Tuesday 30**th **June 2023**. Any submissions/observations must be accompanied by a fee of €50 (except for certain prescribed bodies) and must be received by the Board not later than 5.30 p.m. on the 30th June 2023.

Such submissions/observations must also include the following information:

- The name of the person making the submission or observation, the name of the person acting on his or her behalf, if any, and the address to which any correspondence relating the application should be sent,
- The subject matter of the submission or observation, and
- The reasons, consideration and arguments on which the submission or observation is based in full (Article 217 of the Planning and Development Regulations 2001, as amended, refers)

Submissions/observations can also be made on the An Bord Pleanála website at the following address: <a href="https://online.pleanala.ie/en-ie/sid/observation">https://online.pleanala.ie/en-ie/sid/observation</a>. Any enquiries relating to the application process should be directed to the Strategic Infrastructure Development Section of An Bord Pleanála (Tel. 01-8588100).

A person may question the validity of any decision by the Board on a proposed road development by way of an application for judicial review under the Rules of the Superior Courts (and in particular Order 84 of the Rules of the Superior Courts contained in S.I. No. 15 of 1986 as amended) and in accordance with sections 50, 50A and 50B of the Planning and Development Act 2000 (as amended).

Practical information on the review mechanism can also be accessed under the heading: "Legal Notices - Judicial Review Notice" on An Bord Pleanála website www.pleanala.ie. This information is also available on the Citizens Information Service website www.citizensinformation.ie.

Date of erection of site notice: 20/04/2023

Signed:

Aidan Gallagher

Head of Bus Connects Dublin Infrastructure,

National Transport Authority

### SCHEDULE (EXTRACT) PART II

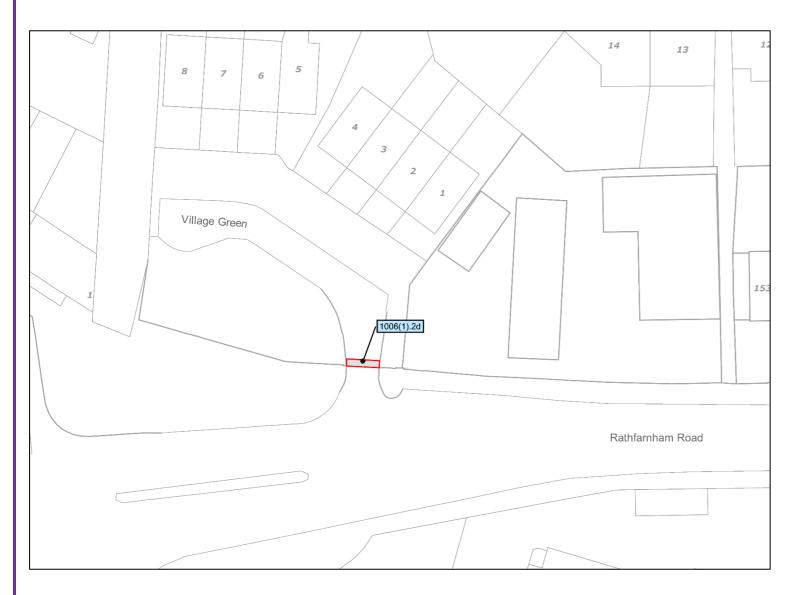
**Lands Being Temporarily Acquired** 

Number on	Quantity, Des	scription and situation	Owners or Reputed Owners	Lessees or	Occupiers
map deposited		of land		Reputed	
at NTA				Lessees	
1006(1).2d	Area (Ha):	0.00047	Shannon Homes Dublin	None	VARIOUS – SEE
	Area (m2):	4.7	Unlimited Company,		WEBSITE FOR
	Description:	House Garden	Unit 1,		DETAILS
	County:	Dublin	Block 1,		
	Address:	Entrance to Village	Millbank Business Park,		
		Green, Rathfarnham,	Co. Dublin,		
		Dublin 14	K78PA44		
			South Dublin County Council,		
			County Hall,		
			Tallaght,		
			Dublin 24,		
			D24A3XC		

### SCHEDULE (EXTRACT) PART IV (SECTION C)

Description of private rights to be temporarily restricted or otherwise interfered with

Reference Number	Description	Owners or reputed owners of the Right to be Acquired
EC	All private rights within the area shaded blue and labelled 'EC' on	Mr. Brian Walsh,
	the deposit map reference 1012-DM-0003 associated with plot	6 Village Green,
	reference 1006(1).2d as described in Part II of the Schedule.	Rathfarnham, Dublin 16
		Dubini 10
		Mr. Frankie Deegan,
		7 Village Green,
		Rathfarnham,
		Dublin 16







LANDS BEING PERMANENTLY ACQUIRED\* \* SCHEDULE PART I (Shaded in Grey)



LANDS BEING TEMPORARILY ACQUIRED\*\* \*\*SCHEDULE PART II (Shaded in Grey)



Public rights of way to be extinguished listed in the SCHEDULE PART III (Section A)



Public rights of way to be restricted or otherwise interfered with listed in the SCHEDULE PART III (Section B)



Private rights to be acquired listed in the SCHEDULE PART IV (Section A)



Private rights to be restricted or otherwise interfered with listed in the SCHEDULE PART IV (Section B)



Private rights to be temporarily restricted or otherwise interfered with listed in the SCHEDULE PART IV (Section C)







# TEMPLEOGUE / RATHFARNHAM TO CITY CENTRE CORE BUS CORRIDOR SCHEME COMPULSORY PURCHASE ORDER 2023 SITE NOTICE

NOTICE IS HEREBY GIVEN THAT THE NATIONAL TRANSPORT AUTHORITY HAS MADE:

### TEMPLEOGUE / RATHFARNHAM TO CITY CENTRE CORE BUS CORRIDOR SCHEME COMPULSORY PURCHASE ORDER 2023

WHICH IS BEING SUBMITTED TO AN BORD PLEANÁLA FOR CONFIRMATION

IF CONFIRMED, THIS ORDER WILL AUTHORISE THE NATIONAL TRANSPORT AUTHORITY TO ACQUIRE COMPULSORILY THE FOLLOWING LAND AS DESCRIBED IN PART II OF THE SCHEDULE (SEE ACCOMPANYING EXTRACT) FOR THE PURPOSES OF CONSTRUCTION OF THE TEMPLEOGUE / RATHFARNHAM TO CITY CENTRE CORE BUS CORRIDOR SCHEME FOR THE PURPOSES OF FACILITATING PUBLIC TRANSPORT, AND TOGETHER WITH ALL ANCILLARY AND CONSEQUENTIAL WORKS ASSOCIATED THEREWITH.

A copy of the Order and of the maps referred to in it may be seen at:

National Transport Authority
Dún Scéine
Harcourt Lane
Dublin 2, D02 WT20

Opening Hours Monday to Friday 9:15 to 16:00 An Bord Pleanála, 64 Marlborough Street, Dublin 1, D01 V902

Opening Hours Monday to Friday 9:15 to 17:30

on working days between the times shown from Tuesday 25th of April to Tuesday 30th June 2023.

A copy of the Order and of the maps referred to in it are also available on the National Transport Authority website for the Templeogue / Rathfarnham to City Centre Core Bus Corridor Scheme at: www.templeoguerathfarnhamscheme.ie

Any objection to the Order should be made in writing to **An Bord Pleanála (Strategic Infrastructure Division)**, **64 Marlborough Street, Dublin 1, D01 V902**, so as to reach the said Board before **5.30pm on the 30<sup>th</sup> day** of **June 2023**.

Additional information in relation to the Templeogue / Rathfarnham to City Centre Core Bus Corridor Scheme including a copy of the Environmental Impact Assessment Report (EIAR) and the Natura Impact Statement (NIS) are also available at the above location for inspection and/or purchase (in the case of the EIAR/NIS) and for inspection and downloading on the above mentioned website. Submissions may be made in writing to An Bord Pleanála in relation to (i) the likely effects on the environment of the proposed road development, if carried out, (ii) the implications of the proposed road development, if carried out, for proper planning and sustainable development in the area in which it is proposed to situate the proposed road development, and (iii) the likely significant effects of the proposed road development on European Sites between **Tuesday 25**th **April** and **Tuesday 30**th **June 2023**. Any submissions/observations must be accompanied by a fee of €50 (except for certain prescribed bodies) and must be received by the Board not later than 5.30 p.m. on the 30th June 2023.

Such submissions/observations must also include the following information:

- The name of the person making the submission or observation, the name of the person acting on his or her behalf, if any, and the address to which any correspondence relating the application should be sent,
- The subject matter of the submission or observation, and
- The reasons, consideration and arguments on which the submission or observation is based in full (Article 217 of the Planning and Development Regulations 2001, as amended, refers)

Submissions/observations can also be made on the An Bord Pleanála website at the following address: <a href="https://online.pleanala.ie/en-ie/sid/observation">https://online.pleanala.ie/en-ie/sid/observation</a>. Any enquiries relating to the application process should be directed to the Strategic Infrastructure Development Section of An Bord Pleanála (Tel. 01-8588100).

A person may question the validity of any decision by the Board on a proposed road development by way of an application for judicial review under the Rules of the Superior Courts (and in particular Order 84 of the Rules of the Superior Courts contained in S.I. No. 15 of 1986 as amended) and in accordance with sections 50, 50A and 50B of the Planning and Development Act 2000 (as amended).

Practical information on the review mechanism can also be accessed under the heading: "Legal Notices - Judicial Review Notice" on An Bord Pleanála website www.pleanala.ie. This information is also available on the Citizens Information Service website <a href="https://www.citizensinformation.ie">www.citizensinformation.ie</a>.

Date of erection of site notice: 20/04/2023

Signed:

Aidan Gallagher

Head of Bus Connects Dublin Infrastructure,

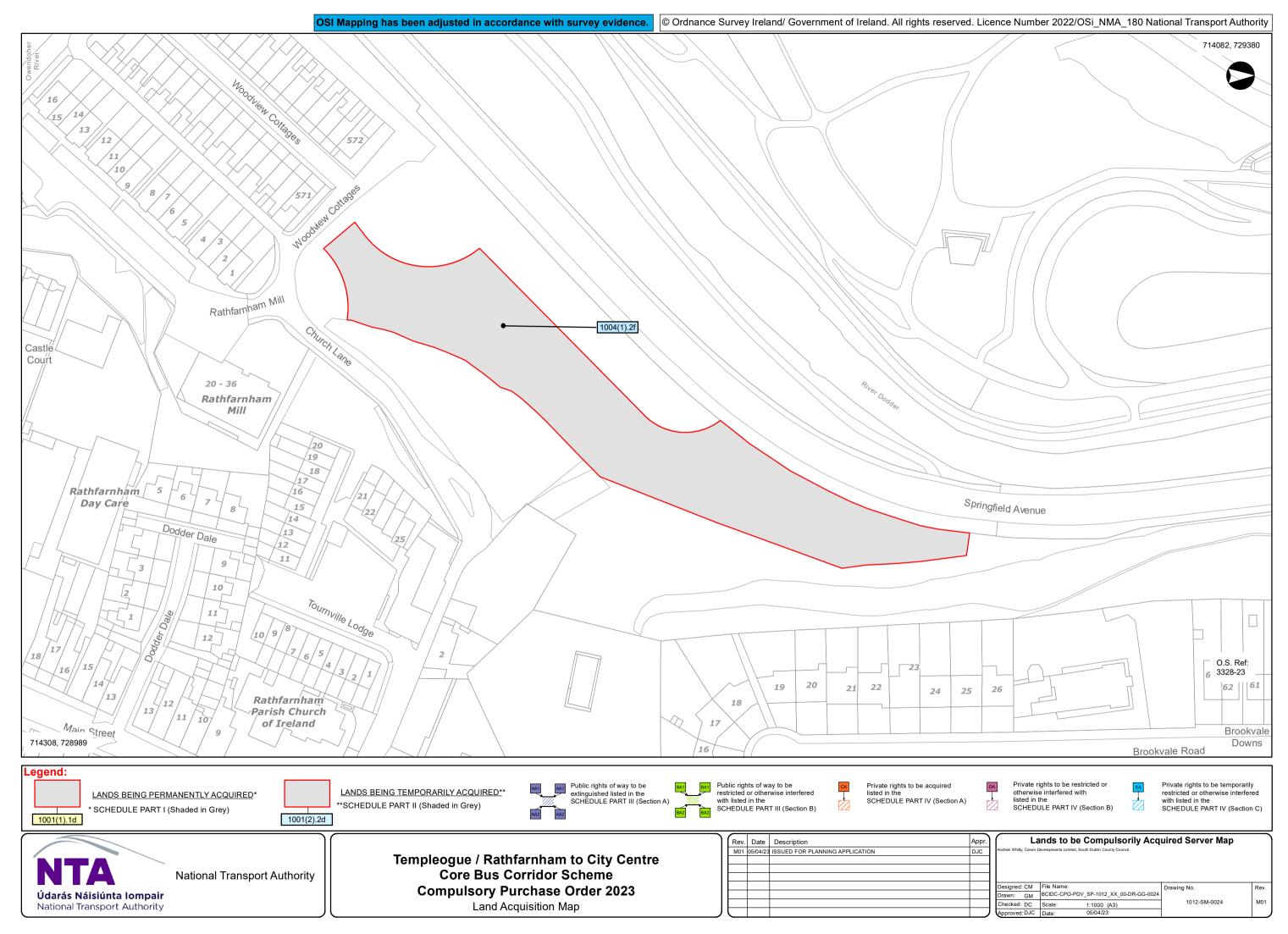
National Transport Authority

### SCHEDULE (EXTRACT) PART II

**Lands Being Temporarily Acquired** 

Number on map	Quantity	y, Description and	Owners or Reputed	Lessees or Reputed	Occupiers
deposited at	situ	ation of land	Owners	Lessees	
NTA					
1004(1).2f	Area (Ha):	0.49915	Andrew Whitty,	None	Owner(s)
	Area (m2):	4991.5	Knockmark,		
	Description:	Recreational	Drumree,		
	County:	Dublin	Co. Meath,		
	Address:	Bushy Park Car Park	A85 WD00		
		& Green Area,			
		Dodder View Road,	Cavan Developments		
		Rathfarnham, Dublin	Limited,		
		14	Breffni House,		
			Hartwell Road,		
			Kill Village,		
			Kill,		
			Co. Kildare		
			South Dublin County		
			Council,		
			County Hall,		
			Tallaght,		
			Dublin 24,		
			D24A3XC		

F-6









# TEMPLEOGUE / RATHFARNHAM TO CITY CENTRE CORE BUS CORRIDOR SCHEME COMPULSORY PURCHASE ORDER 2023 SITE NOTICE

NOTICE IS HEREBY GIVEN THAT THE NATIONAL TRANSPORT AUTHORITY HAS MADE:

### TEMPLEOGUE / RATHFARNHAM TO CITY CENTRE CORE BUS CORRIDOR SCHEME COMPULSORY PURCHASE ORDER 2023

WHICH IS BEING SUBMITTED TO AN BORD PLEANÁLA FOR CONFIRMATION

IF CONFIRMED, THIS ORDER WILL AUTHORISE THE NATIONAL TRANSPORT AUTHORITY TO ACQUIRE COMPULSORILY THE FOLLOWING LAND AS DESCRIBED IN PART I OF THE SCHEDULE (SEE ACCOMPANYING EXTRACT) FOR THE PURPOSES OF CONSTRUCTION OF THE TEMPLEOGUE / RATHFARNHAM TO CITY CENTRE CORE BUS CORRIDOR SCHEME FOR THE PURPOSES OF FACILITATING PUBLIC TRANSPORT, AND TOGETHER WITH ALL ANCILLARY AND CONSEQUENTIAL WORKS ASSOCIATED THEREWITH.

A copy of the Order and of the maps referred to in it may be seen at:

National Transport Authority
Dún Scéine
Harcourt Lane
Dublin 2, D02 WT20

Opening Hours Monday to Friday 9:15 to 16:00 An Bord Pleanála, 64 Marlborough Street, Dublin 1, D01 V902

Opening Hours Monday to Friday 9:15 to 17:30

on working days between the times shown from Tuesday 25th of April to Tuesday 30th June 2023.

A copy of the Order and of the maps referred to in it are also available on the National Transport Authority website for the Templeogue / Rathfarnham to City Centre Core Bus Corridor Scheme at: www.templeoguerathfarnhamscheme.ie

Any objection to the Order should be made in writing to **An Bord Pleanála** (Strategic Infrastructure Division), 64 Marlborough Street, Dublin 1, D01 V902, so as to reach the said Board before 5.30pm on the 30<sup>th</sup> day of June 2023.

Additional information in relation to the Templeogue / Rathfarnham to City Centre Core Bus Corridor Scheme including a copy of the Environmental Impact Assessment Report (EIAR) and the Natura Impact Statement (NIS) are also available at the above location for inspection and/or purchase (in the case of the EIAR/NIS) and for inspection and downloading on the above mentioned website. Submissions may be made in writing to An Bord Pleanála in relation to (i) the likely effects on the environment of the proposed road development, if carried out, (ii) the implications of the proposed road development, if carried out, for proper planning and sustainable development in the area in which it is proposed to situate the proposed road development, and (iii) the likely significant effects of the proposed road development on European Sites between **Tuesday 25**th **April** and **Tuesday 30**th **June 2023**. Any submissions/observations must be accompanied by a fee of €50 (except for certain prescribed bodies) and must be received by the Board not later than 5.30 p.m. on the 30th June 2023.

Such submissions/observations must also include the following information:

- The name of the person making the submission or observation, the name of the person acting on his or her behalf, if any, and the address to which any correspondence relating the application should be sent,
- The subject matter of the submission or observation, and
- The reasons, consideration and arguments on which the submission or observation is based in full (Article 217 of the Planning and Development Regulations 2001, as amended, refers)

Submissions/observations can also be made on the An Bord Pleanála website at the following address: <a href="https://online.pleanala.ie/en-ie/sid/observation">https://online.pleanala.ie/en-ie/sid/observation</a>. Any enquiries relating to the application process should be directed to the Strategic Infrastructure Development Section of An Bord Pleanála (Tel. 01-8588100).

A person may question the validity of any decision by the Board on a proposed road development by way of an application for judicial review under the Rules of the Superior Courts (and in particular Order 84 of the Rules of the Superior Courts contained in S.I. No. 15 of 1986 as amended) and in accordance with sections 50, 50A and 50B of the Planning and Development Act 2000 (as amended).

Practical information on the review mechanism can also be accessed under the heading: "Legal Notices - Judicial Review Notice" on An Bord Pleanála website www.pleanala.ie. This information is also available on the Citizens Information Service website <a href="https://www.citizensinformation.ie">www.citizensinformation.ie</a>.

Date of erection of site notice: 20/04/2023

Signed:

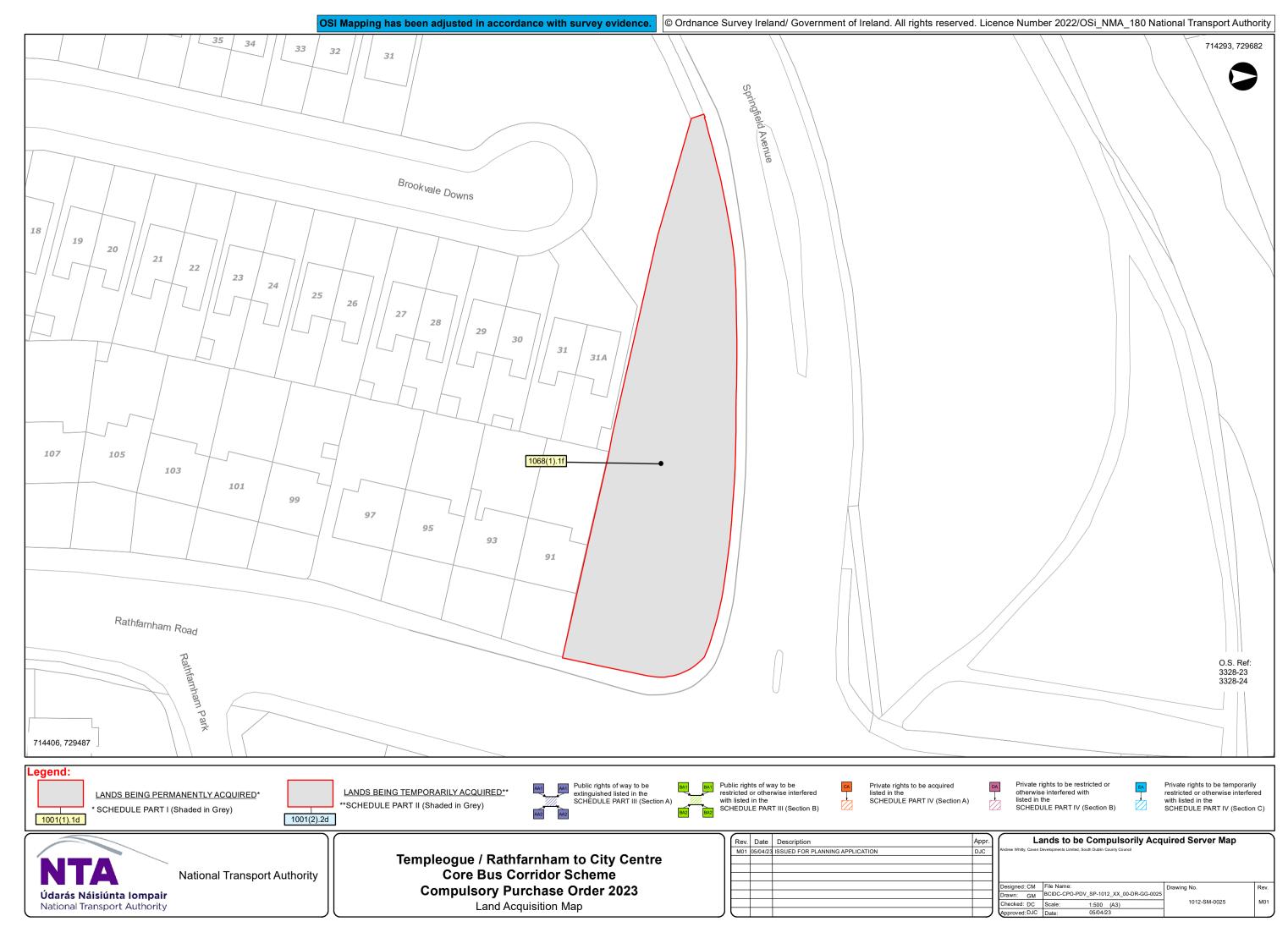
Aidan Gallagher

Head of Bus Connects Dublin Infrastructure,

National Transport Authority

### SCHEDULE (EXTRACT) PART I

Number on map	Quantit	y, Description and	Owners or Reputed	Lessees or Reputed	Occupiers
deposited at	situ	ation of land	Owners	Lessees	
NTA					
1068(1).1f	Area (Ha):	0.14149	Andrew Whitty,	None	Owner(s)
	Area (m2):	1414.9	Knockmark,		
	Description:	Recreational	Drumree,		Electricity Supply
	County:	Dublin	Co. Meath,		Board,
	Address:	Green Area adjacent	A85 WD00		ESB Head Office,
		to 91 Rathfarnham			27 Fitzwilliam
		Road, Rathfarnham,	Cavan Developments		Street Lower,
		Dublin 14	Limited,		Dublin 2,
			Breffni House,		D02KT92
			Hartwell Road,		
			Kill Village,		
			Kill,		
			Co. Kildare		
			South Dublin County		
			Council,		
			County Hall,		
			Tallaght,		
			Dublin 24,		
			D24A3XC		









# TEMPLEOGUE / RATHFARNHAM TO CITY CENTRE CORE BUS CORRIDOR SCHEME COMPULSORY PURCHASE ORDER 2023 SITE NOTICE

NOTICE IS HEREBY GIVEN THAT THE NATIONAL TRANSPORT AUTHORITY HAS MADE:

### TEMPLEOGUE / RATHFARNHAM TO CITY CENTRE CORE BUS CORRIDOR SCHEME COMPULSORY PURCHASE ORDER 2023

WHICH IS BEING SUBMITTED TO AN BORD PLEANÁLA FOR CONFIRMATION

IF CONFIRMED, THIS ORDER WILL AUTHORISE THE NATIONAL TRANSPORT AUTHORITY TO ACQUIRE COMPULSORILY THE FOLLOWING LAND AS DESCRIBED IN PART I OF THE SCHEDULE (SEE ACCOMPANYING EXTRACT) FOR THE PURPOSES OF CONSTRUCTION OF THE TEMPLEOGUE / RATHFARNHAM TO CITY CENTRE CORE BUS CORRIDOR SCHEME FOR THE PURPOSES OF FACILITATING PUBLIC TRANSPORT, AND TOGETHER WITH ALL ANCILLARY AND CONSEQUENTIAL WORKS ASSOCIATED THEREWITH.

A copy of the Order and of the maps referred to in it may be seen at:

National Transport Authority
Dún Scéine
Harcourt Lane
Dublin 2, D02 WT20

Opening Hours Monday to Friday 9:15 to 16:00 An Bord Pleanála, 64 Marlborough Street, Dublin 1, D01 V902

Opening Hours Monday to Friday 9:15 to 17:30

on working days between the times shown from Tuesday 25th of April to Tuesday 30th June 2023.

A copy of the Order and of the maps referred to in it are also available on the National Transport Authority website for the Templeogue / Rathfarnham to City Centre Core Bus Corridor Scheme at: www.templeoguerathfarnhamscheme.ie

Any objection to the Order should be made in writing to **An Bord Pleanála** (Strategic Infrastructure Division), 64 Marlborough Street, Dublin 1, D01 V902, so as to reach the said Board before 5.30pm on the 30<sup>th</sup> day of June 2023.

Additional information in relation to the Templeogue / Rathfarnham to City Centre Core Bus Corridor Scheme including a copy of the Environmental Impact Assessment Report (EIAR) and the Natura Impact Statement (NIS) are also available at the above location for inspection and/or purchase (in the case of the EIAR/NIS) and for inspection and downloading on the above mentioned website. Submissions may be made in writing to An Bord Pleanála in relation to (i) the likely effects on the environment of the proposed road development, if carried out, (ii) the implications of the proposed road development, if carried out, for proper planning and sustainable development in the area in which it is proposed to situate the proposed road development, and (iii) the likely significant effects of the proposed road development on European Sites between **Tuesday 25**th **April** and **Tuesday 30**th **June 2023**. Any submissions/observations must be accompanied by a fee of €50 (except for certain prescribed bodies) and must be received by the Board not later than 5.30 p.m. on the 30th June 2023.

Such submissions/observations must also include the following information:

- The name of the person making the submission or observation, the name of the person acting on his or her behalf, if any, and the address to which any correspondence relating the application should be sent,
- The subject matter of the submission or observation, and
- The reasons, consideration and arguments on which the submission or observation is based in full (Article 217 of the Planning and Development Regulations 2001, as amended, refers)

Submissions/observations can also be made on the An Bord Pleanála website at the following address: <a href="https://online.pleanala.ie/en-ie/sid/observation">https://online.pleanala.ie/en-ie/sid/observation</a>. Any enquiries relating to the application process should be directed to the Strategic Infrastructure Development Section of An Bord Pleanála (Tel. 01-8588100).

A person may question the validity of any decision by the Board on a proposed road development by way of an application for judicial review under the Rules of the Superior Courts (and in particular Order 84 of the Rules of the Superior Courts contained in S.I. No. 15 of 1986 as amended) and in accordance with sections 50, 50A and 50B of the Planning and Development Act 2000 (as amended).

Practical information on the review mechanism can also be accessed under the heading: "Legal Notices - Judicial Review Notice" on An Bord Pleanála website www.pleanala.ie. This information is also available on the Citizens Information Service website www.citizensinformation.ie.

Signed:

Aidan Gallagher

Head of Bus Connects Dublin Infrastructure,

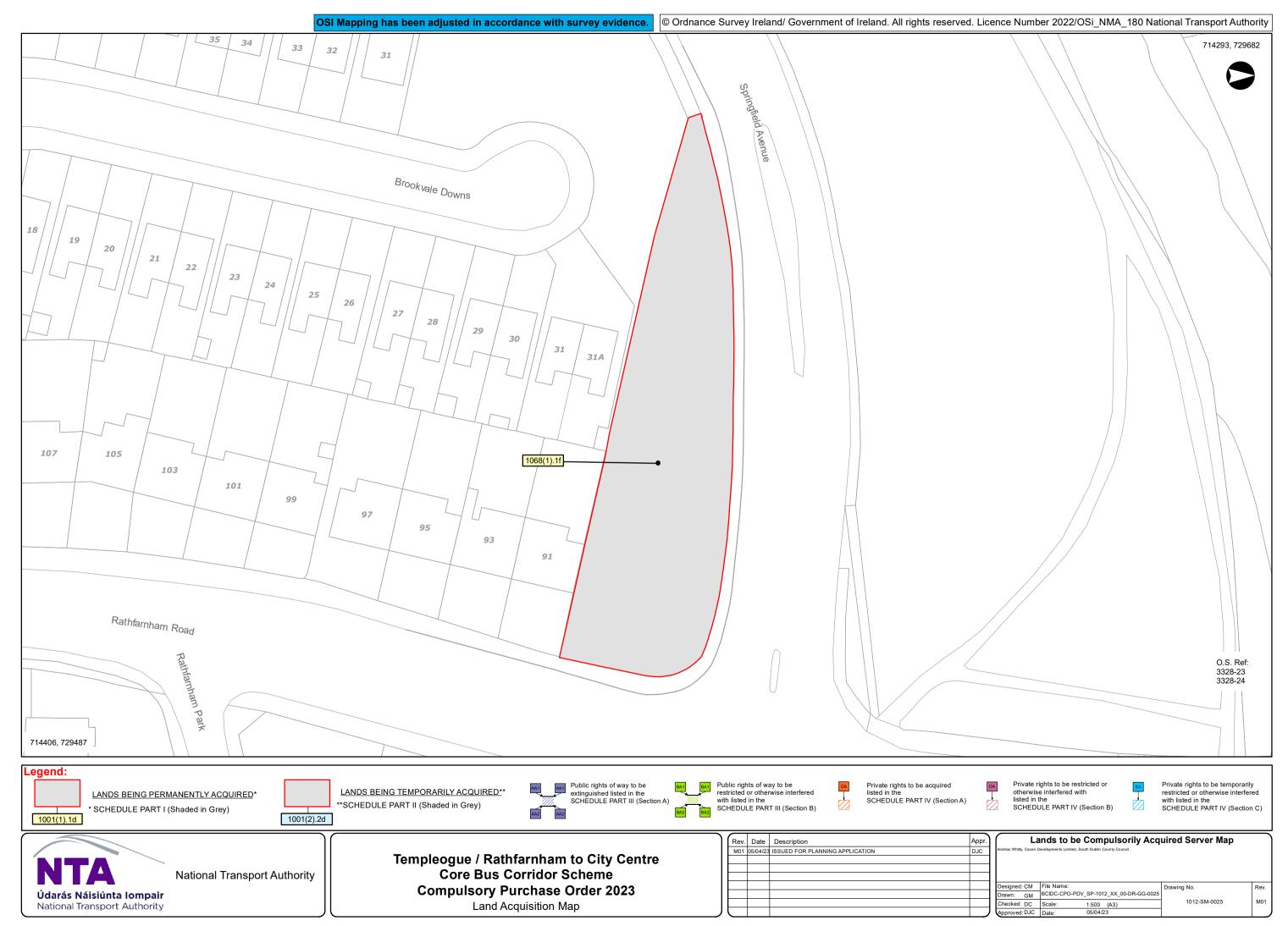
National Transport Authority

### SCHEDULE (EXTRACT)

PART I
Lands Being Permanently Acquired

Date of erection of site notice: 20/04/2023

Number on map	Quantit	y, Description and	Owners or Reputed	Lessees or Reputed	Occupiers
deposited at	situ	ation of land	Owners	Lessees	
NTA					
1068(1).1f	Area (Ha):	0.14149	Andrew Whitty,	None	Owner(s)
	Area (m2):	1414.9	Knockmark,		
	Description:	Recreational	Drumree,		Electricity Supply
	County:	Dublin	Co. Meath,		Board,
	Address:	Green Area adjacent	A85 WD00		ESB Head Office,
		to 91 Rathfarnham			27 Fitzwilliam
		Road, Rathfarnham,	Cavan Developments		Street Lower,
		Dublin 14	Limited,		Dublin 2,
			Breffni House,		D02KT92
			Hartwell Road,		
			Kill Village,		
			Kill,		
			Co. Kildare		
			South Dublin County		
			Council,		
			County Hall,		
			Tallaght,		
			Dublin 24,		
			D24A3XC		









# TEMPLEOGUE / RATHFARNHAM TO CITY CENTRE CORE BUS CORRIDOR SCHEME COMPULSORY PURCHASE ORDER 2023 SITE NOTICE

NOTICE IS HEREBY GIVEN THAT THE NATIONAL TRANSPORT AUTHORITY HAS MADE:

## TEMPLEOGUE / RATHFARNHAM TO CITY CENTRE CORE BUS CORRIDOR SCHEME COMPULSORY PURCHASE ORDER 2023

WHICH IS BEING SUBMITTED TO AN BORD PLEANÁLA FOR CONFIRMATION

IF CONFIRMED, THIS ORDER WILL AUTHORISE THE NATIONAL TRANSPORT AUTHORITY TO ACQUIRE COMPULSORILY THE FOLLOWING LAND AND/OR RIGHTS AS DESCRIBED IN PART I, PART IV (SECTION A) AND ALSO TO TEMPORARILY RESTRICT OR OTHERWISE INTERFERE WITH THE PRIVATE RIGHTS DESCRIBED IN PART IV (SECTION C) OF THE SCHEDULE (SEE ACCOMPANYING EXTRACT) FOR THE PURPOSES OF CONSTRUCTION OF THE TEMPLEOGUE / RATHFARNHAM TO CITY CENTRE CORE BUS CORRIDOR SCHEME FOR THE PURPOSES OF FACILITATING PUBLIC TRANSPORT, AND TOGETHER WITH ALL ANCILLARY AND CONSEQUENTIAL WORKS ASSOCIATED THEREWITH.

A copy of the order and of the maps referred to in it may be seen at:

National Transport Authority
Dún Scéine
Harcourt Lane
Dublin 2, D02 WT20

Opening Hours Monday to Friday 9:15 to 16:00 An Bord Pleanála, 64 Marlborough Street, Dublin 1, D01 V902

Opening Hours Monday to Friday 9:15 to 17:30

on working days between the times shown from Tuesday 25th of April to Tuesday 30th June 2023.

A copy of the Order and of the maps referred to in it are also available on the National Transport Authority website for the Templeogue / Rathfarnham to City Centre Core Bus Corridor Scheme at: www.templeoguerathfarnhamscheme.ie

Any objection to the Order should be made in writing to An Bord Pleanála (Strategic Infrastructure Division), 64 Marlborough Street, Dublin 1, D01 V902, so as to reach the said Board before 5.30pm on the 30<sup>th</sup> day of June 2023.

Additional information in relation to the Templeogue / Rathfarnham to City Centre Core Bus Corridor Scheme including a copy of the Environmental Impact Assessment Report (EIAR) and the Natura Impact Statement (NIS) are also available at the above location for inspection and/or purchase (in the case of the EIAR/NIS) and for inspection and downloading on the above mentioned website. Submissions may be made in writing to An Bord Pleanála in relation to (i) the likely effects on the environment of the proposed road development, if carried out, (ii) the implications of the proposed road development, if carried out, for proper planning and sustainable development in the area in which it is proposed to situate the proposed road development, and (iii) the likely significant effects of the proposed road development on a European site between **Tuesday 25**th **April** and **Tuesday 30**th **June 2023**. Any submissions/observations must be accompanied by a fee of €50 (except for certain prescribed bodies) and must be received by the Board not later than 5.30 p.m. on the 30th June 2023.

Such submissions/observations must also include the following information:

- The name of the person making the submission or observation, the name of the person acting on his or her behalf, if any, and the address to which any correspondence relating the application should be sent,
- The subject matter of the submission or observation, and
- The reasons, consideration and arguments on which the submission or observation is based in full (Article 217 of the Planning and Development Regulations 2001, as amended, refers)

Submissions/observations can also be made on the An Bord Pleanála website at the following address: <a href="https://online.pleanala.ie/en-ie/sid/observation">https://online.pleanala.ie/en-ie/sid/observation</a>. Any enquiries relating to the application process should be directed to the Strategic Infrastructure Development Section of An Bord Pleanála (Tel. 01-8588100).

A person may question the validity of any decision by the Board on a proposed road development by way of an application for judicial review under the Rules of the Superior Courts (and in particular Order 84 of the Rules of the Superior Courts contained in S.I. No. 15 of 1986 as amended) and in accordance with sections 50, 50A and 50B of the Planning and Development Act 2000 (as amended).

Practical information on the review mechanism can also be accessed under the heading: "Legal Notices - Judicial Review Notice" on An Bord Pleanála website www.pleanala.ie. This information is also available on the Citizens Information Service website www.citizensinformation.ie.

Date of erection of site notice: 20/04/2023

Signed:

Aidan Gallagher

Head of Bus Connects Dublin Infrastructure,

**National Transport Authority** 

### SCHEDULE (EXTRACT) PART I

Number on map deposited at NTA	Quantity, Des	cription and situation of land	Owners or Reputed Owners	Lessees or Reputed Lessees	Occupiers
1034(1).1d	Area (Ha): Area (m2): Description: County: Address:	0.00296 29.6 House Garden Dublin Laneway off Rathfarnham Road, Terenure, Dublin 6W	Mr. Brian McGill, 1A Wasdale Park, Dublin 6, D06 K0Y6  Mr. Noel O'Gara, Ballinahowen Court, Athlone, Co. Westmeath  Mrs. Naramon O'Gara, Ballinahowen Court, Athlone, Co. Westmeath	None	Owner(s)  McGlynn Cars, Wasdale House, Rathfarnham Road, Dublin 6W, D6WP778  Miss. Tracey Kelly, Wasdale House, Rathfarnham Road, Dublin 6W, D6W P778  Mr. Edward Callaghan, Wasdale House, Rathfarnham Road, Dublin 6W, Dablin 6W, Downer/ Occupier, Rathfarnham Road, Terenure,

Number on map deposited at NTA	Quantity, Description and situation of land	Owners or Reputed Owners	Lessees or Reputed Lessees	Occupiers
				Dublin 6W,
				D6WFA34
				The Trustees of the
				Little Sisters of the
				Assumption,
				c/o Archdiocese of
				Dublin,
				Drumcondra Road
				Lower,
				Dublin 9

**Lands Being Temporarily Acquired** 

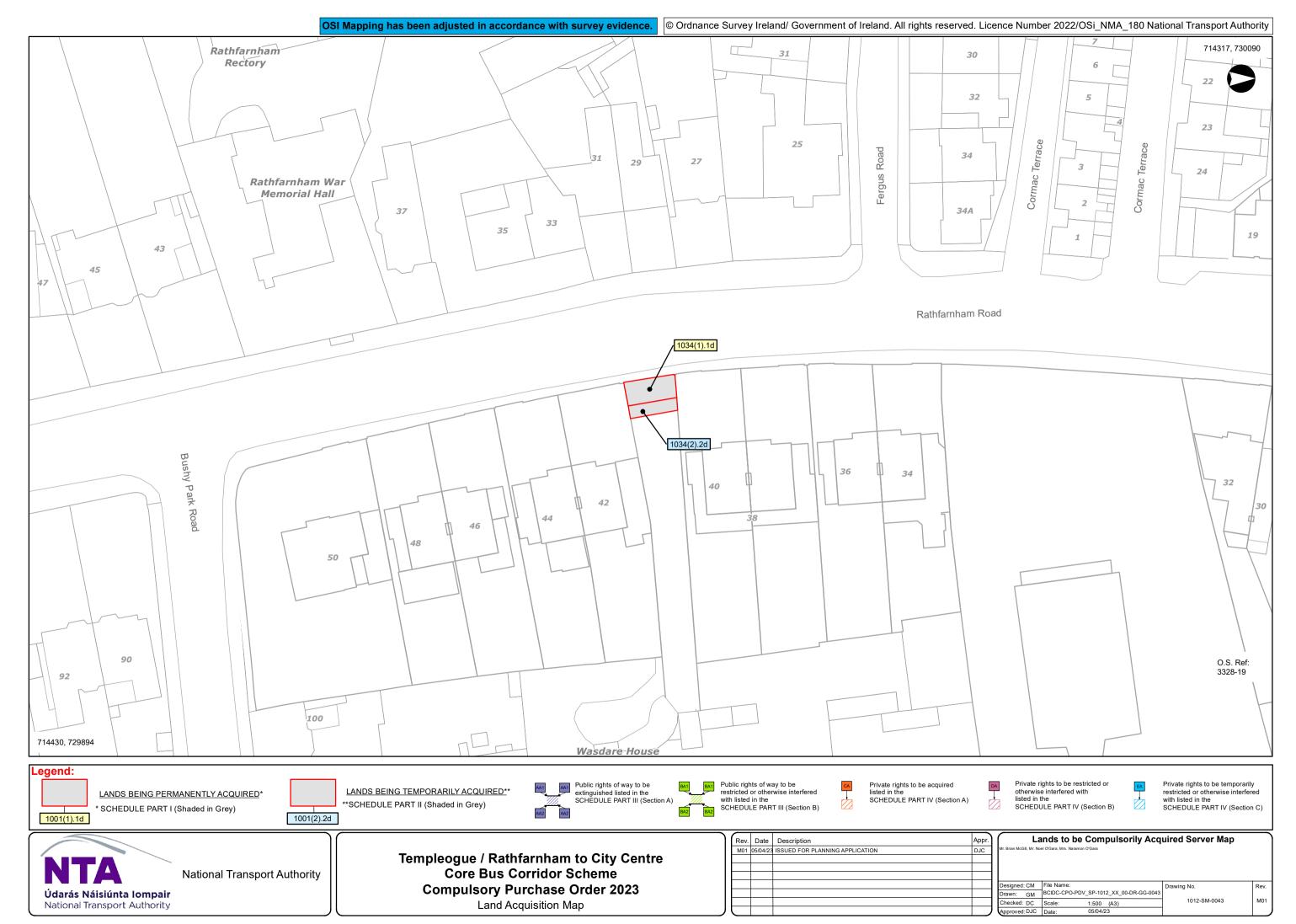
Number on map deposited at NTA		cription and situation of land	Owners or Reputed Owners	Lessees or Reputed Lessees	Occupiers
1034(2).2d	Area (Ha): Area (m2): Description: County: Address:	0.00153 15.3 House Garden Dublin Laneway off Rathfarnham Road, Terenure, Dublin 6W	Mr. Brian McGill, 1A Wasdale Park, Dublin 6, D06 K0Y6  Mr. Noel O'Gara, Ballinahowen Court, Athlone, Co. Westmeath  Mrs. Naramon O'Gara, Ballinahowen Court, Athlone, Co. Westmeath	None	Owner(s)  McGlynn Cars, Wasdale House, Rathfarnham Road, Dublin 6W, D6WP778  Miss. Tracey Kelly, Wasdale House, Rathfarnham Road, Dublin 6W, D6W P778  Mr. Edward Callaghan, Wasdale House, Rathfarnham Road, Dublin 6W, D6W P778  Owner/ Occupier, Rathfarnham Road, Terenure, Dublin 6W, D6WFA34  The Trustees of the Little Sisters of the Assumption, c/o Archdiocese of Dublin, Drumcondra Road Lower, Dublin 9

## SCHEDULE (EXTRACT) PART IV (SECTION A) Description of private rights to be acquired

Reference Number	Description	Owners or reputed owners of the Right to be Acquired
CD	All private rights within the area shaded orange and labelled 'CD' on the deposit map reference 1012-DM-0006 associated with plot reference 1034(1).1d as described in Part I of the Schedule.	Miss. Tracey Kelly, Wasdale House, Rathfarnham Road, Dublin 6W, D6W P778
		Mr. Edward Callaghan, Wasdale House, Rathfarnham Road, Dublin 6W, D6W P778

## SCHEDULE (EXTRACT) PART IV (SECTION C) Description of private rights to be restricted or otherwise interfered with

Reference Number	Description	Owners or reputed owners of the Right to be Acquired
ED	All private rights within the area shaded blue and labelled 'ED' on the deposit map reference 1012-DM-0006 associated with plot reference 1034(2).2d as described in Part II of the Schedule.	Miss. Tracey Kelly, Wasdale House, Rathfarnham Road, Dublin 6W, D6W P778  Mr. Edward Callaghan, Wasdale House, Rathfarnham Road, Dublin 6W, D6W P778











# TEMPLEOGUE / RATHFARNHAM TO CITY CENTRE CORE BUS CORRIDOR SCHEME COMPULSORY PURCHASE ORDER 2023 SITE NOTICE

NOTICE IS HEREBY GIVEN THAT THE NATIONAL TRANSPORT AUTHORITY HAS MADE:

### TEMPLEOGUE / RATHFARNHAM TO CITY CENTRE CORE BUS CORRIDOR SCHEME COMPULSORY PURCHASE ORDER 2023

WHICH IS BEING SUBMITTED TO AN BORD PLEANÁLA FOR CONFIRMATION

IF CONFIRMED, THIS ORDER WILL AUTHORISE THE NATIONAL TRANSPORT AUTHORITY TO ACQUIRE COMPULSORILY THE FOLLOWING LAND AS DESCRIBED IN PART I AND PART II OF THE SCHEDULE (SEE ACCOMPANYING EXTRACT) FOR THE PURPOSES OF CONSTRUCTION OF THE TEMPLEOGUE / RATHFARNHAM TO CITY CENTRE CORE BUS CORRIDOR SCHEME FOR THE PURPOSES OF FACILITATING PUBLIC TRANSPORT, AND TOGETHER WITH ALL ANCILLARY AND CONSEQUENTIAL WORKS ASSOCIATED THEREWITH.

A copy of the Order and of the maps referred to in it may be seen at:

National Transport Authority
Dún Scéine
Harcourt Lane
Dublin 2, D02 WT20

Opening Hours Monday to Friday 9:15 to 16:00 An Bord Pleanála, 64 Marlborough Street, Dublin 1, D01 V902

Opening Hours Monday to Friday 9:15 to 17:30

on working days between the times shown from Tuesday 25th of April to Tuesday 30th June 2023.

A copy of the Order and of the maps referred to in it are also available on the National Transport Authority website for the Templeogue / Rathfarnham to City Centre Core Bus Corridor Scheme at: www.templeoguerathfarnhamscheme.ie

Any objection to the Order should be made in writing to **An Bord Pleanála (Strategic Infrastructure Division)**, **64 Marlborough Street, Dublin 1, D01 V902**, so as to reach the said Board before **5.30pm on the 30<sup>th</sup> day** of **June 2023**.

Additional information in relation to the Templeogue / Rathfarnham to City Centre Core Bus Corridor Scheme including a copy of the Environmental Impact Assessment Report (EIAR) and the Natura Impact Statement (NIS) are also available at the above location for inspection and/or purchase (in the case of the EIAR/NIS) and for inspection and downloading on the above mentioned website. Submissions may be made in writing to An Bord Pleanála in relation to (i) the likely effects on the environment of the proposed road development, if carried out, (ii) the implications of the proposed road development, if carried out, for proper planning and sustainable development in the area in which it is proposed to situate the proposed road development, and (iii) the likely significant effects of the proposed road development on European Sites between **Tuesday 25**th **April** and **Tuesday 30**th **June 2023.** Any submissions/observations must be accompanied by a fee of €50 (except for certain prescribed bodies) and must be received by the Board not later than 5.30 p.m. on the 30th June 2023.

Such submissions/observations must also include the following information:

- The name of the person making the submission or observation, the name of the person acting on his or her behalf, if any, and the address to which any correspondence relating the application should be sent,
- The subject matter of the submission or observation, and
- The reasons, consideration and arguments on which the submission or observation is based in full (Article 217 of the Planning and Development Regulations 2001, as amended, refers)

Submissions/observations can also be made on the An Bord Pleanála website at the following address: <a href="https://online.pleanala.ie/en-ie/sid/observation">https://online.pleanala.ie/en-ie/sid/observation</a>. Any enquiries relating to the application process should be directed to the Strategic Infrastructure Development Section of An Bord Pleanála (Tel. 01-8588100).

A person may question the validity of any decision by the Board on a proposed road development by way of an application for judicial review under the Rules of the Superior Courts (and in particular Order 84 of the Rules of the Superior Courts contained in S.I. No. 15 of 1986 as amended) and in accordance with sections 50, 50A and 50B of the Planning and Development Act 2000 (as amended).

Practical information on the review mechanism can also be accessed under the heading: "Legal Notices - Judicial Review Notice" on An Bord Pleanála website www.pleanala.ie. This information is also available on the Citizens Information Service website www.citizensinformation.ie.

Date of erection of site notice: 20/04/2023

Signed:

Aidan Gallagher

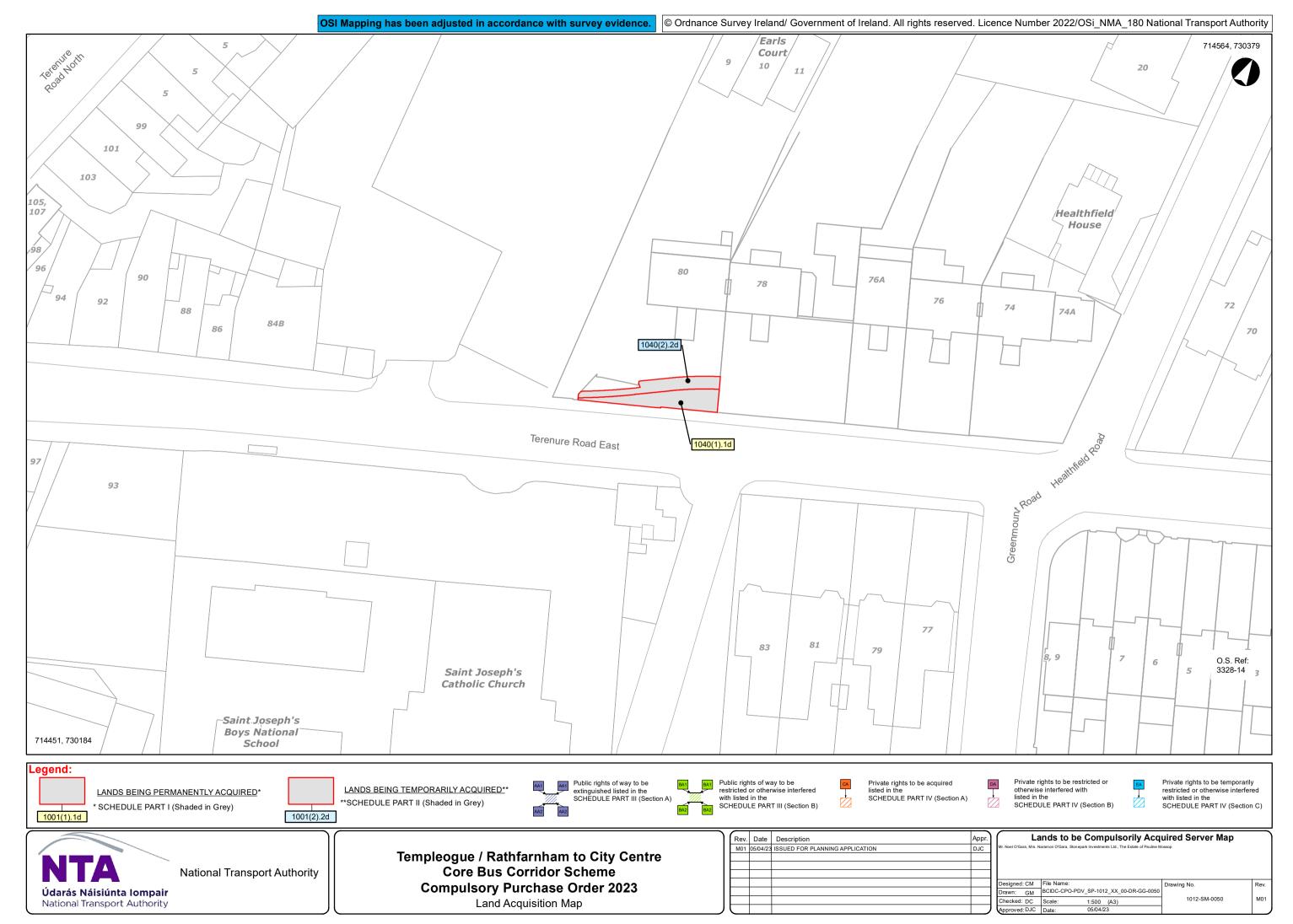
Head of Bus Connects Dublin Infrastructure,

National Transport Authority

### SCHEDULE (EXTRACT) PART I

Number on map deposited at		y, Description and nation of land	Owners or Reputed Owners	Lessees or Reputed Lessees	Occupiers
NTA					
1040(1).1d	Area (Ha):	0.00457	Mr. Noel O'Gara,	None	VARIOUS – SEE
	Area (m2):	45.7	Ballinahowen Court,		WEBSITE FOR
	Description:	House Garden	Athlone,		DETAILS
	County:	Dublin	Co. Westmeath		
	Address:	Earls Court, 80	Mrs. Naramon O'Gara,		
		Terenure Road East,	Ballinahowen Court,		
		Dublin 6	Athlone,		
			Co. Westmeath		
			Stonepark Investments		
			Ltd.,		
			1A The Orchard,		
			Stonepark Abbey,		
			Grange Road,		
			Rathfarnham,		
			Dublin 14		
			The Estate of Pauline		
			Mossop,		
			c/o Richard Mossop,		
			executor,		
			2 Castle Close,		
			Sandycove,		
			Co. Dublin		

Lands Being Temporarily Acquired						
Number on map	Quantity	y, Description and	Owners or Reputed	Lessees or Reputed	Occupiers	
deposited at	situation of land		Owners	Lessees		
NTA						
1040(2).2d	Area (Ha):	0.00348	Mr. Noel O'Gara,	None	VARIOUS – SEE	
	Area (m2):	34.8	Ballinahowen Court,		WEBSITE FOR	
	Description:	House Garden	Athlone,		DETAILS	
	County:	Dublin	Co. Westmeath			
	Address:	Earls Court, 80	Mrs. Naramon O'Gara,			
		Terenure Road East,	Ballinahowen Court,			
		Dublin 6	Athlone,			
			Co. Westmeath			
			Stonepark Investments			
			Ltd.,			
			1A The Orchard,			
			Stonepark Abbey,			
			Grange Road,			
			Rathfarnham,			
			Dublin 14			
			The Estate of Pauline			
			Mossop,			
			c/o Richard Mossop,			
			executor,			
			2 Castle Close,			
			Sandycove,			
			Co. Dublin			









# TEMPLEOGUE / RATHFARNHAM TO CITY CENTRE CORE BUS CORRIDOR SCHEME COMPULSORY PURCHASE ORDER 2023 SITE NOTICE

NOTICE IS HEREBY GIVEN THAT THE NATIONAL TRANSPORT AUTHORITY HAS MADE:

### TEMPLEOGUE / RATHFARNHAM TO CITY CENTRE CORE BUS CORRIDOR SCHEME COMPULSORY PURCHASE ORDER 2023

WHICH IS BEING SUBMITTED TO AN BORD PLEANÁLA FOR CONFIRMATION

IF CONFIRMED, THIS ORDER WILL AUTHORISE THE NATIONAL TRANSPORT AUTHORITY TO ACQUIRE COMPULSORILY THE FOLLOWING LAND AS DESCRIBED IN PART I AND PART II OF THE SCHEDULE (SEE ACCOMPANYING EXTRACT) FOR THE PURPOSES OF CONSTRUCTION OF THE TEMPLEOGUE / RATHFARNHAM TO CITY CENTRE CORE BUS CORRIDOR SCHEME FOR THE PURPOSES OF FACILITATING PUBLIC TRANSPORT, AND TOGETHER WITH ALL ANCILLARY AND CONSEQUENTIAL WORKS ASSOCIATED THEREWITH.

A copy of the Order and of the maps referred to in it may be seen at:

National Transport Authority
Dún Scéine
Harcourt Lane
Dublin 2, D02 WT20

Opening Hours Monday to Friday 9:15 to 16:00 An Bord Pleanála, 64 Marlborough Street, Dublin 1, D01 V902

Opening Hours Monday to Friday 9:15 to 17:30

on working days between the times shown from Tuesday 25th of April to Tuesday 30th June 2023.

A copy of the Order and of the maps referred to in it are also available on the National Transport Authority website for the Templeogue / Rathfarnham to City Centre Core Bus Corridor Scheme at: www.templeoguerathfarnhamscheme.ie

Any objection to the Order should be made in writing to **An Bord Pleanála** (**Strategic Infrastructure Division**), **64 Marlborough Street**, **Dublin 1**, **D01 V902**, so as to reach the said Board before **5.30pm on the 30<sup>th</sup> day** of **June 2023**.

Additional information in relation to the Templeogue / Rathfarnham to City Centre Core Bus Corridor Scheme including a copy of the Environmental Impact Assessment Report (EIAR) and the Natura Impact Statement (NIS) are also available at the above location for inspection and/or purchase (in the case of the EIAR/NIS) and for inspection and downloading on the above mentioned website. Submissions may be made in writing to An Bord Pleanála in relation to (i) the likely effects on the environment of the proposed road development, if carried out, (ii) the implications of the proposed road development, if carried out, for proper planning and sustainable development in the area in which it is proposed to situate the proposed road development, and (iii) the likely significant effects of the proposed road development on European Sites between **Tuesday 25**th **April** and **Tuesday 30**th **June 2023**. Any submissions/observations must be accompanied by a fee of €50 (except for certain prescribed bodies) and must be received by the Board not later than 5.30 p.m. on the 30th June 2023.

Such submissions/observations must also include the following information:

- The name of the person making the submission or observation, the name of the person acting on his or her behalf, if any, and the address to which any correspondence relating the application should be sent,
- The subject matter of the submission or observation, and
- The reasons, consideration and arguments on which the submission or observation is based in full (Article 217 of the Planning and Development Regulations 2001, as amended, refers)

Submissions/observations can also be made on the An Bord Pleanála website at the following address: <a href="https://online.pleanala.ie/en-ie/sid/observation">https://online.pleanala.ie/en-ie/sid/observation</a>. Any enquiries relating to the application process should be directed to the Strategic Infrastructure Development Section of An Bord Pleanála (Tel. 01-8588100).

A person may question the validity of any decision by the Board on a proposed road development by way of an application for judicial review under the Rules of the Superior Courts (and in particular Order 84 of the Rules of the Superior Courts contained in S.I. No. 15 of 1986 as amended) and in accordance with sections 50, 50A and 50B of the Planning and Development Act 2000 (as amended).

Practical information on the review mechanism can also be accessed under the heading: "Legal Notices - Judicial Review Notice" on An Bord Pleanála website www.pleanala.ie. This information is also available on the Citizens Information Service website www.citizensinformation.ie.

Date of erection of site notice: 20/04/2023

Signed:

Aidan Gallagher

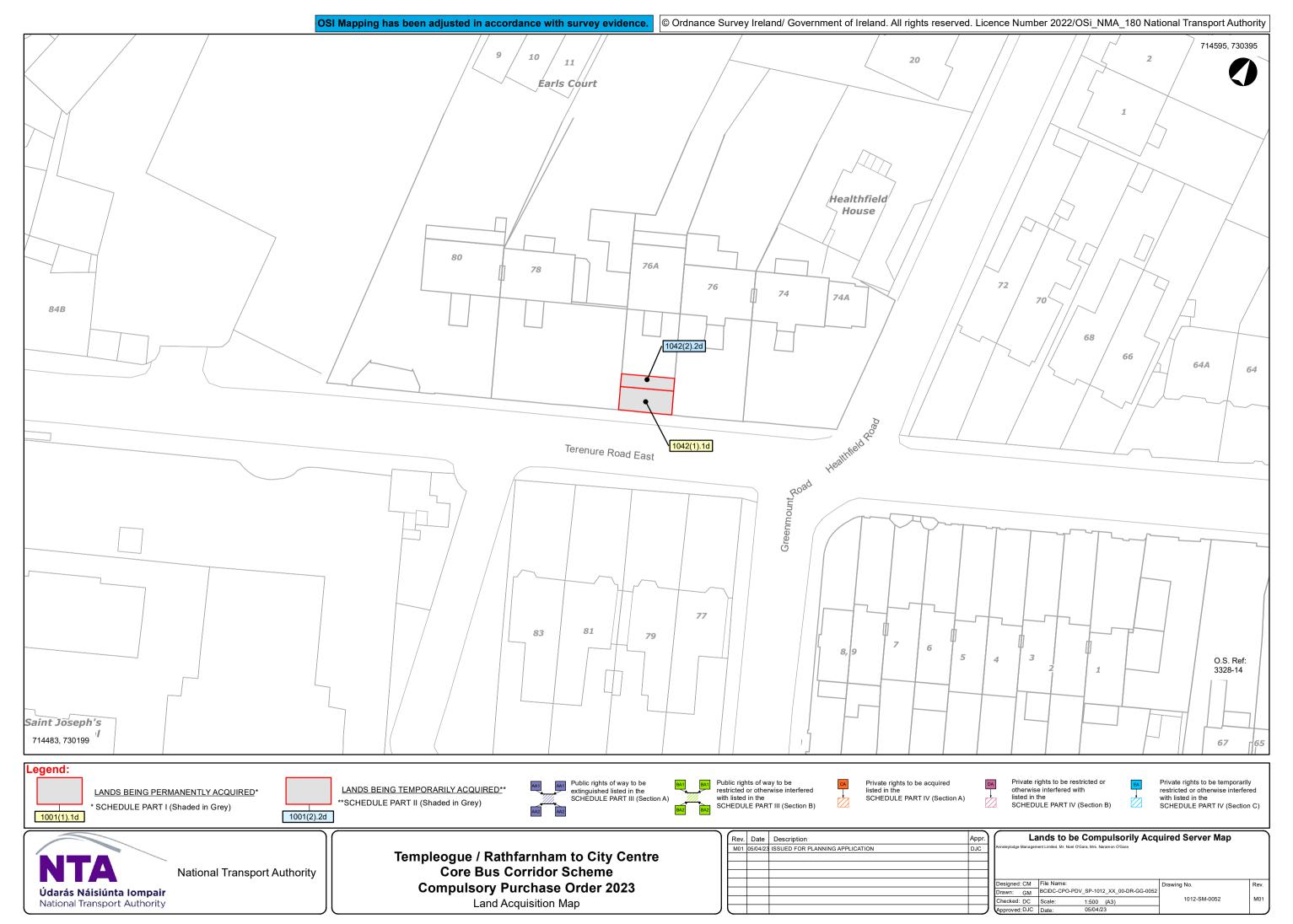
Head of Bus Connects Dublin Infrastructure,

National Transport Authority

### SCHEDULE (EXTRACT)

Number on map	Quantity	y, Description and	Owners or Reputed	Lessees or Reputed	Occupiers
deposited at	situ	ation of land	Owners	Lessees	
NTA					
1042(1).1d	Area (Ha):	0.00309	Annsleylodge	None	VARIOUS – SEE
	Area (m2):	30.9	Management Limited,		WEBSITE FOR
	Description:	House Garden	12 Maple Manor,		DETAILS
	County:	Dublin	Cabinteely,		
	Address:	Annsley Lodge, 76A	Dublin 18,		
		Terenure Road East,	D18 X2K5		
		Terenure, Dublin 6			
			Mr. Noel O'Gara,		
			Ballinahowen Court,		
			Athlone,		
			Co. Westmeath		
			Mrs. Naramon O'Gara,		
			Ballinahowen Court,		
			Athlone,		
			Co. Westmeath		

	Lands being remporarily Acquired					
Number on map	Quantit	y, Description and	Owners or Reputed	Lessees or Reputed	Occupiers	
deposited at	situation of land		Owners	Lessees		
NTA						
1042(2).2d	Area (Ha):	0.00167	Annsleylodge	None	VARIOUS – SEE	
	Area (m2):	16.7	Management Limited,		WEBSITE FOR	
	Description:	House Garden	12 Maple Manor,		DETAILS	
	County:	Dublin	Cabinteely,			
	Address:	Annsley Lodge, 76A	Dublin 18,			
		Terenure Road East,	D18 X2K5			
		Terenure, Dublin 6				
			Mr. Noel O'Gara,			
			Ballinahowen Court,			
			Athlone,			
			Co. Westmeath			
			Mrs. Naramon O'Gara,			
			Ballinahowen Court,			
			Athlone,			
			Co. Westmeath			









# TEMPLEOGUE / RATHFARNHAM TO CITY CENTRE CORE BUS CORRIDOR SCHEME COMPULSORY PURCHASE ORDER 2023 SITE NOTICE

NOTICE IS HEREBY GIVEN THAT THE NATIONAL TRANSPORT AUTHORITY HAS MADE:

### TEMPLEOGUE / RATHFARNHAM TO CITY CENTRE CORE BUS CORRIDOR SCHEME COMPULSORY PURCHASE ORDER 2023

WHICH IS BEING SUBMITTED TO AN BORD PLEANÁLA FOR CONFIRMATION

IF CONFIRMED, THIS ORDER WILL AUTHORISE THE NATIONAL TRANSPORT AUTHORITY TO ACQUIRE COMPULSORILY THE FOLLOWING LAND AS DESCRIBED IN PART I AND PART II OF THE SCHEDULE (SEE ACCOMPANYING EXTRACT) FOR THE PURPOSES OF CONSTRUCTION OF THE TEMPLEOGUE / RATHFARNHAM TO CITY CENTRE CORE BUS CORRIDOR SCHEME FOR THE PURPOSES OF FACILITATING PUBLIC TRANSPORT, AND TOGETHER WITH ALL ANCILLARY AND CONSEQUENTIAL WORKS ASSOCIATED THEREWITH.

A copy of the Order and of the maps referred to in it may be seen at:

National Transport Authority
Dún Scéine
Harcourt Lane
Dublin 2, D02 WT20

Opening Hours Monday to Friday 9:15 to 16:00 An Bord Pleanála, 64 Marlborough Street, Dublin 1, D01 V902

Opening Hours Monday to Friday 9:15 to 17:30

on working days between the times shown from Tuesday 25th of April to Tuesday 30th June 2023.

A copy of the Order and of the maps referred to in it are also available on the National Transport Authority website for the Templeogue / Rathfarnham to City Centre Core Bus Corridor Scheme at: www.templeoguerathfarnhamscheme.ie

Any objection to the Order should be made in writing to **An Bord Pleanála (Strategic Infrastructure Division)**, **64 Marlborough Street, Dublin 1, D01 V902**, so as to reach the said Board before **5.30pm on the 30<sup>th</sup> day** of **June 2023**.

Additional information in relation to the Templeogue / Rathfarnham to City Centre Core Bus Corridor Scheme including a copy of the Environmental Impact Assessment Report (EIAR) and the Natura Impact Statement (NIS) are also available at the above location for inspection and/or purchase (in the case of the EIAR/NIS) and for inspection and downloading on the above mentioned website. Submissions may be made in writing to An Bord Pleanála in relation to (i) the likely effects on the environment of the proposed road development, if carried out, (ii) the implications of the proposed road development, if carried out, for proper planning and sustainable development in the area in which it is proposed to situate the proposed road development, and (iii) the likely significant effects of the proposed road development on European Sites between **Tuesday 25**th **April** and **Tuesday 30**th **June 2023.** Any submissions/observations must be accompanied by a fee of €50 (except for certain prescribed bodies) and must be received by the Board not later than 5.30 p.m. on the 30th June 2023.

Such submissions/observations must also include the following information:

- The name of the person making the submission or observation, the name of the person acting on his or her behalf, if any, and the address to which any correspondence relating the application should be sent,
- The subject matter of the submission or observation, and
- The reasons, consideration and arguments on which the submission or observation is based in full (Article 217 of the Planning and Development Regulations 2001, as amended, refers)

Submissions/observations can also be made on the An Bord Pleanála website at the following address: <a href="https://online.pleanala.ie/en-ie/sid/observation">https://online.pleanala.ie/en-ie/sid/observation</a>. Any enquiries relating to the application process should be directed to the Strategic Infrastructure Development Section of An Bord Pleanála (Tel. 01-8588100).

A person may question the validity of any decision by the Board on a proposed road development by way of an application for judicial review under the Rules of the Superior Courts (and in particular Order 84 of the Rules of the Superior Courts contained in S.I. No. 15 of 1986 as amended) and in accordance with sections 50, 50A and 50B of the Planning and Development Act 2000 (as amended).

Practical information on the review mechanism can also be accessed under the heading: "Legal Notices - Judicial Review Notice" on An Bord Pleanála website www.pleanala.ie. This information is also available on the Citizens Information Service website <a href="https://www.citizensinformation.ie">www.citizensinformation.ie</a>.

Date of erection of site notice: 20/04/2023

Signed:

Aidan Gallagher

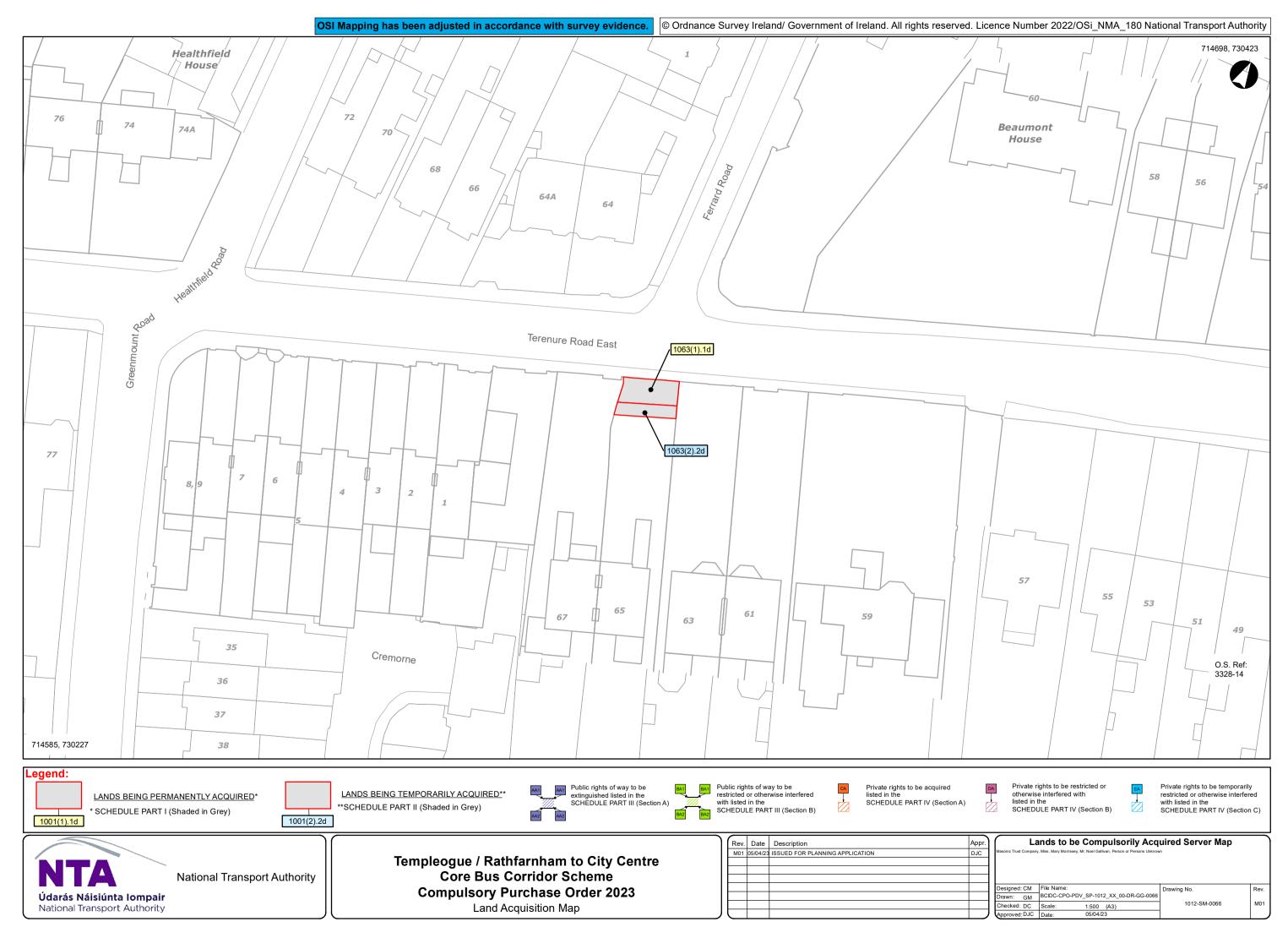
Head of Bus Connects Dublin Infrastructure,

National Transport Authority

### SCHEDULE (EXTRACT) PART I

Number on map	Quantit	y, Description and	Owners or Reputed	Lessees or Reputed	Occupiers
deposited at	situ	ation of land	Owners	Lessees	
NTA					
1063(1).1d	Area (Ha):	0.00350	Masonic Trust Company,	Miss. Susanne	VARIOUS – SEE
	Area (m2):	35.0	19 Molesworth Street,	Cassells,	WEBSITE FOR
	Description:	House Garden	Dublin 2,	41 Landscape	DETAILS
	County:	Dublin	D02HK50	Gardens,	
	Address:	65 Terenure Road		Churchtown,	
		East, Dublin 6, D06	Miss. Mary Morrissey,	Dublin 14,	
		T2R0	Wynander,	D14F893	
			51 Hainault Road,		
			Dublin 18,		
			D18 F6K3		
			Mr. Noel Gallivan,		
			Wynander,		
			51 Hainault Road,		
			Dublin 18,		
			D18 F6K3		
			Person or Persons		
			Unknown		

Lands being Temporarny Acquired						
Number on map	Quantity	y, Description and	Owners or Reputed	Lessees or Reputed	Occupiers	
deposited at	situ	ation of land	Owners	Lessees		
NTA						
1063(2).2d	Area (Ha):	0.00191	Masonic Trust Company,	Miss. Susanne	VARIOUS – SEE	
	Area (m2):	19.1	19 Molesworth Street,	Cassells,	WEBSITE FOR	
	Description:	House Garden	Dublin 2,	41 Landscape	DETAILS	
	County:	Dublin	D02HK50	Gardens,		
	Address:	65 Terenure Road		Churchtown,		
		East, Dublin 6, D06	Miss. Mary Morrissey,	Dublin 14,		
		T2R0	Wynander,	D14F893		
			51 Hainault Road,			
			Dublin 18,			
			D18 F6K3			
			Mr. Noel Gallivan,			
			Wynander,			
			51 Hainault Road,			
			Dublin 18,			
			D18 F6K3			
			Person or Persons			
			Unknown			









# TEMPLEOGUE / RATHFARNHAM TO CITY CENTRE CORE BUS CORRIDOR SCHEME COMPULSORY PURCHASE ORDER 2023 SITE NOTICE

NOTICE IS HEREBY GIVEN THAT THE NATIONAL TRANSPORT AUTHORITY HAS MADE:

### TEMPLEOGUE / RATHFARNHAM TO CITY CENTRE CORE BUS CORRIDOR SCHEME COMPULSORY PURCHASE ORDER 2023

WHICH IS BEING SUBMITTED TO AN BORD PLEANÁLA FOR CONFIRMATION

IF CONFIRMED, THIS ORDER WILL AUTHORISE THE NATIONAL TRANSPORT AUTHORITY TO ACQUIRE COMPULSORILY THE FOLLOWING LAND AS DESCRIBED IN PART I AND PART II OF THE SCHEDULE (SEE ACCOMPANYING EXTRACT) FOR THE PURPOSES OF CONSTRUCTION OF THE TEMPLEOGUE / RATHFARNHAM TO CITY CENTRE CORE BUS CORRIDOR SCHEME FOR THE PURPOSES OF FACILITATING PUBLIC TRANSPORT, AND TOGETHER WITH ALL ANCILLARY AND CONSEQUENTIAL WORKS ASSOCIATED THEREWITH.

A copy of the Order and of the maps referred to in it may be seen at:

National Transport Authority
Dún Scéine
Harcourt Lane
Dublin 2, D02 WT20

Opening Hours Monday to Friday 9:15 to 16:00 An Bord Pleanála, 64 Marlborough Street, Dublin 1, D01 V902

Opening Hours Monday to Friday 9:15 to 17:30

on working days between the times shown from Tuesday 25th of April to Tuesday 30th June 2023.

A copy of the Order and of the maps referred to in it are also available on the National Transport Authority website for the Templeogue / Rathfarnham to City Centre Core Bus Corridor Scheme at: www.templeoguerathfarnhamscheme.ie

Any objection to the Order should be made in writing to **An Bord Pleanála (Strategic Infrastructure Division)**, **64 Marlborough Street, Dublin 1, D01 V902**, so as to reach the said Board before **5.30pm on the 30<sup>th</sup> day** of **June 2023**.

Additional information in relation to the Templeogue / Rathfarnham to City Centre Core Bus Corridor Scheme including a copy of the Environmental Impact Assessment Report (EIAR) and the Natura Impact Statement (NIS) are also available at the above location for inspection and/or purchase (in the case of the EIAR/NIS) and for inspection and downloading on the above mentioned website. Submissions may be made in writing to An Bord Pleanála in relation to (i) the likely effects on the environment of the proposed road development, if carried out, (ii) the implications of the proposed road development, if carried out, for proper planning and sustainable development in the area in which it is proposed to situate the proposed road development, and (iii) the likely significant effects of the proposed road development on European Sites between **Tuesday 25**th **April** and **Tuesday 30**th **June 2023**. Any submissions/observations must be accompanied by a fee of €50 (except for certain prescribed bodies) and must be received by the Board not later than 5.30 p.m. on the 30th June 2023.

Such submissions/observations must also include the following information:

- The name of the person making the submission or observation, the name of the person acting on his or her behalf, if any, and the address to which any correspondence relating the application should be sent,
- The subject matter of the submission or observation, and
- The reasons, consideration and arguments on which the submission or observation is based in full (Article 217 of the Planning and Development Regulations 2001, as amended, refers)

Submissions/observations can also be made on the An Bord Pleanála website at the following address: <a href="https://online.pleanala.ie/en-ie/sid/observation">https://online.pleanala.ie/en-ie/sid/observation</a>. Any enquiries relating to the application process should be directed to the Strategic Infrastructure Development Section of An Bord Pleanála (Tel. 01-8588100).

A person may question the validity of any decision by the Board on a proposed road development by way of an application for judicial review under the Rules of the Superior Courts (and in particular Order 84 of the Rules of the Superior Courts contained in S.I. No. 15 of 1986 as amended) and in accordance with sections 50, 50A and 50B of the Planning and Development Act 2000 (as amended).

Practical information on the review mechanism can also be accessed under the heading: "Legal Notices - Judicial Review Notice" on An Bord Pleanála website www.pleanala.ie. This information is also available on the Citizens Information Service website www.citizensinformation.ie.

Date of erection of site notice: 20/04/2023

Signed:

Aidan Gallagher

Head of Bus Connects Dublin Infrastructure,

National Transport Authority

### SCHEDULE (EXTRACT)

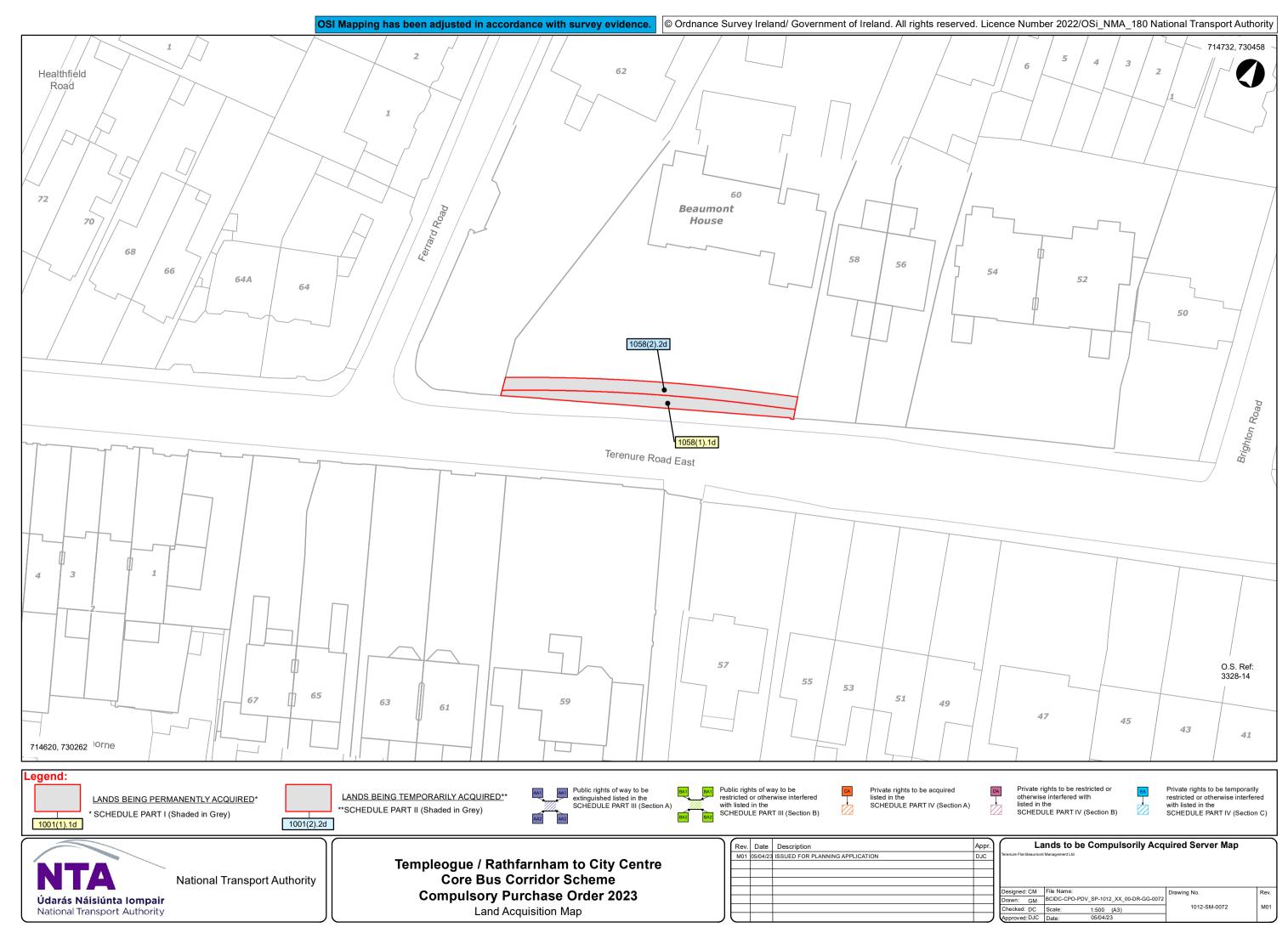
#### PART I

**Lands Being Permanently Acquired** 

Number on map deposited at NTA		y, Description and action of land	Owners or Reputed Owners	Lessees or Reputed Lessees	Occupiers
1058(1).1d	Area (Ha):	0.00756	Terenure Flat Beaumont	None	VARIOUS – SEE
	Area (m2):	75.6	Management Ltd.,		WEBSITE FOR
	Description:	House Garden	7A Saint Kieran's		DETAILS
	County:	Dublin	Enterprise Centre,		
	Address:	Beaumont House, 60	Furze Road,		
		Terenure Road East,	Sandyford Business Park,		
		Dublin 6	Dublin 18,		
			D18F2Y3		

### SCHEDULE (EXTRACT) PART II

Number on map deposited at NTA	,	y, Description and nation of land	Owners or Reputed Owners	Lessees or Reputed Lessees	Occupiers
1058(2).2d	Area (Ha):	0.00914	Terenure Flat Beaumont	None	VARIOUS – SEE
	Area (m2):	91.4	Management Ltd.,		WEBSITE FOR
	Description:	House Garden	7A Saint Kieran's		DETAILS
	County:	Dublin	Enterprise Centre,		
	Address:	Beaumont House, 60	Furze Road,		
		Terenure Road East,	Sandyford Business Park,		
		Dublin 6	Dublin 18,		
			D18F2Y3		









# TEMPLEOGUE / RATHFARNHAM TO CITY CENTRE CORE BUS CORRIDOR SCHEME COMPULSORY PURCHASE ORDER 2023 SITE NOTICE

NOTICE IS HEREBY GIVEN THAT THE NATIONAL TRANSPORT AUTHORITY HAS MADE:

## TEMPLEOGUE / RATHFARNHAM TO CITY CENTRE CORE BUS CORRIDOR SCHEME COMPULSORY PURCHASE ORDER 2023

WHICH IS BEING SUBMITTED TO AN BORD PLEANÁLA FOR CONFIRMATION

IF CONFIRMED, THIS ORDER WILL AUTHORISE THE NATIONAL TRANSPORT AUTHORITY TO ACQUIRE COMPULSORILY THE FOLLOWING LAND AND/OR RIGHTS AS DESCRIBED IN PART I, PART IV (SECTION A) AND ALSO TO TEMPORARILY RESTRICT OR OTHERWISE INTERFERE WITH THE PRIVATE RIGHTS DESCRIBED IN PART IV (SECTION C) OF THE SCHEDULE (SEE ACCOMPANYING EXTRACT) FOR THE PURPOSES OF CONSTRUCTION OF THE TEMPLEOGUE / RATHFARNHAM TO CITY CENTRE CORE BUS CORRIDOR SCHEME FOR THE PURPOSES OF FACILITATING PUBLIC TRANSPORT, AND TOGETHER WITH ALL ANCILLARY AND CONSEQUENTIAL WORKS ASSOCIATED THEREWITH.

A copy of the order and of the maps referred to in it may be seen at:

National Transport Authority
Dún Scéine
Harcourt Lane
Dublin 2, D02 WT20

Opening Hours Monday to Friday 9:15 to 16:00 An Bord Pleanála, 64 Marlborough Street, Dublin 1, D01 V902

Opening Hours Monday to Friday 9:15 to 17:30

on working days between the times shown from Tuesday 25th of April to Tuesday 30th June 2023.

A copy of the Order and of the maps referred to in it are also available on the National Transport Authority website for the Templeogue / Rathfarnham to City Centre Core Bus Corridor Scheme at: www.templeoguerathfarnhamscheme.ie

Any objection to the Order should be made in writing to An Bord Pleanála (Strategic Infrastructure Division), 64 Marlborough Street, Dublin 1, D01 V902, so as to reach the said Board before 5.30pm on the 30<sup>th</sup> day of June 2023.

Additional information in relation to the Templeogue / Rathfarnham to City Centre Core Bus Corridor Scheme including a copy of the Environmental Impact Assessment Report (EIAR) and the Natura Impact Statement (NIS) are also available at the above location for inspection and/or purchase (in the case of the EIAR/NIS) and for inspection and downloading on the above mentioned website. Submissions may be made in writing to An Bord Pleanála in relation to (i) the likely effects on the environment of the proposed road development, if carried out, (ii) the implications of the proposed road development, if carried out, for proper planning and sustainable development in the area in which it is proposed to situate the proposed road development, and (iii) the likely significant effects of the proposed road development on a European site between **Tuesday 25**th **April** and **Tuesday 30**th **June 2023**. Any submissions/observations must be accompanied by a fee of €50 (except for certain prescribed bodies) and must be received by the Board not later than 5.30 p.m. on the 30th June 2023.

Such submissions/observations must also include the following information:

- The name of the person making the submission or observation, the name of the person acting on his or her behalf, if any, and the address to which any correspondence relating the application should be sent,
- The subject matter of the submission or observation, and
- The reasons, consideration and arguments on which the submission or observation is based in full (Article 217 of the Planning and Development Regulations 2001, as amended, refers)

Submissions/observations can also be made on the An Bord Pleanála website at the following address: <a href="https://online.pleanala.ie/en-ie/sid/observation">https://online.pleanala.ie/en-ie/sid/observation</a>. Any enquiries relating to the application process should be directed to the Strategic Infrastructure Development Section of An Bord Pleanála (Tel. 01-8588100).

A person may question the validity of any decision by the Board on a proposed road development by way of an application for judicial review under the Rules of the Superior Courts (and in particular Order 84 of the Rules of the Superior Courts contained in S.I. No. 15 of 1986 as amended) and in accordance with sections 50, 50A and 50B of the Planning and Development Act 2000 (as amended).

Practical information on the review mechanism can also be accessed under the heading: "Legal Notices - Judicial Review Notice" on An Bord Pleanála website www.pleanala.ie. This information is also available on the Citizens Information Service website www.citizensinformation.ie.

Signed:

Aidan Gallaghe

Head of Bus Connects Dublin Infrastructure,

**National Transport Authority** 

### SCHEDULE (EXTRACT) PART I

IAKII

Date of erection of site notice: 20/04/2023

**Lands Being Permanently Acquired** 

Number on map	Quantity, Description and		Owners or Reputed	Lessees or	Occupiers
deposited at NTA	situation of land		Owners	Reputed Lessees	
1067(1).1d	Area (Ha):	0.00035	Masonic Trust Company,	None	VARIOUS – SEE
	Area (m2):	3.5	19 Molesworth Street,		WEBSITE FOR
	Description:	House Garden	Dublin 2,		DETAILS
	County:	Dublin	D02HK50		
	Address:	Laneway between 59			
		& 57 Terenure Road			
		East, Dublin 6			

### SCHEDULE (EXTRACT) PART II

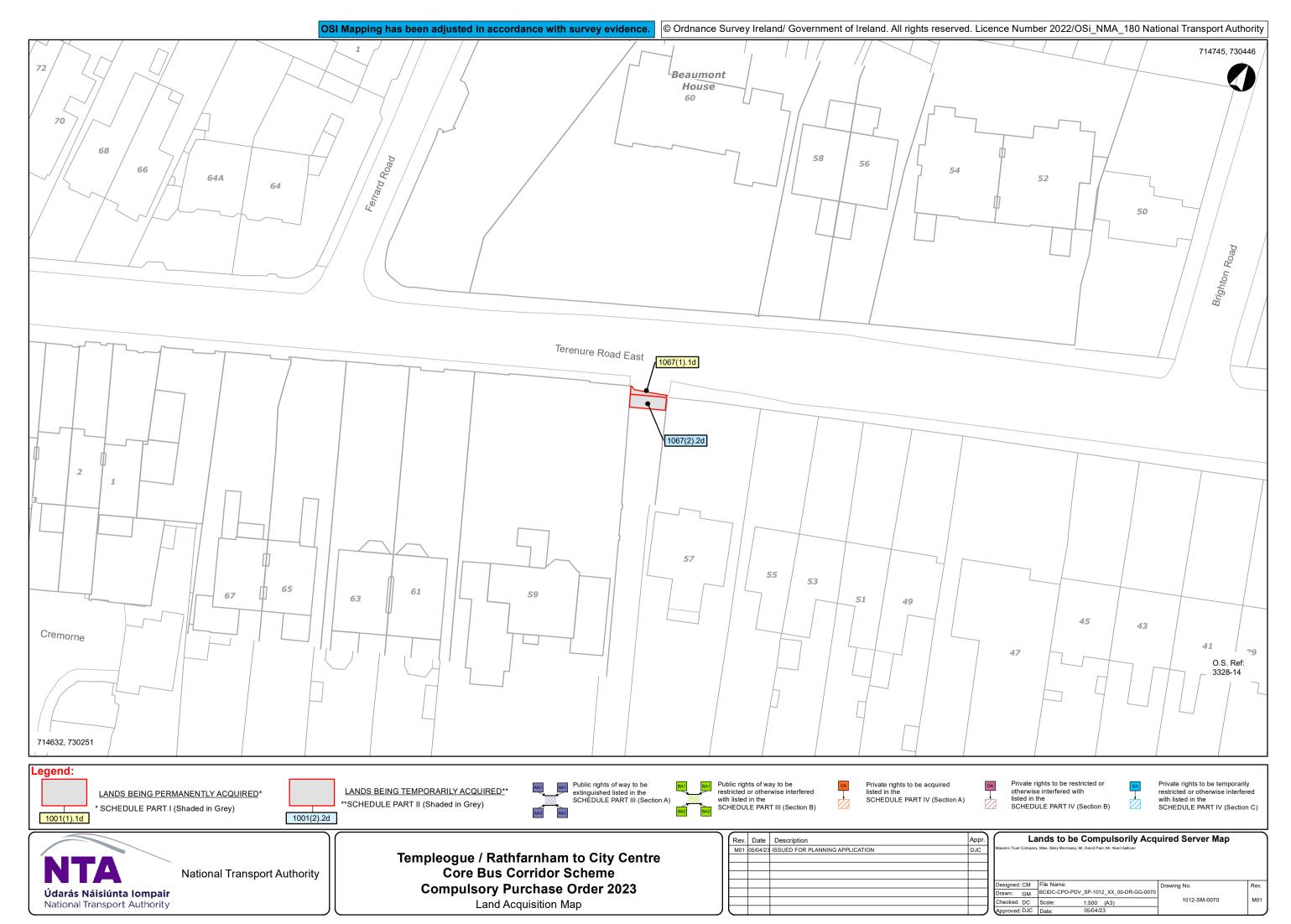
Number on map	Quantity, Description and		Owners or Reputed	Lessees or	Occupiers
deposited at	situation of land		Owners	Reputed Lessees	
NTA					
1067(2).2d	Area (Ha):	0.00115	Masonic Trust Company,	None	VARIOUS – SEE
	Area (m2):	11.5	19 Molesworth Street,		WEBSITE FOR
	Description:	House Garden	Dublin 2,		DETAILS
	County:	Dublin	D02HK50		
	Address:	Laneway between 59			
		& 57 Terenure Road			
		East, Dublin 6			

# SCHEDULE (EXTRACT) PART IV (SECTION A) Description of private rights to be acquired

Reference Number	Description	Owners or reputed owners of the Right to be Acquired
CE	All private rights within the area shaded orange and labelled 'CE' on the deposit	VARIOUS – SEE
	map reference 1012-DM-0007 associated with plot reference 1067(1).1d as	WEBSITE FOR DETAILS
	described in Part I of the Schedule.	

# SCHEDULE (EXTRACT) PART IV (SECTION C) Description of private rights to be restricted or otherwise interfered with

Reference Number	Description	Owners or reputed owners of the Right to be Acquired
EE	All private rights within the area shaded blue and labelled 'EE' on the deposit map reference 1012-DM-0007 associated with plot reference 1067(2).2d as	VARIOUS – SEE WEBSITE FOR DETAILS
	described in Part II of the Schedule.	











# TEMPLEOGUE / RATHFARNHAM TO CITY CENTRE CORE BUS CORRIDOR SCHEME COMPULSORY PURCHASE ORDER 2023 SITE NOTICE

NOTICE IS HEREBY GIVEN THAT THE NATIONAL TRANSPORT AUTHORITY HAS MADE:

## TEMPLEOGUE / RATHFARNHAM TO CITY CENTRE CORE BUS CORRIDOR SCHEME COMPULSORY PURCHASE ORDER 2023

WHICH IS BEING SUBMITTED TO AN BORD PLEANÁLA FOR CONFIRMATION

IF CONFIRMED, THIS ORDER WILL AUTHORISE THE NATIONAL TRANSPORT AUTHORITY TO ACQUIRE COMPULSORILY THE FOLLOWING LAND AS DESCRIBED IN PART I AND PART II OF THE SCHEDULE (SEE ACCOMPANYING EXTRACT) FOR THE PURPOSES OF CONSTRUCTION OF THE TEMPLEOGUE / RATHFARNHAM TO CITY CENTRE CORE BUS CORRIDOR SCHEME FOR THE PURPOSES OF FACILITATING PUBLIC TRANSPORT, AND TOGETHER WITH ALL ANCILLARY AND CONSEQUENTIAL WORKS ASSOCIATED THEREWITH.

A copy of the Order and of the maps referred to in it may be seen at:

National Transport Authority
Dún Scéine
Harcourt Lane
Dublin 2, D02 WT20

Opening Hours Monday to Friday 9:15 to 16:00 An Bord Pleanála, 64 Marlborough Street, Dublin 1, D01 V902

Opening Hours Monday to Friday 9:15 to 17:30

on working days between the times shown from Tuesday 25th of April to Tuesday 30th June 2023.

A copy of the Order and of the maps referred to in it are also available on the National Transport Authority website for the Templeogue / Rathfarnham to City Centre Core Bus Corridor Scheme at: www.templeoguerathfarnhamscheme.ie

Any objection to the Order should be made in writing to **An Bord Pleanála** (Strategic Infrastructure Division), 64 Marlborough Street, Dublin 1, D01 V902, so as to reach the said Board before 5.30pm on the 30<sup>th</sup> day of June 2023.

Additional information in relation to the Templeogue / Rathfarnham to City Centre Core Bus Corridor Scheme including a copy of the Environmental Impact Assessment Report (EIAR) and the Natura Impact Statement (NIS) are also available at the above location for inspection and/or purchase (in the case of the EIAR/NIS) and for inspection and downloading on the above mentioned website. Submissions may be made in writing to An Bord Pleanála in relation to (i) the likely effects on the environment of the proposed road development, if carried out, (ii) the implications of the proposed road development, if carried out, for proper planning and sustainable development in the area in which it is proposed to situate the proposed road development, and (iii) the likely significant effects of the proposed road development on European Sites between **Tuesday 25**th **April** and **Tuesday 30**th **June 2023**. Any submissions/observations must be accompanied by a fee of €50 (except for certain prescribed bodies) and must be received by the Board not later than 5.30 p.m. on the 30th June 2023.

Such submissions/observations must also include the following information:

- The name of the person making the submission or observation, the name of the person acting on his or her behalf, if any, and the address to which any correspondence relating the application should be sent,
- The subject matter of the submission or observation, and
- The reasons, consideration and arguments on which the submission or observation is based in full (Article 217 of the Planning and Development Regulations 2001, as amended, refers)

Submissions/observations can also be made on the An Bord Pleanála website at the following address: <a href="https://online.pleanala.ie/en-ie/sid/observation">https://online.pleanala.ie/en-ie/sid/observation</a>. Any enquiries relating to the application process should be directed to the Strategic Infrastructure Development Section of An Bord Pleanála (Tel. 01-8588100).

A person may question the validity of any decision by the Board on a proposed road development by way of an application for judicial review under the Rules of the Superior Courts (and in particular Order 84 of the Rules of the Superior Courts contained in S.I. No. 15 of 1986 as amended) and in accordance with sections 50, 50A and 50B of the Planning and Development Act 2000 (as amended).

Practical information on the review mechanism can also be accessed under the heading: "Legal Notices - Judicial Review Notice" on An Bord Pleanála website www.pleanala.ie. This information is also available on the Citizens Information Service website www.citizensinformation.ie.

Date of erection of site notice: 20/04/2023

Signed:

Aidan Gallagher

Head of Bus Connects Dublin Infrastructure,

National Transport Authority

#### SCHEDULE (EXTRACT)

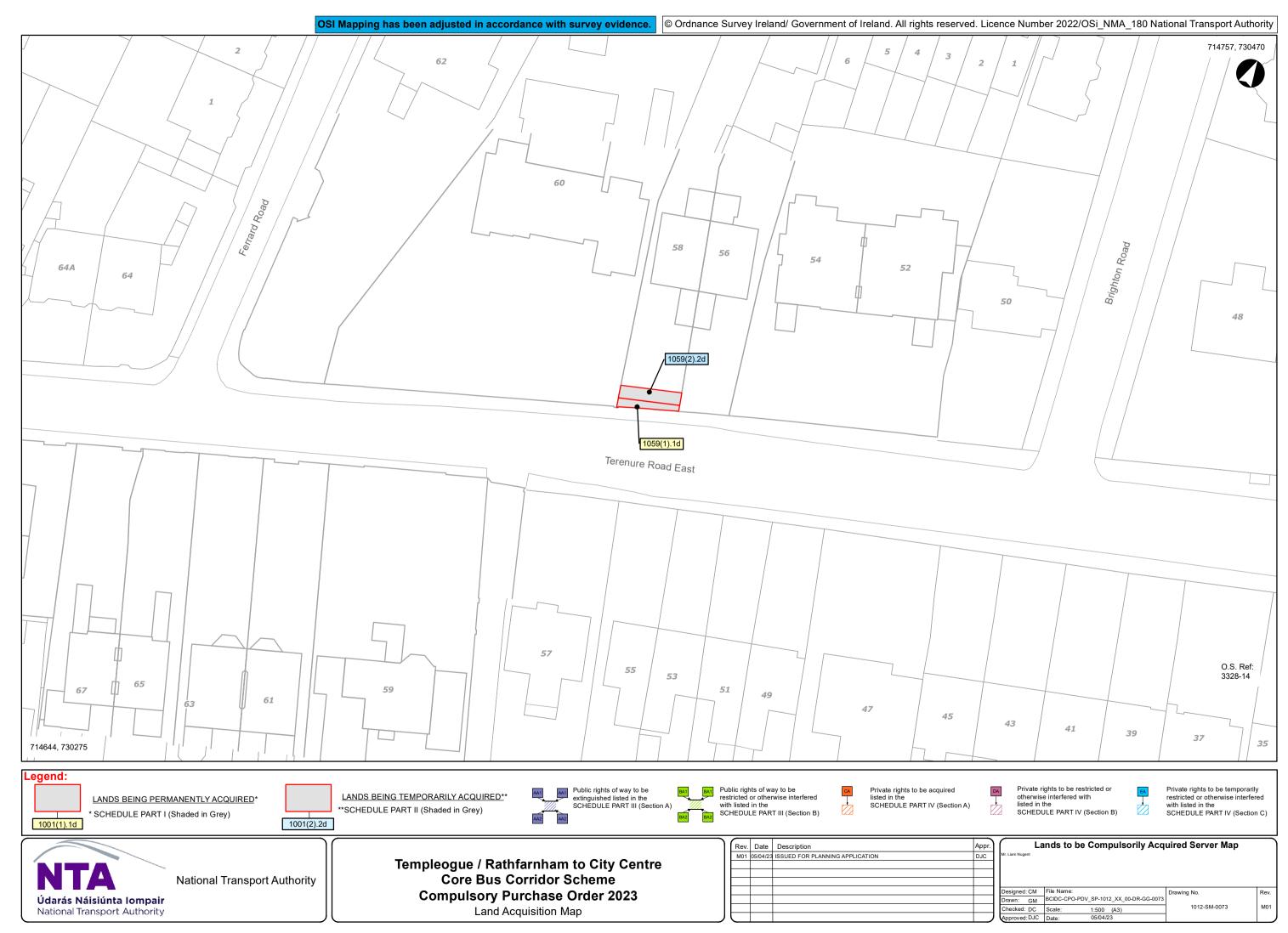
#### PART I

**Lands Being Permanently Acquired** 

Number on map	Quantity, Description and		Owners or Reputed	Lessees or Reputed	Occupiers
deposited at	situation of land		Owners	Lessees	
NTA					
1059(1).1d	Area (Ha):	0.00108	Mr. Liam Nugent,	None	VARIOUS – SEE
	Area (m2):	10.8	58 Terenure Road East,		WEBSITE FOR
	Description:	House Garden	Terenure,		DETAILS
	County:	Dublin	Dublin 6		
	Address:	Brookline, 58			
		Terenure Road East,			
		Dublin 6			

#### SCHEDULE (EXTRACT) PART II

Number on map	Quantity, Description and		Owners or Reputed	Lessees or Reputed	Occupiers
deposited at	situ	ation of land	Owners	Lessees	
NTA					
1059(2).2d	Area (Ha):	0.00191	Mr. Liam Nugent,	None	VARIOUS – SEE
	Area (m2):	19.1	58 Terenure Road East,		WEBSITE FOR
	Description:	House Garden	Terenure,		DETAILS
	County:	Dublin	Dublin 6		
	Address:	Brookline, 58			
		Terenure Road East,			
		Dublin 6			









Project Ireland
2040

# TEMPLEOGUE / RATHFARNHAM TO CITY CENTRE CORE BUS CORRIDOR SCHEME COMPULSORY PURCHASE ORDER 2023 SITE NOTICE

NOTICE IS HEREBY GIVEN THAT THE NATIONAL TRANSPORT AUTHORITY HAS MADE:

## TEMPLEOGUE / RATHFARNHAM TO CITY CENTRE CORE BUS CORRIDOR SCHEME COMPULSORY PURCHASE ORDER 2023

WHICH IS BEING SUBMITTED TO AN BORD PLEANÁLA FOR CONFIRMATION

IF CONFIRMED, THIS ORDER WILL AUTHORISE THE NATIONAL TRANSPORT AUTHORITY TO ACQUIRE COMPULSORILY THE FOLLOWING LAND AS DESCRIBED IN PART I AND PART II OF THE SCHEDULE (SEE ACCOMPANYING EXTRACT) FOR THE PURPOSES OF CONSTRUCTION OF THE TEMPLEOGUE / RATHFARNHAM TO CITY CENTRE CORE BUS CORRIDOR SCHEME FOR THE PURPOSES OF FACILITATING PUBLIC TRANSPORT, AND TOGETHER WITH ALL ANCILLARY AND CONSEQUENTIAL WORKS ASSOCIATED THEREWITH.

A copy of the Order and of the maps referred to in it may be seen at:

National Transport Authority
Dún Scéine
Harcourt Lane
Dublin 2, D02 WT20

Opening Hours Monday to Friday 9:15 to 16:00 An Bord Pleanála, 64 Marlborough Street, Dublin 1, D01 V902

Opening Hours Monday to Friday 9:15 to 17:30

on working days between the times shown from Tuesday 25th of April to Tuesday 30th June 2023.

A copy of the Order and of the maps referred to in it are also available on the National Transport Authority website for the Templeogue / Rathfarnham to City Centre Core Bus Corridor Scheme at: www.templeoguerathfarnhamscheme.ie

Any objection to the Order should be made in writing to **An Bord Pleanála** (Strategic Infrastructure Division), 64 Marlborough Street, Dublin 1, D01 V902, so as to reach the said Board before 5.30pm on the 30<sup>th</sup> day of June 2023.

Additional information in relation to the Templeogue / Rathfarnham to City Centre Core Bus Corridor Scheme including a copy of the Environmental Impact Assessment Report (EIAR) and the Natura Impact Statement (NIS) are also available at the above location for inspection and/or purchase (in the case of the EIAR/NIS) and for inspection and downloading on the above mentioned website. Submissions may be made in writing to An Bord Pleanála in relation to (i) the likely effects on the environment of the proposed road development, if carried out, (ii) the implications of the proposed road development, if carried out, for proper planning and sustainable development in the area in which it is proposed to situate the proposed road development, and (iii) the likely significant effects of the proposed road development on European Sites between **Tuesday 25**th **April** and **Tuesday 30**th **June 2023**. Any submissions/observations must be accompanied by a fee of €50 (except for certain prescribed bodies) and must be received by the Board not later than 5.30 p.m. on the 30th June 2023.

Such submissions/observations must also include the following information:

- The name of the person making the submission or observation, the name of the person acting on his or her behalf, if any, and the address to which any correspondence relating the application should be sent,
- The subject matter of the submission or observation, and
- The reasons, consideration and arguments on which the submission or observation is based in full (Article 217 of the Planning and Development Regulations 2001, as amended, refers)

Submissions/observations can also be made on the An Bord Pleanála website at the following address: <a href="https://online.pleanala.ie/en-ie/sid/observation">https://online.pleanala.ie/en-ie/sid/observation</a>. Any enquiries relating to the application process should be directed to the Strategic Infrastructure Development Section of An Bord Pleanála (Tel. 01-8588100).

A person may question the validity of any decision by the Board on a proposed road development by way of an application for judicial review under the Rules of the Superior Courts (and in particular Order 84 of the Rules of the Superior Courts contained in S.I. No. 15 of 1986 as amended) and in accordance with sections 50, 50A and 50B of the Planning and Development Act 2000 (as amended).

Practical information on the review mechanism can also be accessed under the heading: "Legal Notices - Judicial Review Notice" on An Bord Pleanála website www.pleanala.ie. This information is also available on the Citizens Information Service website www.citizensinformation.ie.

Date of erection of site notice: 20/04/2023

Signed:

Aidan Gallagher

Head of Bus Connects Dublin Infrastructure,

National Transport Authority

#### SCHEDULE (EXTRACT)

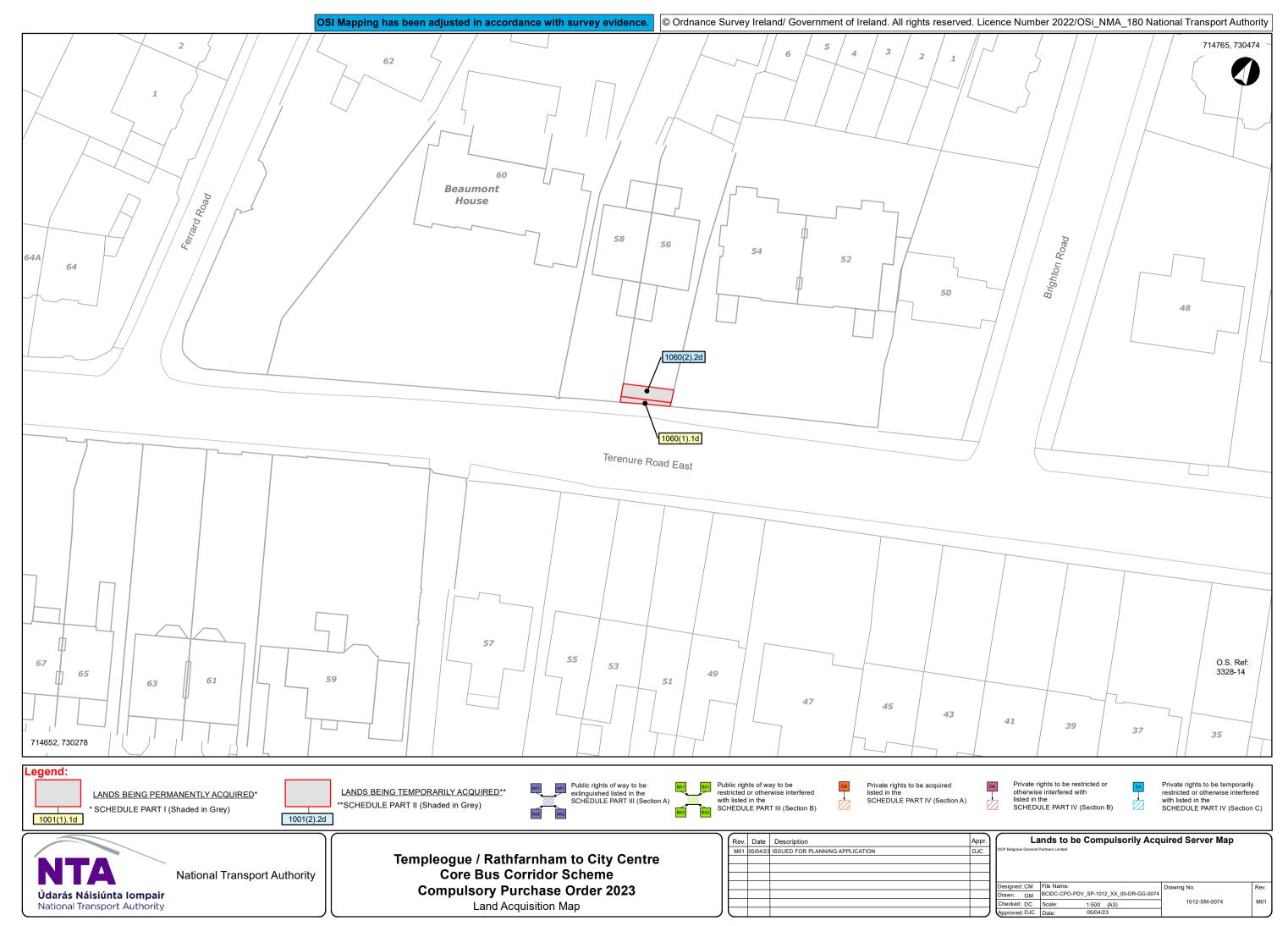
#### PART I

**Lands Being Permanently Acquired** 

Number on map deposited at	Quantity, Description and situation of land		Owners or Reputed Owners	Lessees or Reputed Lessees	Occupiers
NTA					
1060(1).1d	Area (Ha):	0.00059	OCP Belgrave General	None	VARIOUS – SEE
	Area (m2):	5.9	Partners Limited,		WEBSITE FOR
	Description:	House Garden	Trinity House,		DETAILS
	County:	Dublin	Charlston Road,		
	Address:	56 Terenure Road	Ranelagh,		
		East, Dublin 6	Dublin 6,		
			D06 C8X4		

## SCHEDULE (EXTRACT) PART II

Number on map deposited at NTA		y, Description and nation of land	Owners or Reputed Owners	Lessees or Reputed Lessees	Occupiers
1060(2).2d	Area (Ha):	0.00158	OCP Belgrave General	None	VARIOUS – SEE
	Area (m2):	15.8	Partners Limited,		WEBSITE FOR
	Description:	House Garden	Trinity House,		DETAILS
	County:	Dublin	Charlston Road,		
	Address:	56 Terenure Road	Ranelagh,		
		East, Dublin 6	Dublin 6,		
			D06 C8X4		









# TEMPLEOGUE / RATHFARNHAM TO CITY CENTRE CORE BUS CORRIDOR SCHEME COMPULSORY PURCHASE ORDER 2023 SITE NOTICE

NOTICE IS HEREBY GIVEN THAT THE NATIONAL TRANSPORT AUTHORITY HAS MADE:

## TEMPLEOGUE / RATHFARNHAM TO CITY CENTRE CORE BUS CORRIDOR SCHEME COMPULSORY PURCHASE ORDER 2023

WHICH IS BEING SUBMITTED TO AN BORD PLEANÁLA FOR CONFIRMATION

IF CONFIRMED, THIS ORDER WILL AUTHORISE THE NATIONAL TRANSPORT AUTHORITY TO ACQUIRE COMPULSORILY THE FOLLOWING LAND AS DESCRIBED IN PART I AND PART II OF THE SCHEDULE (SEE ACCOMPANYING EXTRACT) FOR THE PURPOSES OF CONSTRUCTION OF THE TEMPLEOGUE / RATHFARNHAM TO CITY CENTRE CORE BUS CORRIDOR SCHEME FOR THE PURPOSES OF FACILITATING PUBLIC TRANSPORT, AND TOGETHER WITH ALL ANCILLARY AND CONSEQUENTIAL WORKS ASSOCIATED THEREWITH.

A copy of the Order and of the maps referred to in it may be seen at:

National Transport Authority
Dún Scéine
Harcourt Lane
Dublin 2, D02 WT20

Opening Hours Monday to Friday 9:15 to 16:00 An Bord Pleanála, 64 Marlborough Street, Dublin 1, D01 V902

Opening Hours Monday to Friday 9:15 to 17:30

on working days between the times shown from Tuesday 25th of April to Tuesday 30th June 2023.

A copy of the Order and of the maps referred to in it are also available on the National Transport Authority website for the Templeogue / Rathfarnham to City Centre Core Bus Corridor Scheme at: www.templeoguerathfarnhamscheme.ie

Any objection to the Order should be made in writing to **An Bord Pleanála** (Strategic Infrastructure Division), 64 Marlborough Street, Dublin 1, D01 V902, so as to reach the said Board before 5.30pm on the 30<sup>th</sup> day of June 2023.

Additional information in relation to the Templeogue / Rathfarnham to City Centre Core Bus Corridor Scheme including a copy of the Environmental Impact Assessment Report (EIAR) and the Natura Impact Statement (NIS) are also available at the above location for inspection and/or purchase (in the case of the EIAR/NIS) and for inspection and downloading on the above mentioned website. Submissions may be made in writing to An Bord Pleanála in relation to (i) the likely effects on the environment of the proposed road development, if carried out, (ii) the implications of the proposed road development, if carried out, for proper planning and sustainable development in the area in which it is proposed to situate the proposed road development, and (iii) the likely significant effects of the proposed road development on European Sites between **Tuesday 25**th **April** and **Tuesday 30**th **June 2023**. Any submissions/observations must be accompanied by a fee of €50 (except for certain prescribed bodies) and must be received by the Board not later than 5.30 p.m. on the 30th June 2023.

Such submissions/observations must also include the following information:

- The name of the person making the submission or observation, the name of the person acting on his or her behalf, if any, and the address to which any correspondence relating the application should be sent,
- The subject matter of the submission or observation, and
- The reasons, consideration and arguments on which the submission or observation is based in full (Article 217 of the Planning and Development Regulations 2001, as amended, refers)

Submissions/observations can also be made on the An Bord Pleanála website at the following address: <a href="https://online.pleanala.ie/en-ie/sid/observation">https://online.pleanala.ie/en-ie/sid/observation</a>. Any enquiries relating to the application process should be directed to the Strategic Infrastructure Development Section of An Bord Pleanála (Tel. 01-8588100).

A person may question the validity of any decision by the Board on a proposed road development by way of an application for judicial review under the Rules of the Superior Courts (and in particular Order 84 of the Rules of the Superior Courts contained in S.I. No. 15 of 1986 as amended) and in accordance with sections 50, 50A and 50B of the Planning and Development Act 2000 (as amended).

Practical information on the review mechanism can also be accessed under the heading: "Legal Notices - Judicial Review Notice" on An Bord Pleanála website www.pleanala.ie. This information is also available on the Citizens Information Service website www.citizensinformation.ie.

Date of erection of site notice: 20/04/2023

Signed:

Aidan Gallagher

Head of Bus Connects Dublin Infrastructure,

National Transport Authority

#### SCHEDULE (EXTRACT)

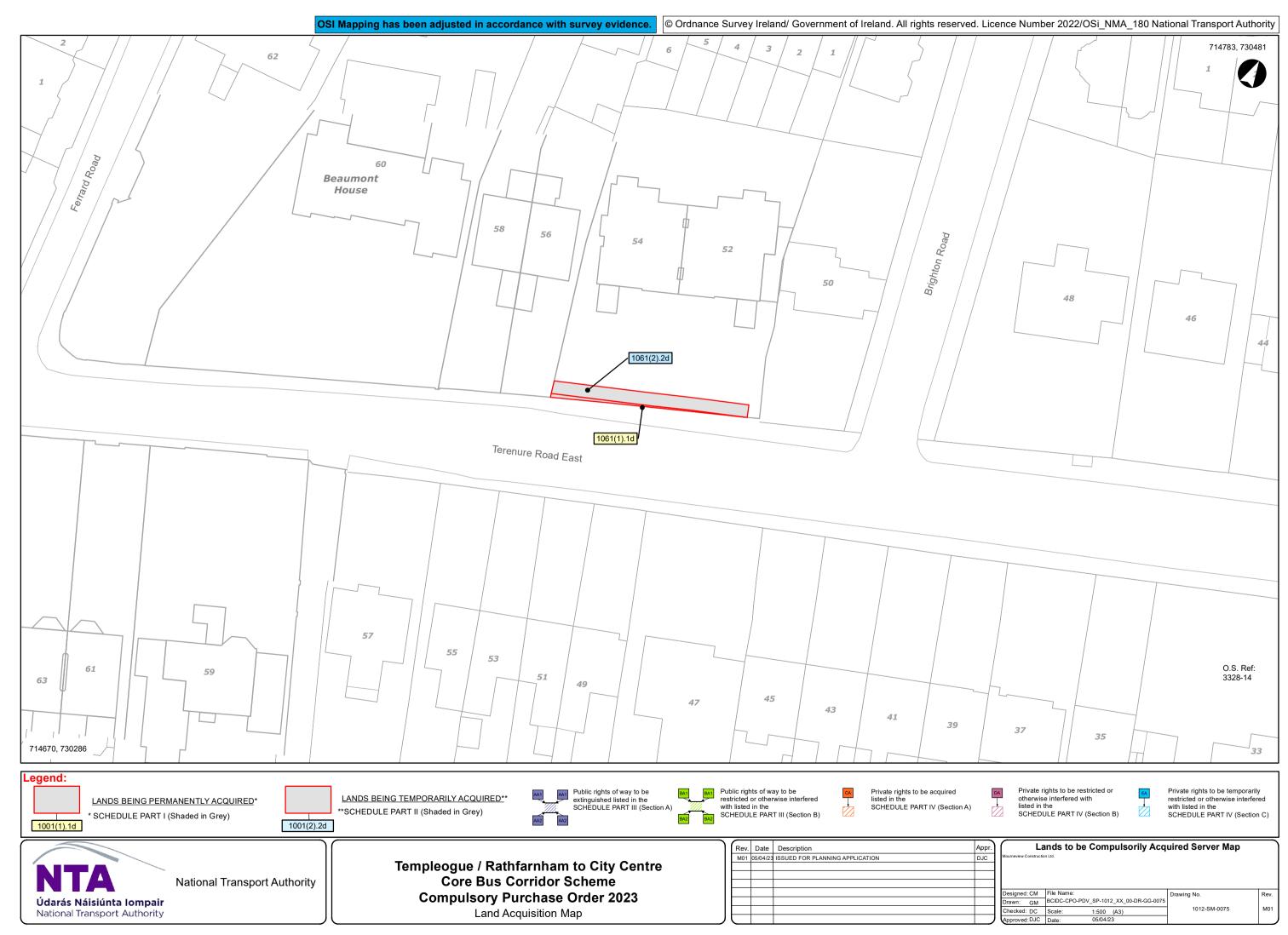
#### PART I

**Lands Being Permanently Acquired** 

Number on map deposited at NTA		y, Description and nation of land	Owners or Reputed Owners	Lessees or Reputed Lessees	Occupiers
1061(1).1d	Area (Ha):	0.00079	Mourneview Construction	None	VARIOUS - SEE
	Area (m2):	7.9	Ltd.,		WEBSITE FOR
	Description:	House Garden	105 Ranelagh,		DETAILS
	County:	Dublin	Dublin 6,		
	Address:	Triest House, 54	D06 K886		
		Terenure Road East,			
		Dublin 6			

#### SCHEDULE (EXTRACT) PART II

Number on map	Quantity, Description and		Owners or Reputed	Lessees or Reputed	Occupiers
deposited at	situ	ation of land	Owners	Lessees	
NTA					
1061(2).2d	Area (Ha):	0.00611	Mourneview Construction	None	VARIOUS - SEE
	Area (m2):	61.1	Ltd.,		WEBSITE FOR
	Description:	House Garden	105 Ranelagh,		DETAILS
	County:	Dublin	Dublin 6,		
	Address:	Triest House, 54	D06 K886		
		Terenure Road East,			
		Dublin 6			











# NOTICE OF RESTRICTION OF OR INTERFERENCE WITH EXISTING PUBLIC RIGHT OF WAY

#### SITE NOTICE

NOTICE IS HEREBY GIVEN THAT THE NATIONAL TRANSPORT AUTHORITY HAS MADE:

# TEMPLEOGUE / RATHFARNHAM TO CITY CENTRE CORE BUS CORRIDOR SCHEME COMPULSORY PURCHASE ORDER 2023

WHICH IS BEING SUBMITTED TO AN BORD PLEANÁLA FOR CONFIRMATION

IF CONFIRMED, THIS ORDER WILL AUTHORISE THE NATIONAL TRANSPORT AUTHORITY TO RESTRICT OR OTHERWISE INTERFERE WITH THE FOLLOWING PUBLIC RIGHT OF WAY AS DESCRIBED IN PART III (SECTION B) OF THE SCHEDULE (EXTRACT BELOW).

## SCHEDULE (EXTRACT) PART III (Section B)

Reference on the deposited map at the nominated office locations or NTA website	Description of public rights of way to be restricted or otherwise interfered with
BA	All rights of vehicular traffic (including pedal cycles and other bicycles) in a westbound direction (from Highfield Road to Rathgar Road) over that section of the public right of way at the loading area/slip lane at the junction of Highfield Road and Rathgar Road in the County of Dublin and between the lines BA1 and BA2, shown coloured green on the deposit map reference 1012-DM-0008.

A copy of the Order and of the maps referred to in it are also available on the National Transport Authority website for the Templeogue / Rathfarnham to City Centre Core Bus Corridor Scheme at: www.templeoguerathfarnhamscheme.ie

Any objection to the order should be made in writing to An Bord Pleanála (Strategic Infrastructure Division), 64 Marlborough Street, Dublin 1, D01 V902, so as to reach the said Board before 5.30pm on the 30<sup>th</sup> day of June 2023.

Additional information in relation to the Templeogue / Rathfarnham to City Centre Core Bus Corridor Scheme including a copy of the Environmental Impact Assessment Report (EIAR) and the Natura Impact Statement (NIS) are also available at the above location for inspection and/or purchase (in the case of the EIAR/NIS) and for inspection and downloading on the above mentioned website. Submissions/observations may be made in writing to An Bord Pleanála in relation to (i) the likely effects on the environment of the proposed road development, if carried out, (ii) the implications of the proposed road development, if carried out, for proper planning and sustainable development in the area in which it is proposed to situate the proposed road development, and (iii) the likely significant effects of the proposed road development on a European site between **Tuesday 25**th **April** and **Tuesday 30**th **June 2023.** 

Any submissions/observations must be accompanied by a fee of €50 (except for certain prescribed bodies) and must be received by the Board not later than 5.30 p.m. on the 30<sup>th</sup> June 2023.

Such submissions/observations must also include the following information:

- The name of the person making the submission or observation, the name of the person acting on his or her behalf, if any, and the address to which any correspondence relating the application should be sent,
- The subject matter of the submission or observation, and
- The reasons, consideration and arguments on which the submission or observation is based in full (Article 217 of the Planning and Development Regulations 2001, as amended, refers)

Submissions/observations can also be made on the An Bord Pleanála website at the following address: <a href="https://online.pleanala.ie/en-ie/sid/observations">https://online.pleanala.ie/en-ie/sid/observations</a>. Any enquiries relating to the application process should be directed to the Strategic Infrastructure Development Section of An Bord Pleanála (Tel. 01-8588100).

A person may question the validity of any decision by the Board on a proposed road development by way of an application for judicial review under the Rules of the Superior Courts (and in particular Order 84 of the Rules of the Superior Courts contained in S.I. No. 15 of 1986 as amended) and in accordance with sections 50, 50A and 50B of the Planning and Development Act 2000 (as amended).

Practical information on the review mechanism can also be accessed under the heading: "Legal Notices - Judicial Review Notice" on An Bord Pleanála website www.pleanala.ie. This information is also available on the Citizens Information Service website <a href="https://www.citizensinformation.ie">www.citizensinformation.ie</a>.

Signed:

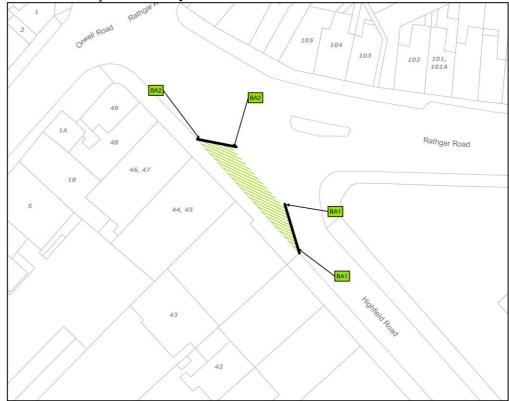
Hida Sally

**Date of erection of site notice:** 20/04/2023

Aidan Gallagher

Head of Bus Connects Dublin Infrastructure,

National Transport Authority



BA1 BA1 BA2 BA2

Public rights of way to be restricted or otherwise interfered with listed in the SCHEDULE PART III (Section B)









# NOTICE OF RESTRICTION OF OR INTERFERENCE WITH EXISTING PUBLIC RIGHT OF WAY

#### SITE NOTICE

NOTICE IS HEREBY GIVEN THAT THE NATIONAL TRANSPORT AUTHORITY HAS MADE:

# TEMPLEOGUE / RATHFARNHAM TO CITY CENTRE CORE BUS CORRIDOR SCHEME COMPULSORY PURCHASE ORDER 2023

WHICH IS BEING SUBMITTED TO AN BORD PLEANÁLA FOR CONFIRMATION

IF CONFIRMED, THIS ORDER WILL AUTHORISE THE NATIONAL TRANSPORT AUTHORITY TO RESTRICT OR OTHERWISE INTERFERE WITH THE FOLLOWING PUBLIC RIGHT OF WAY AS DESCRIBED IN PART III (SECTION B) OF THE SCHEDULE (EXTRACT BELOW).

# SCHEDULE (EXTRACT) PART III (Section B)

	( )
Reference on the deposited	Description of public rights of way to be restricted or otherwise
map at the nominated office	interfered with
locations or NTA website	
BB	All rights of vehicular traffic (except pedal cycles and other bicycles) in a westbound direction (from Rathmines Road Lower to Williams Park) over that section of the public right of way on Williams Park at the junction with
	Rathmines Road Lower in the County of Dublin and between the lines BB1 and BB2, shown coloured green on the deposit map reference 1012-DM-0009.

A copy of the Order and of the maps referred to in it are also available on the National Transport Authority website for the Templeogue / Rathfarnham to City Centre Core Bus Corridor Scheme at: <a href="https://www.templeoguerathfarnhamscheme.ie">www.templeoguerathfarnhamscheme.ie</a>

Any objection to the order should be made in writing to An Bord Pleanála (Strategic Infrastructure Division), 64 Marlborough Street, Dublin 1, D01 V902, so as to reach the said Board before 5.30pm on the 30<sup>th</sup> day of June 2023.

Additional information in relation to the Templeogue / Rathfarnham to City Centre Core Bus Corridor Scheme including a copy of the Environmental Impact Assessment Report (EIAR) and the Natura Impact Statement (NIS) are also available at the above location for inspection and/or purchase (in the case of the EIAR/NIS) and for inspection and downloading on the above mentioned website. Submissions/observations may be made in writing to An Bord Pleanála in relation to (i) the likely effects on the environment of the proposed road development, if carried out, (ii) the implications of the proposed road development, if carried out, for proper planning and sustainable development in the area in which it is proposed to situate the proposed road development, and (iii) the likely significant effects of the proposed road development on a European site between **Tuesday 25<sup>th</sup> April** and **Tuesday 30<sup>th</sup> June 2023.** 

Any submissions/observations must be accompanied by a fee of €50 (except for certain prescribed bodies) and must be received by the Board not later than 5.30 p.m. on the 30<sup>th</sup> June 2023.

Such submissions/observations must also include the following information:

- The name of the person making the submission or observation, the name of the person acting on his or her behalf, if any, and the address to which any correspondence relating the application should be sent,
- The subject matter of the submission or observation, and
- The reasons, consideration and arguments on which the submission or observation is based in full (Article 217 of the Planning and Development Regulations 2001, as amended, refers)

Submissions/observations can also be made on the An Bord Pleanála website at the following address: <a href="https://online.pleanala.ie/en-ie/sid/observations">https://online.pleanala.ie/en-ie/sid/observations</a>. Any enquiries relating to the application process should be directed to the Strategic Infrastructure Development Section of An Bord Pleanála (Tel. 01-8588100).

A person may question the validity of any decision by the Board on a proposed road development by way of an application for judicial review under the Rules of the Superior Courts (and in particular Order 84 of the Rules of the Superior Courts contained in S.I. No. 15 of 1986 as amended) and in accordance with sections 50, 50A and 50B of the Planning and Development Act 2000 (as amended).

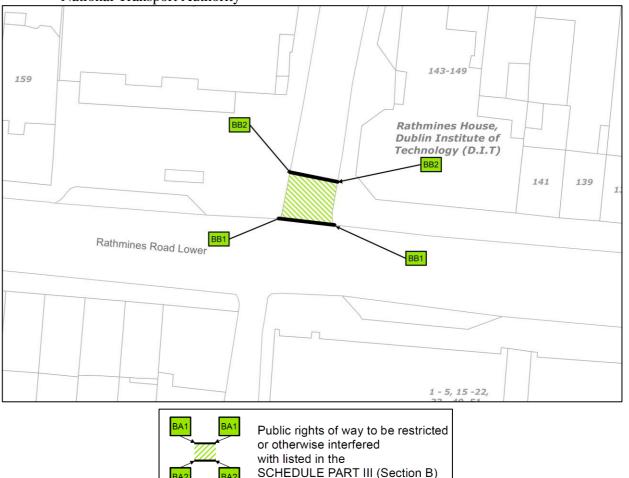
Practical information on the review mechanism can also be accessed under the heading: "Legal Notices - Judicial Review Notice" on An Bord Pleanála website www.pleanala.ie. This information is also available on the Citizens Information Service website <a href="https://www.citizensinformation.ie">www.citizensinformation.ie</a>.

Signed: Date of erection of site notice: 20/04/2023

Aidan Gallagher

Head of Bus Connects Dublin Infrastructure,

National Transport Authority









# TEMPLEOGUE / RATHFARNHAM TO CITY CENTRE CORE BUS CORRIDOR SCHEME COMPULSORY PURCHASE ORDER 2023 SITE NOTICE

NOTICE IS HEREBY GIVEN THAT THE NATIONAL TRANSPORT AUTHORITY HAS MADE:

# TEMPLEOGUE / RATHFARNHAM TO CITY CENTRE CORE BUS CORRIDOR SCHEME COMPULSORY PURCHASE ORDER 2023

WHICH IS BEING SUBMITTED TO AN BORD PLEANÁLA FOR CONFIRMATION

IF CONFIRMED, THIS ORDER WILL AUTHORISE THE NATIONAL TRANSPORT AUTHORITY TO ACQUIRE COMPULSORILY THE FOLLOWING LAND AS DESCRIBED IN PART II OF THE SCHEDULE (SEE ACCOMPANYING EXTRACT) FOR THE PURPOSES OF CONSTRUCTION OF THE TEMPLEOGUE / RATHFARNHAM TO CITY CENTRE CORE BUS CORRIDOR SCHEME FOR THE PURPOSES OF FACILITATING PUBLIC TRANSPORT, AND TOGETHER WITH ALL ANCILLARY AND CONSEQUENTIAL WORKS ASSOCIATED THEREWITH.

A copy of the Order and of the maps referred to in it may be seen at:

National Transport Authority
Dún Scéine
Harcourt Lane
Dublin 2, D02 WT20

Opening Hours Monday to Friday 9:15 to 16:00 An Bord Pleanála, 64 Marlborough Street, Dublin 1, D01 V902

Opening Hours Monday to Friday 9:15 to 17:30

on working days between the times shown from Tuesday 25th of April to Tuesday 30th June 2023.

A copy of the Order and of the maps referred to in it are also available on the National Transport Authority website for the Templeogue / Rathfarnham to City Centre Core Bus Corridor Scheme at: <a href="https://www.templeoguerathfarnhamscheme.ie">www.templeoguerathfarnhamscheme.ie</a>

Any objection to the Order should be made in writing to An Bord Pleanála (Strategic Infrastructure Division), 64 Marlborough Street, Dublin 1, D01 V902, so as to reach the said Board before 5.30pm on the 30<sup>th</sup> day of June 2023.

Additional information in relation to the Templeogue / Rathfarnham to City Centre Core Bus Corridor Scheme including a copy of the Environmental Impact Assessment Report (EIAR) and the Natura Impact Statement (NIS) are also available at the above location for inspection and/or purchase (in the case of the EIAR/NIS) and for inspection and downloading on the above mentioned website. Submissions may be made in writing to An Bord Pleanála in relation to (i) the likely effects on the environment of the proposed road development, if carried out, (ii) the implications of the proposed road development, if carried out, for proper planning and sustainable development in the area in which it is proposed to situate the proposed road development, and (iii) the likely significant effects of the proposed road development on European Sites between **Tuesday 25**th **April** and **Tuesday 30**th **June 2023**. Any submissions/observations must be accompanied by a fee of €50 (except for certain prescribed bodies) and must be received by the Board not later than 5.30 p.m. on the 30th June 2023.

Such submissions/observations must also include the following information:

- The name of the person making the submission or observation, the name of the person acting on his or her behalf, if any, and the address to which any correspondence relating the application should be sent,
- The subject matter of the submission or observation, and
- The reasons, consideration and arguments on which the submission or observation is based in full (Article 217 of the Planning and Development Regulations 2001, as amended, refers)

Submissions/observations can also be made on the An Bord Pleanála website at the following address: <a href="https://online.pleanala.ie/en-ie/sid/observation">https://online.pleanala.ie/en-ie/sid/observation</a>. Any enquiries relating to the application process should be directed to the Strategic Infrastructure Development Section of An Bord Pleanála (Tel. 01-8588100).

A person may question the validity of any decision by the Board on a proposed road development by way of an application for judicial review under the Rules of the Superior Courts (and in particular Order 84 of the Rules of the Superior Courts contained in S.I. No. 15 of 1986 as amended) and in accordance with sections 50, 50A and 50B of the Planning and Development Act 2000 (as amended).

Practical information on the review mechanism can also be accessed under the heading: "Legal Notices - Judicial Review Notice" on An Bord Pleanála website www.pleanala.ie. This information is also available on the Citizens Information Service website www.citizensinformation.ie.

Date of erection of site notice: 20/04/2023

Signed:

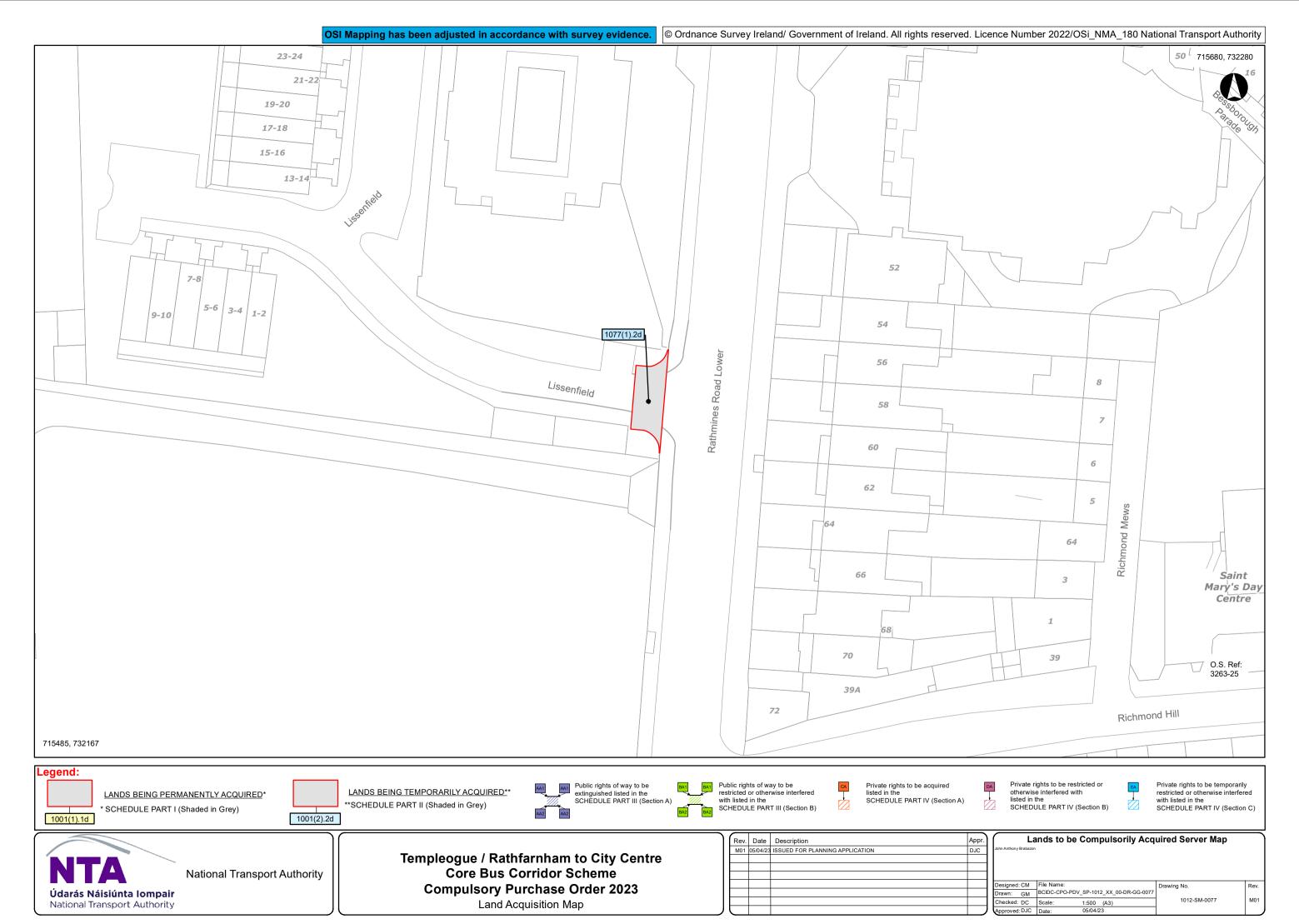
Aidan Gallagher

Head of Bus Connects Dublin Infrastructure,

**National Transport Authority** 

# SCHEDULE (EXTRACT) PART II

Number on map	Quantity, Description and situation		Owners or Reputed	Lessees or Reputed	Occupiers
deposited at	of land		Owners	Lessees	
NTA					
1077(1).2d	Area (Ha):	0.00550	John Anthony	Lissonfield	VARIOUS - SEE
	Area (m2):	55.0	Brabazon,	Management	WEBSITE FOR
	Description:	House Garden	Kilruddery House,	Company CLG,	DETAILS
	County:	Dublin	Bray,	c/o Wise Property	
	Address:	Entrance to	Co. Wicklow	Management,	
		Lissenfield,		Unit 1,	
		Rathmines Road		Aspen Court,	
		Lower, Dublin 6		Bray Road,	
				Dublin 18,	
				D18X6P9	











# NOTICE OF RESTRICTION OF OR INTERFERENCE WITH EXISTING PUBLIC RIGHT OF WAY

#### SITE NOTICE

NOTICE IS HEREBY GIVEN THAT THE NATIONAL TRANSPORT AUTHORITY HAS MADE:

# TEMPLEOGUE / RATHFARNHAM TO CITY CENTRE CORE BUS CORRIDOR SCHEME COMPULSORY PURCHASE ORDER 2023

WHICH IS BEING SUBMITTED TO AN BORD PLEANÁLA FOR CONFIRMATION

IF CONFIRMED, THIS ORDER WILL AUTHORISE THE NATIONAL TRANSPORT AUTHORITY TO RESTRICT OR OTHERWISE INTERFERE WITH THE FOLLOWING PUBLIC RIGHT OF WAY AS DESCRIBED IN PART III (SECTION B) OF THE SCHEDULE (EXTRACT BELOW).

# SCHEDULE (EXTRACT) PART III (Section B)

Reference on the deposited	Description of public rights of way to be restricted or otherwise			
map at the nominated office	interfered with			
locations or NTA website				
BC	All rights of vehicular traffic (except pedal cycles and other bicycles) over			
	that section of the public right of way on Mountpleasant Avenue Lower at			
	the junction with Richmond Hill in the County of Dublin and between the			
	lines BC1 and BC2, shown coloured green on the deposit map reference			
	1012-DM-0010.			

A copy of the Order and of the maps referred to in it are also available on the National Transport Authority website for the Templeogue / Rathfarnham to City Centre Core Bus Corridor Scheme at: www.templeoguerathfarnhamscheme.ie

Any objection to the order should be made in writing to An Bord Pleanála (Strategic Infrastructure Division), 64 Marlborough Street, Dublin 1, D01 V902, so as to reach the said Board before 5.30pm on the 30<sup>th</sup> day of June 2023.

Additional information in relation to the Templeogue / Rathfarnham to City Centre Core Bus Corridor Scheme including a copy of the Environmental Impact Assessment Report (EIAR) and the Natura Impact Statement (NIS) are also available at the above location for inspection and/or purchase (in the case of the EIAR/NIS) and for inspection and downloading on the above mentioned website. Submissions/observations may be made in writing to An Bord Pleanála in relation to (i) the likely effects on the environment of the proposed road development, if carried out, (ii) the implications of the proposed road development, if carried out, for proper planning and sustainable development in the area in which it is proposed to situate the proposed road development, and (iii) the likely significant effects of the proposed road development on a European site between **Tuesday 25<sup>th</sup> April** and **Tuesday 30<sup>th</sup> June 2023.** 

Any submissions/observations must be accompanied by a fee of €50 (except for certain prescribed bodies) and must be received by the Board not later than 5.30 p.m. on the 30<sup>th</sup> June 2023.

Such submissions/observations must also include the following information:

- The name of the person making the submission or observation, the name of the person acting on his or her behalf, if any, and the address to which any correspondence relating the application should be sent,
- The subject matter of the submission or observation, and
- The reasons, consideration and arguments on which the submission or observation is based in full (Article 217 of the Planning and Development Regulations 2001, as amended, refers)

Submissions/observations can also be made on the An Bord Pleanála website at the following address: <a href="https://online.pleanala.ie/en-ie/sid/observations">https://online.pleanala.ie/en-ie/sid/observations</a>. Any enquiries relating to the application process should be directed to the Strategic Infrastructure Development Section of An Bord Pleanála (Tel. 01-8588100).

A person may question the validity of any decision by the Board on a proposed road development by way of an application for judicial review under the Rules of the Superior Courts (and in particular Order 84 of the Rules of the Superior Courts contained in S.I. No. 15 of 1986 as amended) and in accordance with sections 50, 50A and 50B of the Planning and Development Act 2000 (as amended).

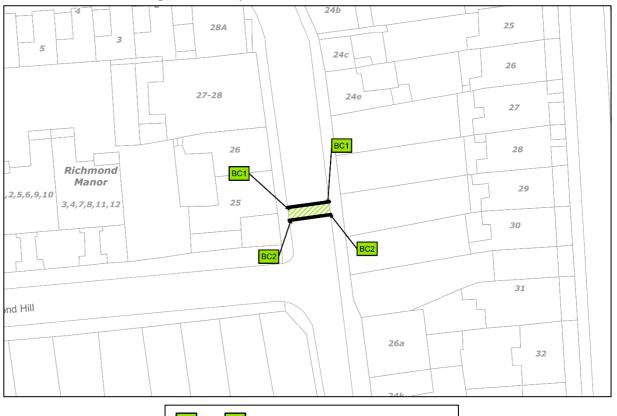
Practical information on the review mechanism can also be accessed under the heading: "Legal Notices - Judicial Review Notice" on An Bord Pleanála website www.pleanala.ie. This information is also available on the Citizens Information Service website www.citizensinformation.ie.

Signed: Date of erection of site notice: 20/04/2023

Aidan Gallagher

Head of Bus Connects Dublin Infrastructure,

National Transport Authority





Public rights of way to be restricted or otherwise interfered with listed in the SCHEDULE PART III (Section B)









# NOTICE OF RESTRICTION OF OR INTERFERENCE WITH EXISTING PUBLIC RIGHT OF WAY

#### SITE NOTICE

NOTICE IS HEREBY GIVEN THAT THE NATIONAL TRANSPORT AUTHORITY HAS MADE:

# TEMPLEOGUE / RATHFARNHAM TO CITY CENTRE CORE BUS CORRIDOR SCHEME COMPULSORY PURCHASE ORDER 2023

WHICH IS BEING SUBMITTED TO AN BORD PLEANÁLA FOR CONFIRMATION

IF CONFIRMED, THIS ORDER WILL AUTHORISE THE NATIONAL TRANSPORT AUTHORITY TO RESTRICT OR OTHERWISE INTERFERE WITH THE FOLLOWING PUBLIC RIGHT OF WAY AS DESCRIBED IN PART III (SECTION B) OF THE SCHEDULE (EXTRACT BELOW).

# SCHEDULE (EXTRACT) PART III (Section B)

Reference on the deposited	Description of public rights of way to be restricted or otherwise
map at the nominated office	interfered with
locations or NTA website	
BD	All rights of vehicular traffic (except pedal cycles and other bicycles) over
	that section of the public right of way on Lennox Street at the junction with
	Richmond Street South in the County of Dublin and between the lines BD1
	and BD2, shown coloured green on the deposit map reference 1012-DM-
	0011.

A copy of the Order and of the maps referred to in it are also available on the National Transport Authority website for the Templeogue / Rathfarnham to City Centre Core Bus Corridor Scheme at: www.templeoguerathfarnhamscheme.ie

Any objection to the order should be made in writing to An Bord Pleanála (Strategic Infrastructure Division), 64 Marlborough Street, Dublin 1, D01 V902, so as to reach the said Board before 5.30pm on the 30<sup>th</sup> day of June 2023.

Additional information in relation to the Templeogue / Rathfarnham to City Centre Core Bus Corridor Scheme including a copy of the Environmental Impact Assessment Report (EIAR) and the Natura Impact Statement (NIS) are also available at the above location for inspection and/or purchase (in the case of the EIAR/NIS) and for inspection and downloading on the above mentioned website. Submissions/observations may be made in writing to An Bord Pleanála in relation to (i) the likely effects on the environment of the proposed road development, if carried out, (ii) the implications of the proposed road development, if carried out, for proper planning and sustainable development in the area in which it is proposed to situate the proposed road development, and (iii) the likely significant effects of the proposed road development on a European site between **Tuesday 25**th **April** and **Tuesday 30**th **June 2023.** 

Any submissions/observations must be accompanied by a fee of €50 (except for certain prescribed bodies) and must be received by the Board not later than **5.30 p.m.** on the 30<sup>th</sup> June 2023.

Such submissions/observations must also include the following information:

- The name of the person making the submission or observation, the name of the person acting on his or her behalf, if any, and the address to which any correspondence relating the application should be sent,
- The subject matter of the submission or observation, and
- The reasons, consideration and arguments on which the submission or observation is based in full (Article 217 of the Planning and Development Regulations 2001, as amended, refers)

Submissions/observations can also be made on the An Bord Pleanála website at the following address: <a href="https://online.pleanala.ie/en-ie/sid/observations">https://online.pleanala.ie/en-ie/sid/observations</a>. Any enquiries relating to the application process should be directed to the Strategic Infrastructure Development Section of An Bord Pleanála (Tel. 01-8588100).

A person may question the validity of any decision by the Board on a proposed road development by way of an application for judicial review under the Rules of the Superior Courts (and in particular Order 84 of the Rules of the Superior Courts contained in S.I. No. 15 of 1986 as amended) and in accordance with sections 50, 50A and 50B of the Planning and Development Act 2000 (as amended).

Practical information on the review mechanism can also be accessed under the heading: "Legal Notices - Judicial Review Notice" on An Bord Pleanála website www.pleanala.ie. This information is also available on the Citizens Information Service website www.citizensinformation.ie.

Signed:

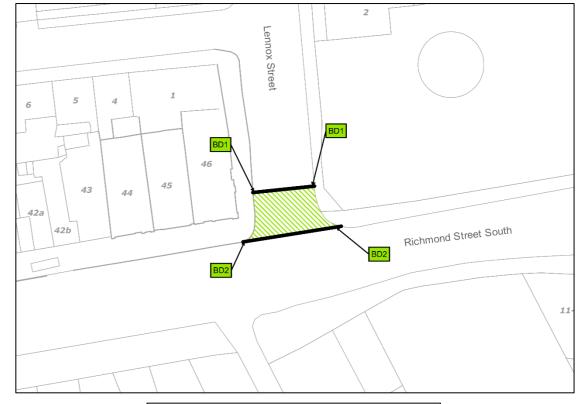
Hida Sally

**Date of erection of site notice:** 20/04/2023

Aidan Gallagher

Head of Bus Connects Dublin Infrastructure,

**National Transport Authority** 





Public rights of way to be restricted or otherwise interfered with listed in the SCHEDULE PART III (Section B)







# TEMPLEOGUE / RATHFARNHAM TO CITY CENTRE CORE BUS CORRIDOR SCHEME COMPULSORY PURCHASE ORDER 2023 SITE NOTICE

NOTICE IS HEREBY GIVEN THAT THE NATIONAL TRANSPORT AUTHORITY HAS MADE:

## TEMPLEOGUE / RATHFARNHAM TO CITY CENTRE CORE BUS CORRIDOR SCHEME COMPULSORY PURCHASE ORDER 2023

WHICH IS BEING SUBMITTED TO AN BORD PLEANÁLA FOR CONFIRMATION

IF CONFIRMED, THIS ORDER WILL AUTHORISE THE NATIONAL TRANSPORT AUTHORITY TO ACQUIRE COMPULSORILY THE FOLLOWING LAND AS DESCRIBED IN PART I OF THE SCHEDULE (SEE ACCOMPANYING EXTRACT) FOR THE PURPOSES OF CONSTRUCTION OF THE TEMPLEOGUE / RATHFARNHAM TO CITY CENTRE CORE BUS CORRIDOR SCHEME FOR THE PURPOSES OF FACILITATING PUBLIC TRANSPORT, AND TOGETHER WITH ALL ANCILLARY AND CONSEQUENTIAL WORKS ASSOCIATED THEREWITH.

A copy of the Order and of the maps referred to in it may be seen at:

National Transport Authority
Dún Scéine
Harcourt Lane
Dublin 2, D02 WT20

Opening Hours Monday to Friday 9:15 to 16:00 An Bord Pleanála, 64 Marlborough Street, Dublin 1, D01 V902

Opening Hours Monday to Friday 9:15 to 17:30

on working days between the times shown from Tuesday 25th of April to Tuesday 30th June 2023.

A copy of the Order and of the maps referred to in it are also available on the National Transport Authority website for the Templeogue / Rathfarnham to City Centre Core Bus Corridor Scheme at: www.templeoguerathfarnhamscheme.ie

Any objection to the Order should be made in writing to **An Bord Pleanála** (Strategic Infrastructure Division), 64 Marlborough Street, Dublin 1, D01 V902, so as to reach the said Board before 5.30pm on the 30<sup>th</sup> day of June 2023.

Additional information in relation to the Templeogue / Rathfarnham to City Centre Core Bus Corridor Scheme including a copy of the Environmental Impact Assessment Report (EIAR) and the Natura Impact Statement (NIS) are also available at the above location for inspection and/or purchase (in the case of the EIAR/NIS) and for inspection and downloading on the above mentioned website. Submissions may be made in writing to An Bord Pleanála in relation to (i) the likely effects on the environment of the proposed road development, if carried out, (ii) the implications of the proposed road development, if carried out, for proper planning and sustainable development in the area in which it is proposed to situate the proposed road development, and (iii) the likely significant effects of the proposed road development on European Sites between **Tuesday 25**th **April** and **Tuesday 30**th **June 2023**. Any submissions/observations must be accompanied by a fee of €50 (except for certain prescribed bodies) and must be received by the Board not later than 5.30 p.m. on the 30th June 2023.

Such submissions/observations must also include the following information:

- The name of the person making the submission or observation, the name of the person acting on his or her behalf, if any, and the address to which any correspondence relating the application should be sent,
- The subject matter of the submission or observation, and
- The reasons, consideration and arguments on which the submission or observation is based in full (Article 217 of the Planning and Development Regulations 2001, as amended, refers)

Submissions/observations can also be made on the An Bord Pleanála website at the following address: <a href="https://online.pleanala.ie/en-ie/sid/observation">https://online.pleanala.ie/en-ie/sid/observation</a>. Any enquiries relating to the application process should be directed to the Strategic Infrastructure Development Section of An Bord Pleanála (Tel. 01-8588100).

A person may question the validity of any decision by the Board on a proposed road development by way of an application for judicial review under the Rules of the Superior Courts (and in particular Order 84 of the Rules of the Superior Courts contained in S.I. No. 15 of 1986 as amended) and in accordance with sections 50, 50A and 50B of the Planning and Development Act 2000 (as amended).

Practical information on the review mechanism can also be accessed under the heading: "Legal Notices - Judicial Review Notice" on An Bord Pleanála website www.pleanala.ie. This information is also available on the Citizens Information Service website www.citizensinformation.ie.

Date of erection of site notice: 20/04/2023

Signed:

Aidan Gallagher

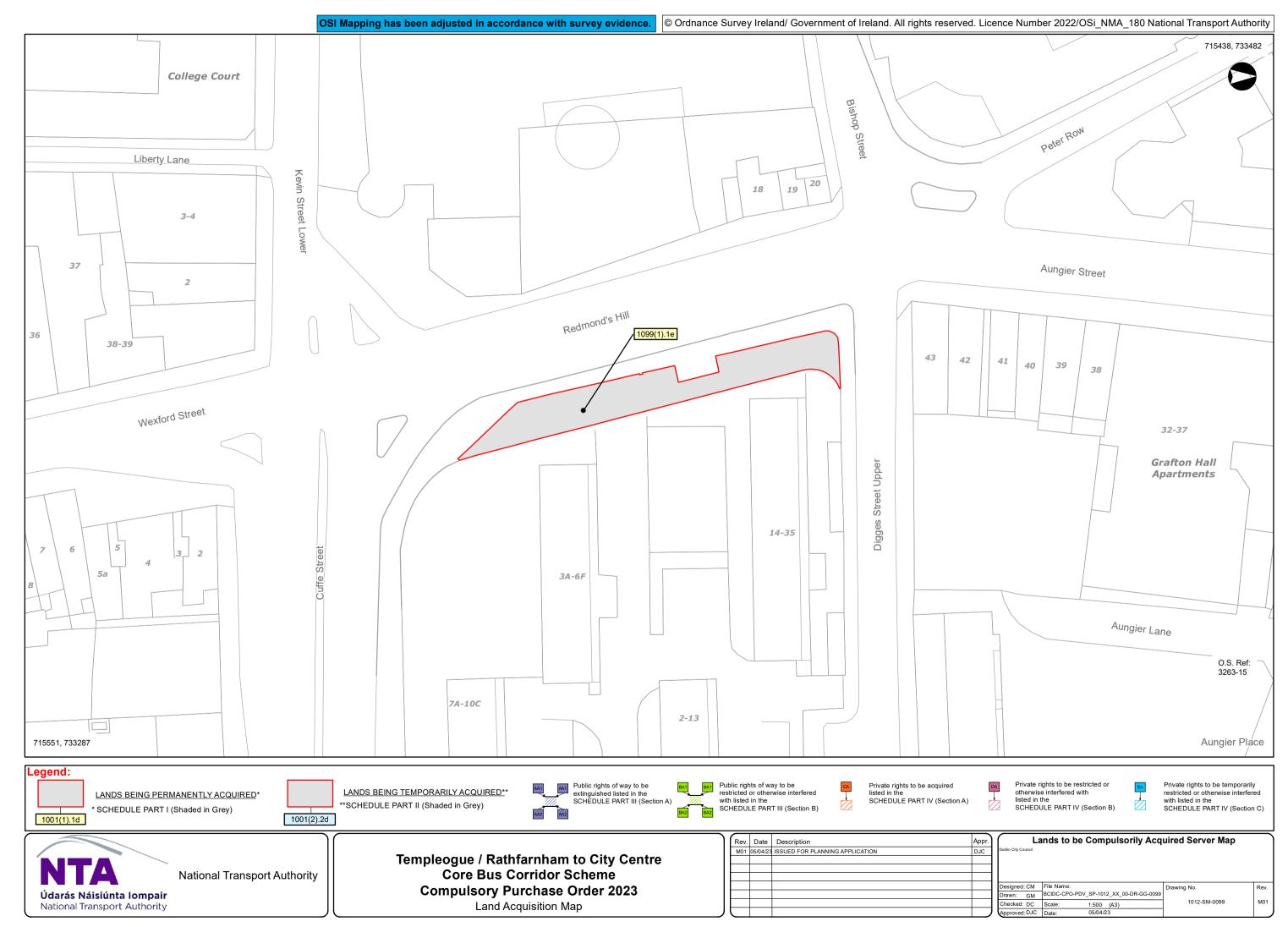
Head of Bus Connects Dublin Infrastructure,

**National Transport Authority** 

#### SCHEDULE (EXTRACT) PART I

**Lands Being Permanently Acquired** 

Number on map deposited at	Quantity, Description and situation of land		Owners or Reputed Owners	Lessees or Reputed Lessees	Occupiers
NTA		0.00455	D 111 GL G 11	NY	2 ()
1099(1).1e	Area (Ha):	0.03175	Dublin City Council,	None	Owner(s)
	Area (m2):	317.5	Civic Offices,		
	Description:	Private Landings	Wood Quay,		
	County:	Dublin	Dublin 8,		
	Address:	Green area at	D08 RF3F		
		Redmond's Hill,			
		Dublin 2			











# NOTICE OF RESTRICTION OF OR INTERFERENCE WITH EXISTING PUBLIC RIGHT OF WAY

#### SITE NOTICE

NOTICE IS HEREBY GIVEN THAT THE NATIONAL TRANSPORT AUTHORITY HAS MADE:

# TEMPLEOGUE / RATHFARNHAM TO CITY CENTRE CORE BUS CORRIDOR SCHEME COMPULSORY PURCHASE ORDER 2023

WHICH IS BEING SUBMITTED TO AN BORD PLEANÁLA FOR CONFIRMATION

IF CONFIRMED, THIS ORDER WILL AUTHORISE THE NATIONAL TRANSPORT AUTHORITY TO RESTRICT OR OTHERWISE INTERFERE WITH THE FOLLOWING PUBLIC RIGHT OF WAY AS DESCRIBED IN PART III (SECTION B) OF THE SCHEDULE (EXTRACT BELOW).

## SCHEDULE (EXTRACT) PART III (Section B)

Reference on the deposited map at the nominated office locations or NTA website	Description of public rights of way to be restricted or otherwise interfered with
BE	All rights of vehicular traffic (including pedal cycles and other bicycles) in a westbound direction (from Bishop Street to Redmond's Hill) over that section of the public right of way at the junction of Bishop Street and Redmond's Hill in the County of Dublin and between the lines BE1 and BE2, shown coloured green on the deposit map reference 1012-DM-0013.

A copy of the Order and of the maps referred to in it are also available on the National Transport Authority website for the Templeogue / Rathfarnham to City Centre Core Bus Corridor Scheme at: www.templeoguerathfarnhamscheme.ie

Any objection to the order should be made in writing to An Bord Pleanála (Strategic Infrastructure Division), 64 Marlborough Street, Dublin 1, D01 V902, so as to reach the said Board before 5.30pm on the 30<sup>th</sup> day of June 2023.

Additional information in relation to the Templeogue / Rathfarnham to City Centre Core Bus Corridor Scheme including a copy of the Environmental Impact Assessment Report (EIAR) and the Natura Impact Statement (NIS) are also available at the above location for inspection and/or purchase (in the case of the EIAR/NIS) and for inspection and downloading on the above mentioned website. Submissions/observations may be made in writing to An Bord Pleanála in relation to (i) the likely effects on the environment of the proposed road development, if carried out, (ii) the implications of the proposed road development, if carried out, for proper planning and sustainable development in the area in which it is proposed to situate the proposed road development, and (iii) the likely significant effects of the proposed road development on a European site between **Tuesday 25**th **April** and **Tuesday 30**th **June 2023.** 

Any submissions/observations must be accompanied by a fee of €50 (except for certain prescribed bodies) and must be received by the Board not later than 5.30 p.m. on the 30<sup>th</sup> June 2023.

Such submissions/observations must also include the following information:

- The name of the person making the submission or observation, the name of the person acting on his or her behalf, if any, and the address to which any correspondence relating the application should be sent,
- The subject matter of the submission or observation, and
- The reasons, consideration and arguments on which the submission or observation is based in full (Article 217 of the Planning and Development Regulations 2001, as amended, refers)

Submissions/observations can also be made on the An Bord Pleanála website at the following address: <a href="https://online.pleanala.ie/en-ie/sid/observations">https://online.pleanala.ie/en-ie/sid/observations</a>. Any enquiries relating to the application process should be directed to the Strategic Infrastructure Development Section of An Bord Pleanála (Tel. 01-8588100).

A person may question the validity of any decision by the Board on a proposed road development by way of an application for judicial review under the Rules of the Superior Courts (and in particular Order 84 of the Rules of the Superior Courts contained in S.I. No. 15 of 1986 as amended) and in accordance with sections 50, 50A and 50B of the Planning and Development Act 2000 (as amended).

Practical information on the review mechanism can also be accessed under the heading: "Legal Notices - Judicial Review Notice" on An Bord Pleanála website www.pleanala.ie. This information is also available on the Citizens Information Service website www.citizensinformation.ie.

Signed:

Hida Sally

**Date of erection of site notice:** 20/04/2023

Aidan Gallagher

Head of Bus Connects Dublin Infrastructure,

**National Transport Authority** 











# TEMPLEOGUE / RATHFARNHAM TO CITY CENTRE CORE BUS CORRIDOR SCHEME COMPULSORY PURCHASE ORDER 2023 SITE NOTICE

NOTICE IS HEREBY GIVEN THAT THE NATIONAL TRANSPORT AUTHORITY HAS MADE:

## TEMPLEOGUE / RATHFARNHAM TO CITY CENTRE CORE BUS CORRIDOR SCHEME COMPULSORY PURCHASE ORDER 2023

WHICH IS BEING SUBMITTED TO AN BORD PLEANÁLA FOR CONFIRMATION

IF CONFIRMED, THIS ORDER WILL AUTHORISE THE NATIONAL TRANSPORT AUTHORITY TO ACQUIRE COMPULSORILY THE FOLLOWING LAND AND/OR RIGHTS AS DESCRIBED IN PART I, PART IV (SECTION A) AND ALSO TO TEMPORARILY RESTRICT OR OTHERWISE INTERFERE WITH THE PRIVATE RIGHTS DESCRIBED IN PART IV (SECTION C) OF THE SCHEDULE (SEE ACCOMPANYING EXTRACT) FOR THE PURPOSES OF CONSTRUCTION OF THE TEMPLEOGUE / RATHFARNHAM TO CITY CENTRE CORE BUS CORRIDOR SCHEME FOR THE PURPOSES OF FACILITATING PUBLIC TRANSPORT, AND TOGETHER WITH ALL ANCILLARY AND CONSEQUENTIAL WORKS ASSOCIATED THEREWITH.

A copy of the Order and of the maps referred to in it may be seen at:

National Transport Authority
Dún Scéine
Harcourt Lane
Dublin 2, D02 WT20

Opening Hours Monday to Friday 9:15 to 16:00 An Bord Pleanála, 64 Marlborough Street, Dublin 1, D01 V902

Opening Hours Monday to Friday 9:15 to 17:30

on working days between the times shown from Tuesday 25th of April to Tuesday 30th June 2023.

A copy of the Order and of the maps referred to in it are also available on the National Transport Authority website for the Templeogue / Rathfarnham to City Centre Core Bus Corridor Scheme at: <a href="https://www.templeoguerathfarnhamscheme.ie">www.templeoguerathfarnhamscheme.ie</a>

Any objection to the Order should be made in writing to An Bord Pleanála (Strategic Infrastructure Division), 64 Marlborough Street, Dublin 1, D01 V902, so as to reach the said Board before 5.30pm on the 30<sup>th</sup> day of June 2023.

Additional information in relation to the Templeogue / Rathfarnham to City Centre Core Bus Corridor Scheme including a copy of the Environmental Impact Assessment Report (EIAR) and the Natura Impact Statement (NIS) are also available at the above location for inspection and/or purchase (in the case of the EIAR/NIS) and for inspection and downloading on the above mentioned website. Submissions may be made in writing to An Bord Pleanála in relation to (i) the likely effects on the environment of the proposed road development, if carried out, (ii) the implications of the proposed road development, if carried out, for proper planning and sustainable development in the area in which it is proposed to situate the proposed road development, and (iii) the likely significant effects of the proposed road development on European Sites between **Tuesday 25**th **April** and **Tuesday 30**th **June 2023**. Any submissions/observations must be accompanied by a fee of €50 (except for certain prescribed bodies) and must be received by the Board not later than 5.30 p.m. on the 30th June 2023.

Such submissions/observations must also include the following information:

- The name of the person making the submission or observation, the name of the person acting on his or her behalf, if any, and the address to which any correspondence relating the application should be sent,
- The subject matter of the submission or observation, and
- The reasons, consideration and arguments on which the submission or observation is based in full (Article 217 of the Planning and Development Regulations 2001, as amended, refers)

Submissions/observations can also be made on the An Bord Pleanála website at the following address: <a href="https://online.pleanala.ie/en-ie/sid/observation">https://online.pleanala.ie/en-ie/sid/observation</a>. Any enquiries relating to the application process should be directed to the Strategic Infrastructure Development Section of An Bord Pleanála (Tel. 01-8588100).

A person may question the validity of any decision by the Board on a proposed road development by way of an application for judicial review under the Rules of the Superior Courts (and in particular Order 84 of the Rules of the Superior Courts contained in S.I. No. 15 of 1986 as amended) and in accordance with sections 50, 50A and 50B of the Planning and Development Act 2000 (as amended).

Practical information on the review mechanism can also be accessed under the heading: "Legal Notices - Judicial Review Notice" on An Bord Pleanála website www.pleanala.ie. This information is also available on the Citizens Information Service website www.citizensinformation.ie.

Date of erection of site notice: 20/04/2023

Signed:

Aidan Gallagher

Head of Bus Connects Dublin Infrastructure,

National Transport Authority

#### SCHEDULE (EXTRACT) PART I

**Lands Being Permanently Acquired** 

Number on map deposited at NTA	,	y, Description and nation of land	Owners or Reputed Owners	Lessees or Reputed Lessees	Occupiers
1056(1).1e	Area (Ha):	0.00009	Dublin City Council,	None	VARIOUS - SEE
	Area (m2):	0.9	Civic Offices,		WEBSITE FOR
	Description:	Private Landings	Wood Quay,		DETAILS
	County:	Dublin	Dublin 8,		
	Address:	Eaton Hall, Terenure	D08 RF3F		
		Road North, Dublin			
		6W			

#### SCHEDULE (EXTRACT) PART II

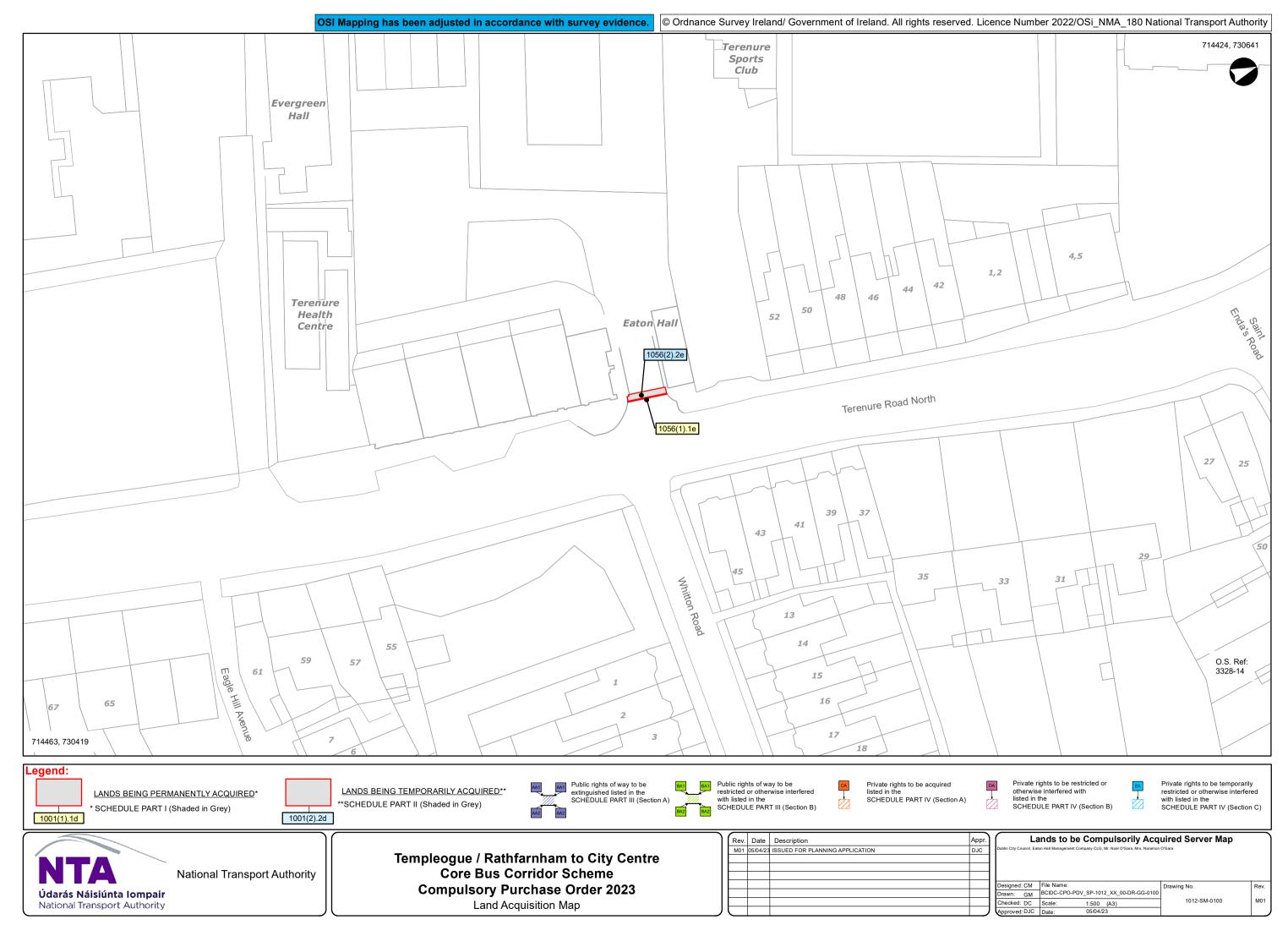
Number on map deposited at NTA	Quantity, Description and situation of land		Owners or Reputed Owners	Lessees or Reputed Lessees	Occupiers
1056(2).2e	Area (Ha): Area (m2): Description: County: Address:	0.00061 6.1 Private Landings Dublin Eaton Hall, Terenure Road North, Dublin 6W	Dublin City Council, Civic Offices, Wood Quay, Dublin 8, D08 RF3F	None	VARIOUS - SEE WEBSITE FOR DETAILS

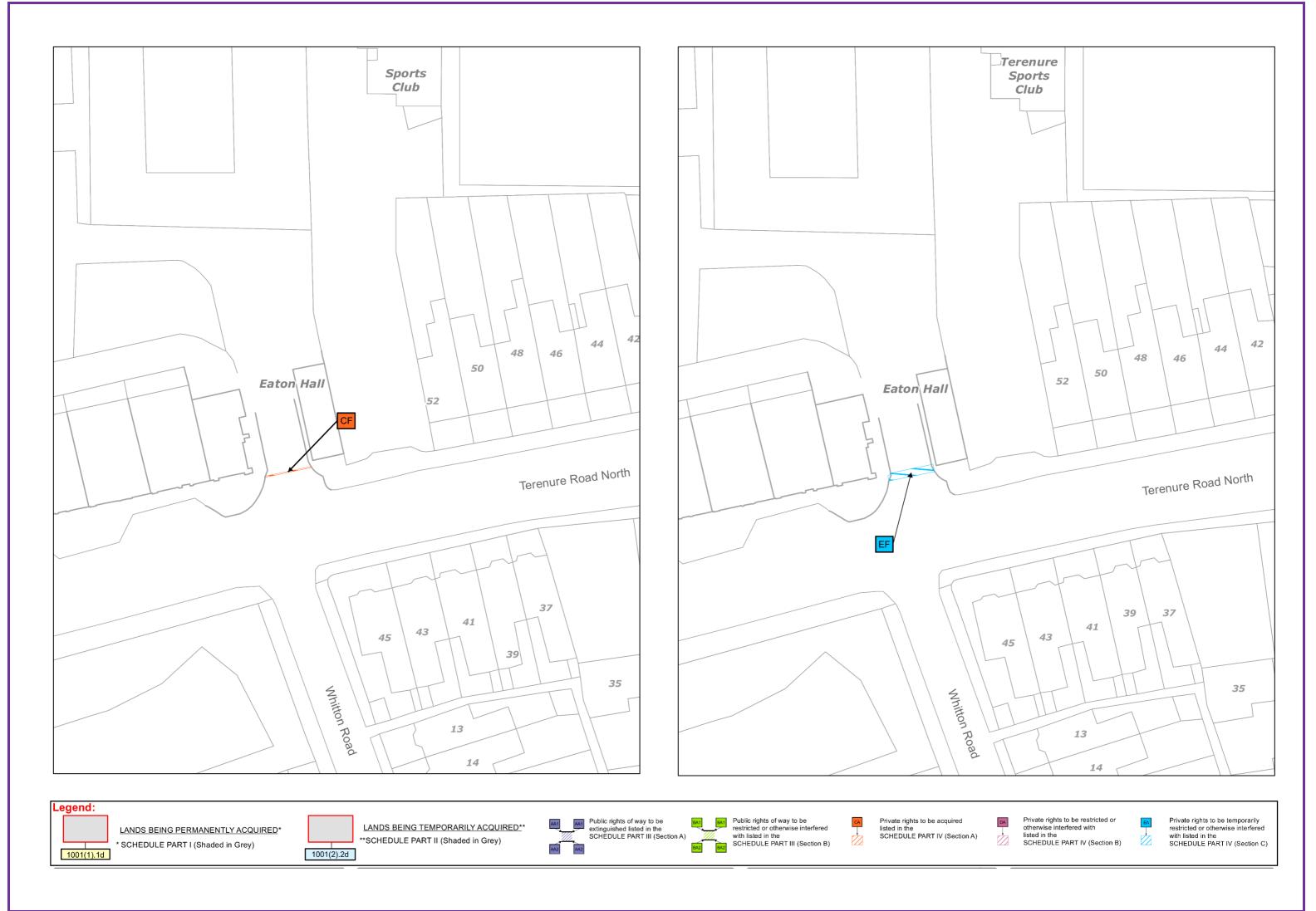
# SCHEDULE (EXTRACT) PART IV (SECTION A) Description of private rights to be acquired

Reference Number	Description	Owners or reputed owners of the Right to be Acquired
CF	All private rights within the area shaded orange and labelled 'CF' on the deposit	VARIOUS - SEE WEBSITE
	map reference 1012-DM-0014 associated with plot reference 1056(1).1e as described in Part I of the Schedule.	FOR DETAILS

# SCHEDULE (EXTRACT) PART IV (SECTION C) Description of private rights to be restricted or otherwise interfered with

Reference Number	Description	Owners or reputed owners of the Right to be Acquired
EF	All private rights within the area shaded blue and labelled 'EF' on the deposit map reference 1012-DM-0014 associated with plot reference 1056(2).2e as	VARIOUS - SEE WEBSITE FOR DETAILS
	described in Part II of the Schedule.	











Project Ireland
2040

# TEMPLEOGUE / RATHFARNHAM TO CITY CENTRE CORE BUS CORRIDOR SCHEME COMPULSORY PURCHASE ORDER 2023 SITE NOTICE

NOTICE IS HEREBY GIVEN THAT THE NATIONAL TRANSPORT AUTHORITY HAS MADE:

## TEMPLEOGUE / RATHFARNHAM TO CITY CENTRE CORE BUS CORRIDOR SCHEME COMPULSORY PURCHASE ORDER 2023

WHICH IS BEING SUBMITTED TO AN BORD PLEANÁLA FOR CONFIRMATION

IF CONFIRMED, THIS ORDER WILL AUTHORISE THE NATIONAL TRANSPORT AUTHORITY TO ACQUIRE COMPULSORILY THE FOLLOWING LAND AS DESCRIBED IN PART I, PART II, PART IV (SECTION A) AND ALSO TO TEMPORARILY RESTRICT OR OTHERWISE INTERFERE WITH THE PRIVATE RIGHTS DESCRIBED IN PART IV (SECTION C) OF THE SCHEDULE (SEE ACCOMPANYING EXTRACT) FOR THE PURPOSES OF CONSTRUCTION OF THE TEMPLEOGUE / RATHFARNHAM TO CITY CENTRE CORE BUS CORRIDOR SCHEME FOR THE PURPOSES OF FACILITATING PUBLIC TRANSPORT, AND TOGETHER WITH ALL ANCILLARY AND CONSEQUENTIAL WORKS ASSOCIATED THEREWITH.

A copy of the Order and of the maps referred to in it may be seen at:

National Transport Authority
Dún Scéine
Harcourt Lane
Dublin 2, D02 WT20

Opening Hours Monday to Friday 9:15 to 16:00 An Bord Pleanála, 64 Marlborough Street, Dublin 1, D01 V902

Opening Hours Monday to Friday 9:15 to 17:30

on working days between the times shown from Tuesday 25th of April to Tuesday 30th June 2023.

A copy of the Order and of the maps referred to in it are also available on the National Transport Authority website for the Templeogue / Rathfarnham to City Centre Core Bus Corridor Scheme at: <a href="https://www.templeoguerathfarnhamscheme.ie">www.templeoguerathfarnhamscheme.ie</a>

Any objection to the Order should be made in writing to An Bord Pleanála (Strategic Infrastructure Division), 64 Marlborough Street, Dublin 1, D01 V902, so as to reach the said Board before 5.30pm on the 30<sup>th</sup> day of June 2023.

Additional information in relation to the Templeogue / Rathfarnham to City Centre Core Bus Corridor Scheme including a copy of the Environmental Impact Assessment Report (EIAR) and the Natura Impact Statement (NIS) are also available at the above location for inspection and/or purchase (in the case of the EIAR/NIS) and for inspection and downloading on the above mentioned website. Submissions may be made in writing to An Bord Pleanála in relation to (i) the likely effects on the environment of the proposed road development, if carried out, (ii) the implications of the proposed road development, if carried out, for proper planning and sustainable development in the area in which it is proposed to situate the proposed road development, and (iii) the likely significant effects of the proposed road development on European Sites between **Tuesday 25**th **April** and **Tuesday 30**th **June 2023.** Any submissions/observations must be accompanied by a fee of €50 (except for certain prescribed bodies) and must be received by the Board not later than 5.30 p.m. on the 30th June 2023.

Such submissions/observations must also include the following information:

- The name of the person making the submission or observation, the name of the person acting on his or her behalf, if any, and the address to which any correspondence relating the application should be sent,
- The subject matter of the submission or observation, and
- The reasons, consideration and arguments on which the submission or observation is based in full (Article 217 of the Planning and Development Regulations 2001, as amended, refers)

Submissions/observations can also be made on the An Bord Pleanála website at the following address: <a href="https://online.pleanala.ie/en-ie/sid/observation">https://online.pleanala.ie/en-ie/sid/observation</a>. Any enquiries relating to the application process should be directed to the Strategic Infrastructure Development Section of An Bord Pleanála (Tel. 01-8588100).

A person may question the validity of any decision by the Board on a proposed road development by way of an application for judicial review under the Rules of the Superior Courts (and in particular Order 84 of the Rules of the Superior Courts contained in S.I. No. 15 of 1986 as amended) and in accordance with sections 50, 50A and 50B of the Planning and Development Act 2000 (as amended).

Practical information on the review mechanism can also be accessed under the heading: "Legal Notices - Judicial Review Notice" on An Bord Pleanála website www.pleanala.ie. This information is also available on the Citizens Information Service website www.citizensinformation.ie.

Date of erection of site notice: 20/04/2023

Signed:

Aidan Gallagher

Head of Bus Connects Dublin Infrastructure,

National Transport Authority

## SCHEDULE (EXTRACT) PART I

**Lands Being Permanently Acquired** 

Number on map deposited at NTA	Quantity, Des	cription and situation of land	Owners or Reputed Owners	Lessees or Reputed Lessees	Occupiers
1021(2).1f	Area (Ha): Area (m2): Description: County: Address:	0.02919 291.9 Recreational Dublin Green Area at Rossmore Crescent, Templeogue Road, Dublin 6W	South Dublin County Council, County Hall, Tallaght, Dublin 24, D24A3XC	None	Owner(s)
1100(1).1f	Area (Ha): Area (m2): Description: County: Address:	0.00755 75.5 Recreational Dublin Green Area at Rossmore Crescent, Templeogue Road, Dublin 6W	South Dublin County Council, County Hall, Tallaght, Dublin 24, D24A3XC	None	Owner(s)  St. Michael's House Properties, Central Administration Clinic, Saint Michael's House, Ballymun Road, Dublin 9, D09DX37

Number on map deposited at NTA	Quantity, Description and situation of land	Owners or Reputed Owners	Lessees or Reputed Lessees	Occupiers
				TCBC Bridge
				CLG,
				Templeogue
				Castle
				Community
				Bridge Club,
				Templeogue
				House,
				Templeogue
				Road,
				Dublin 6W

#### SCHEDULE (EXTRACT) PART II

**Lands Being Temporarily Acquired** 

Number on map	Quantity, Des	scription and situation	Owners or Reputed	Lessees or Reputed	Occupiers
deposited at		of land	Owners	Lessees	•
NTA					
1100(2).2f	Area (Ha):	0.01654		None	Owner(s)
	Area (m2):	165.4			
	Description:	Recreational			St. Michael's
	County:	Dublin			House
	Address:	Green Area at			Properties,
		Rossmore Crescent,			Central
		Templeogue Road,			Administration
		Dublin 6W			Clinic,
					Saint Michael's
					House,
					Ballymun
					Road,
					Dublin 9,
					D09DX37
					TCBC Bridge
					CLG,
					Templeogue
					Castle
					Community
					Bridge Club,
					Templeogue
					House,
					Templeogue
					Road,
					Dublin 6W

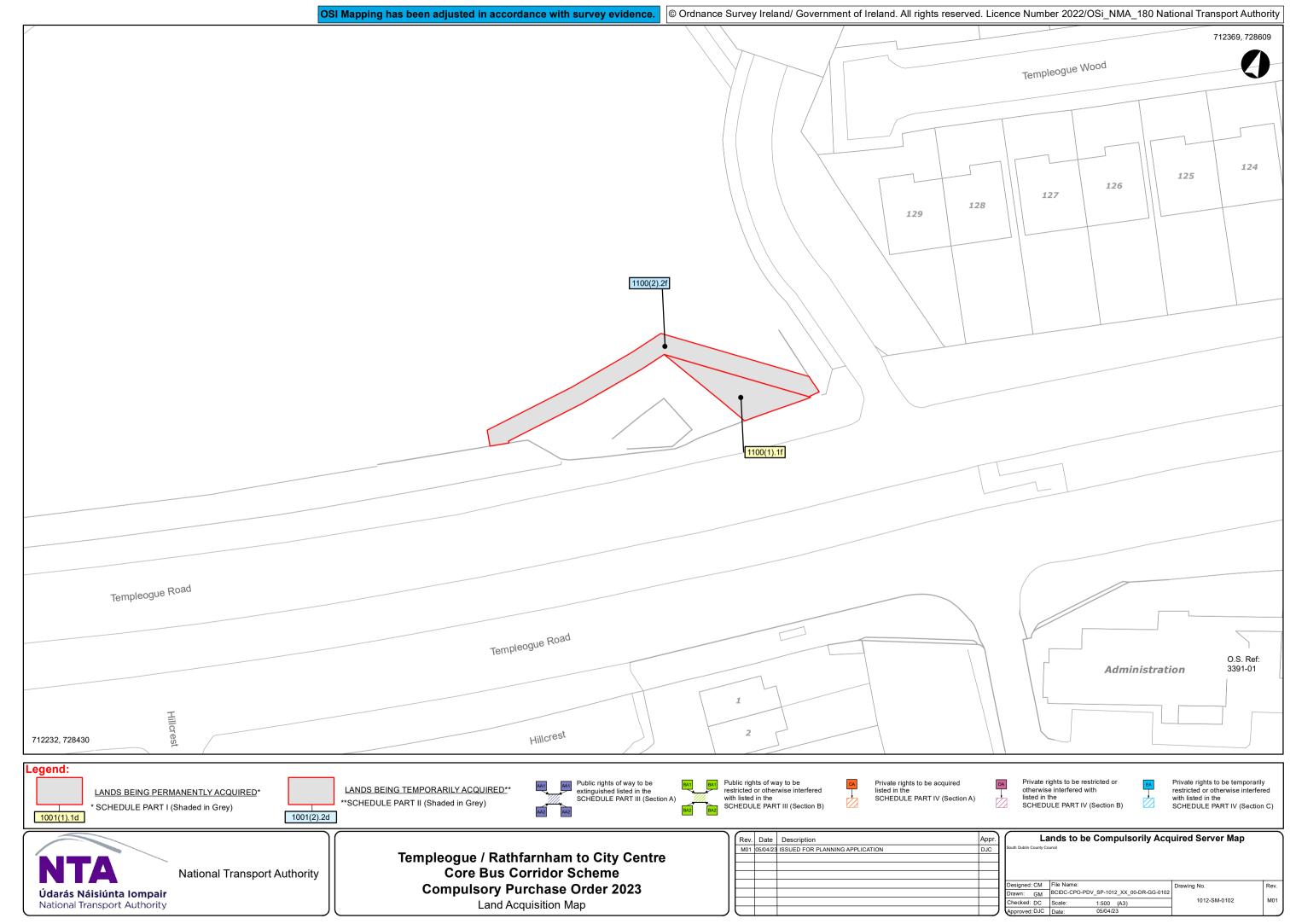
# SCHEDULE (EXTRACT) PART IV (SECTION A) Description of private rights to be acquired

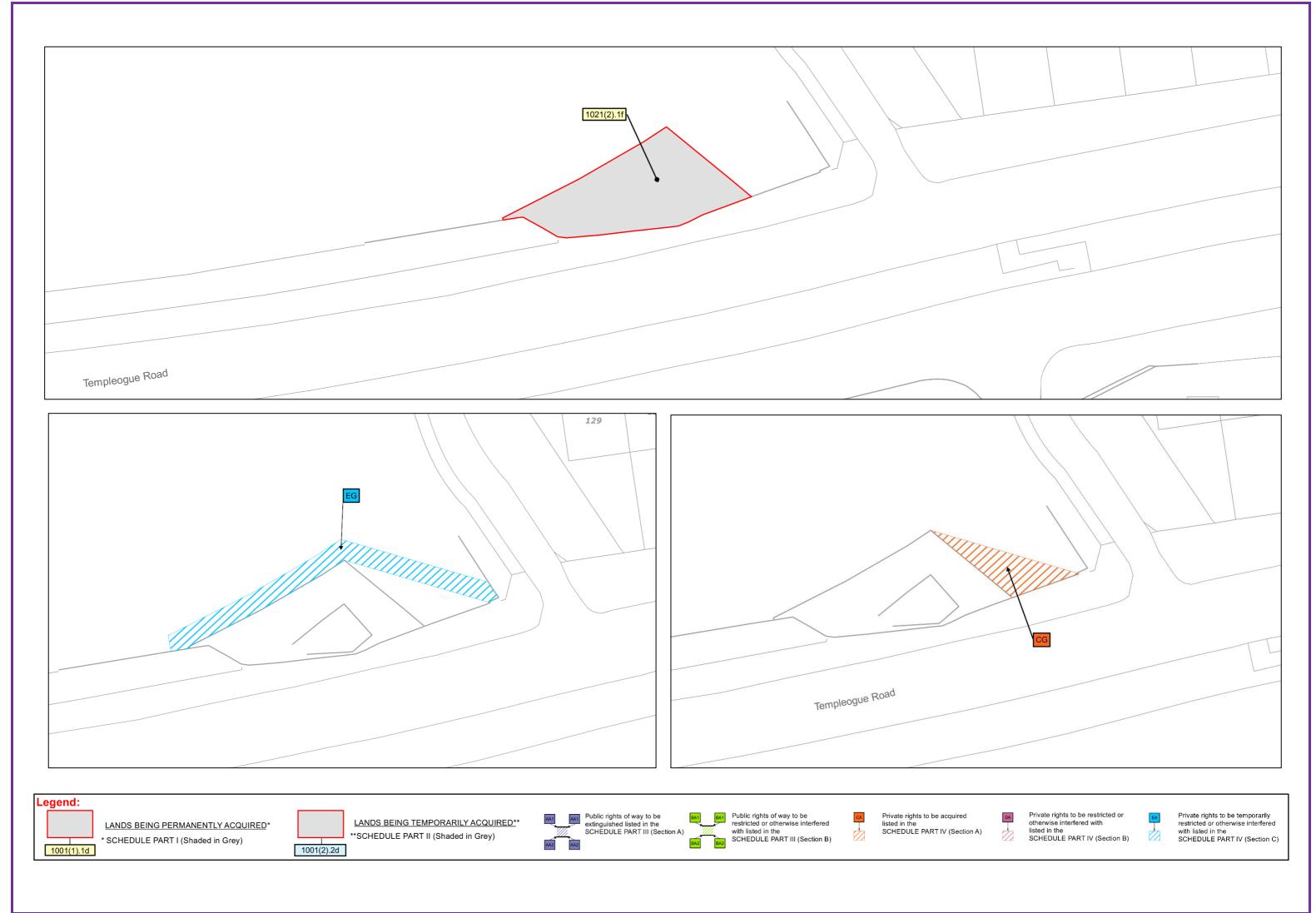
Reference	Description	Owners or reputed owners of
Number	•	the Right to be Acquired
CG	All private rights within the area shaded orange and labelled 'CG' on the	St. Michael's House
	deposit map reference 1012-DM-0016 associated with plot reference	Properties,
	1100(1).1f as described in Part I of the Schedule.	Central Administration
		Clinic,
		Saint Michael's House,
		Ballymun Road,
		Dublin 9,
		D09DX37
		TCBC Bridge CLG,
		Templeogue Castle
		Community Bridge Club,
		Templeogue House,
		Templeogue Road,
		Dublin 6W

#### SCHEDULE (EXTRACT) PART IV (SECTION C)

#### Description of private rights to be temporarily restricted or otherwise interfered with

Reference	Description	Owners or reputed owners of
Number		the Right to be Acquired
EG	All private rights within the area shaded blue and labelled 'EG' on the deposit	St. Michael's House
	map reference 1012-DM-0016 associated with plot reference 1100(2).2f as	Properties,
	described in Part II of the Schedule.	Central Administration
		Clinic,
		Saint Michael's House,
		Ballymun Road,
		Dublin 9,
		D09DX37
		TCBC Bridge CLG,
		Templeogue Castle
		Community Bridge Club,
		Templeogue House,
		Templeogue Road,
		Dublin 6W











Project Ireland
2040

# TEMPLEOGUE / RATHFARNHAM TO CITY CENTRE CORE BUS CORRIDOR SCHEME COMPULSORY PURCHASE ORDER 2023 SITE NOTICE

NOTICE IS HEREBY GIVEN THAT THE NATIONAL TRANSPORT AUTHORITY HAS MADE:

## TEMPLEOGUE / RATHFARNHAM TO CITY CENTRE CORE BUS CORRIDOR SCHEME COMPULSORY PURCHASE ORDER 2023

WHICH IS BEING SUBMITTED TO AN BORD PLEANÁLA FOR CONFIRMATION

IF CONFIRMED, THIS ORDER WILL AUTHORISE THE NATIONAL TRANSPORT AUTHORITY TO ACQUIRE COMPULSORILY THE FOLLOWING LAND AS DESCRIBED IN PART II OF THE SCHEDULE (SEE ACCOMPANYING EXTRACT) FOR THE PURPOSES OF CONSTRUCTION OF THE TEMPLEOGUE / RATHFARNHAM TO CITY CENTRE CORE BUS CORRIDOR SCHEME FOR THE PURPOSES OF FACILITATING PUBLIC TRANSPORT, AND TOGETHER WITH ALL ANCILLARY AND CONSEQUENTIAL WORKS ASSOCIATED THEREWITH.

A copy of the Order and of the maps referred to in it may be seen at:

National Transport Authority
Dún Scéine
Harcourt Lane
Dublin 2, D02 WT20

Opening Hours Monday to Friday 9:15 to 16:00 An Bord Pleanála, 64 Marlborough Street, Dublin 1, D01 V902

Opening Hours Monday to Friday 9:15 to 17:30

on working days between the times shown from Tuesday 25th of April to Tuesday 30th June 2023.

A copy of the Order and of the maps referred to in it are also available on the National Transport Authority website for the Templeogue / Rathfarnham to City Centre Core Bus Corridor Scheme at: www.templeoguerathfarnhamscheme.ie

Any objection to the Order should be made in writing to An Bord Pleanála (Strategic Infrastructure Division), 64 Marlborough Street, Dublin 1, D01 V902, so as to reach the said Board before 5.30pm on the 30<sup>th</sup> day of June 2023.

Additional information in relation to the Templeogue / Rathfarnham to City Centre Core Bus Corridor Scheme including a copy of the Environmental Impact Assessment Report (EIAR) and the Natura Impact Statement (NIS) are also available at the above location for inspection and/or purchase (in the case of the EIAR/NIS) and for inspection and downloading on the above mentioned website. Submissions may be made in writing to An Bord Pleanála in relation to (i) the likely effects on the environment of the proposed road development, if carried out, (ii) the implications of the proposed road development, if carried out, for proper planning and sustainable development in the area in which it is proposed to situate the proposed road development, and (iii) the likely significant effects of the proposed road development on European Sites between **Tuesday 25**th **April** and **Tuesday 30**th **June 2023**. Any submissions/observations must be accompanied by a fee of €50 (except for certain prescribed bodies) and must be received by the Board not later than 5.30 p.m. on the 30th June 2023.

Such submissions/observations must also include the following information:

- The name of the person making the submission or observation, the name of the person acting on his or her behalf, if any, and the address to which any correspondence relating the application should be sent,
- The subject matter of the submission or observation, and
- The reasons, consideration and arguments on which the submission or observation is based in full (Article 217 of the Planning and Development Regulations 2001, as amended, refers)

Submissions/observations can also be made on the An Bord Pleanála website at the following address: <a href="https://online.pleanala.ie/en-ie/sid/observation">https://online.pleanala.ie/en-ie/sid/observation</a>. Any enquiries relating to the application process should be directed to the Strategic Infrastructure Development Section of An Bord Pleanála (Tel. 01-8588100).

A person may question the validity of any decision by the Board on a proposed road development by way of an application for judicial review under the Rules of the Superior Courts (and in particular Order 84 of the Rules of the Superior Courts contained in S.I. No. 15 of 1986 as amended) and in accordance with sections 50, 50A and 50B of the Planning and Development Act 2000 (as amended).

Practical information on the review mechanism can also be accessed under the heading: "Legal Notices - Judicial Review Notice" on An Bord Pleanála website www.pleanala.ie. This information is also available on the Citizens Information Service website www.citizensinformation.ie.

Date of erection of site notice: 20/04/2023

Signed:

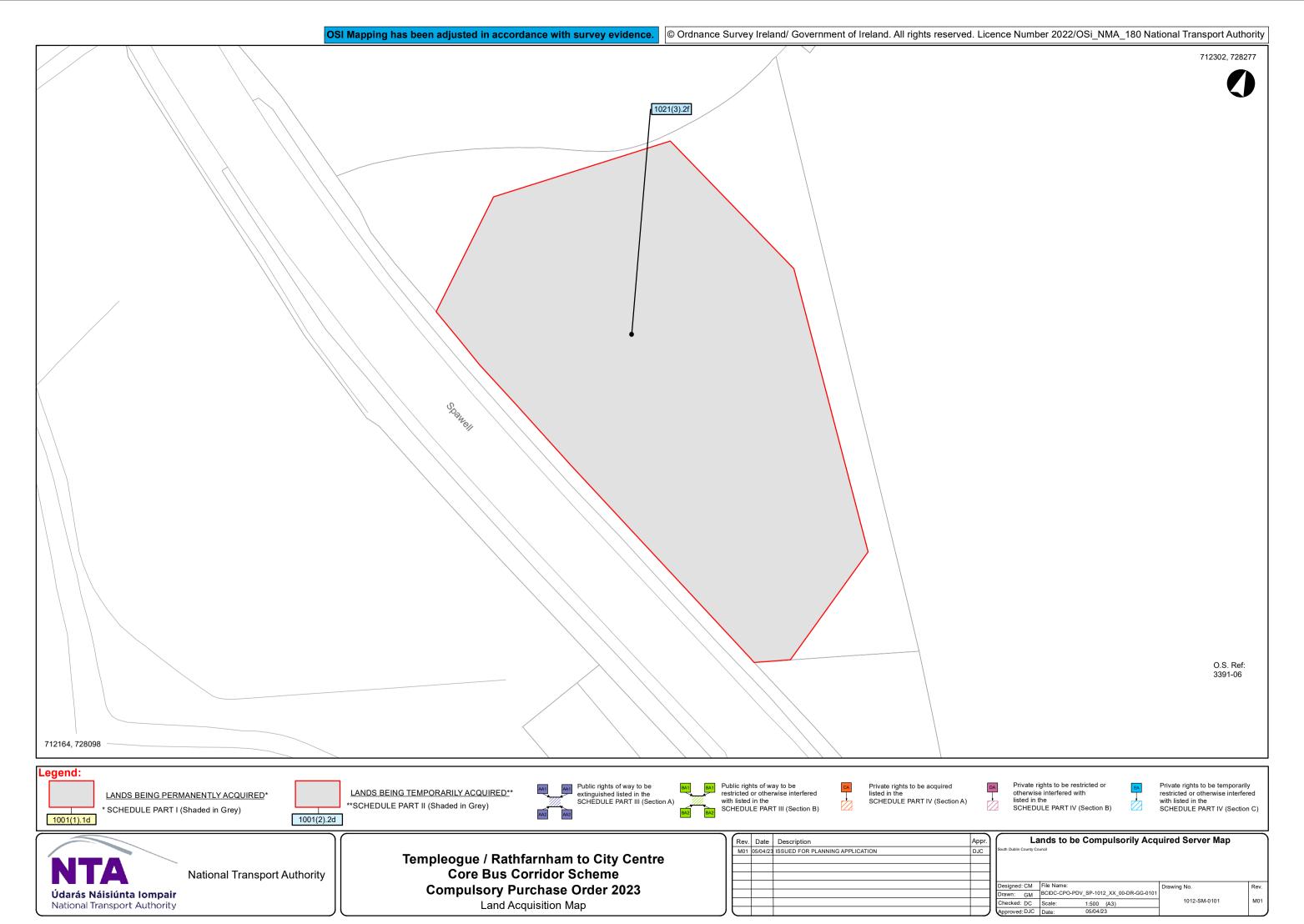
Aidan Gallagher

Head of Bus Connects Dublin Infrastructure,

**National Transport Authority** 

#### SCHEDULE (EXTRACT) PART I

Number on map deposited at NTA	Quantity, Des	cription and situation of land	Owners or Reputed Owners	Lessees or Reputed Lessees	Occupiers
1021(3).2f	Area (Ha): Area (m2): Description: County: Address:	0.31836 3183.6 Recreational Dublin Site Compound at Spawell Road, adjacent to Dodder Valley Car Park, Templeogue, Dublin 6W	South Dublin County Council, County Hall, Tallaght, Dublin 24, D24A3XC	None	Owner(s)











# NOTICE OF EXTINGUISHMENT OF EXISTING PUBLIC RIGHT OF WAY

#### SITE NOTICE

NOTICE IS HEREBY GIVEN THAT THE NATIONAL TRANSPORT AUTHORITY HAS MADE:

# TEMPLEOGUE / RATHFARNHAM TO CITY CENTRE CORE BUS CORRIDOR SCHEME COMPULSORY PURCHASE ORDER 2023

WHICH IS BEING SUBMITTED TO AN BORD PLEANÁLA FOR CONFIRMATION

IF CONFIRMED, THIS ORDER WILL AUTHORISE THE NATIONAL TRANSPORT AUTHORITY TO EXTINGUISH THE FOLLOWING PUBLIC RIGHT OF WAY AS DESCRIBED IN PART III (SECTION A) OF THE SCHEDULE (EXTRACT BELOW).

# SCHEDULE (EXTRACT) PART III (Section A)

	( )
Reference on the deposited	Description of public rights of way to be extinguished
map at the nominated office	
locations or NTA website	
AB	All rights over that section of the public right of way at the first access to
	the access/service road serving 250-258 Templeogue Road in the County
	of Dublin and between the lines AB1 and AB2, shown coloured purple on
	the Deposit Map reference 1012-DM-0017.

A copy of the Order and of the maps referred to in it are also available on the National Transport Authority website for the Templeogue / Rathfarnham to City Centre Core Bus Corridor Scheme at: www.templeoguerathfarnhamscheme.ie

Any objection to the order should be made in writing to An Bord Pleanála (Strategic Infrastructure Division), 64 Marlborough Street, Dublin 1, D01 V902, so as to reach the said Board before 5.30pm on the 30<sup>th</sup> day of June 2023.

Additional information in relation to the Templeogue / Rathfarnham to City Centre Core Bus Corridor Scheme including a copy of the Environmental Impact Assessment Report (EIAR) and the Natura Impact Statement (NIS) are also available at the above location for inspection and/or purchase (in the case of the EIAR/NIS) and for inspection and downloading on the above mentioned website. Submissions/observations may be made in writing to An Bord Pleanála in relation to (i) the likely effects on the environment of the proposed road development, if carried out, (ii) the implications of the proposed road development, if carried out, for proper planning and sustainable development in the area in which it is proposed to situate the proposed road development, and (iii) the likely significant effects of the proposed road development on a European site between **Tuesday 25<sup>th</sup> April** and **Tuesday 30<sup>th</sup> June 2023.** 

Any submissions/observations must be accompanied by a fee of €50 (except for certain prescribed bodies) and must be received by the Board not later than 5.30 p.m. on the 30<sup>th</sup> June 2023.

Such submissions/observations must also include the following information:

- The name of the person making the submission or observation, the name of the person acting on his or her behalf, if any, and the address to which any correspondence relating the application should be sent,
- The subject matter of the submission or observation, and
- The reasons, consideration and arguments on which the submission or observation is based in full (Article 217 of the Planning and Development Regulations 2001, as amended, refers)

Submissions/observations can also be made on the An Bord Pleanála website at the following address: <a href="https://online.pleanala.ie/en-ie/sid/observations">https://online.pleanala.ie/en-ie/sid/observations</a>. Any enquiries relating to the application process should be directed to the Strategic Infrastructure Development Section of An Bord Pleanála (Tel. 01-8588100).

A person may question the validity of any decision by the Board on a proposed road development by way of an application for judicial review under the Rules of the Superior Courts (and in particular Order 84 of the Rules of the Superior Courts contained in S.I. No. 15 of 1986 as amended) and in accordance with sections 50, 50A and 50B of the Planning and Development Act 2000 (as amended).

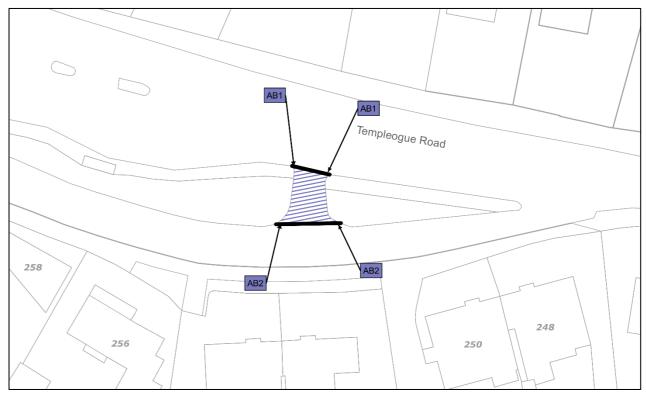
Practical information on the review mechanism can also be accessed under the heading: "Legal Notices - Judicial Review Notice" on An Bord Pleanála website www.pleanala.ie. This information is also available on the Citizens Information Service website <a href="www.citizensinformation.ie">www.citizensinformation.ie</a>.


Signed: Date of erection of site notice: 20/04/2023

Aidan Gallagher

Head of Bus Connects Dublin Infrastructure,

National Transport Authority





Public rights of way to be extinguished listed in the SCHEDULE PART III (Section A)









# NOTICE OF RESTRICTION OF OR INTERFERENCE WITH EXISTING PUBLIC RIGHT OF WAY

#### SITE NOTICE

NOTICE IS HEREBY GIVEN THAT THE NATIONAL TRANSPORT AUTHORITY HAS MADE:

# TEMPLEOGUE / RATHFARNHAM TO CITY CENTRE CORE BUS CORRIDOR SCHEME COMPULSORY PURCHASE ORDER 2023

WHICH IS BEING SUBMITTED TO AN BORD PLEANÁLA FOR CONFIRMATION

IF CONFIRMED, THIS ORDER WILL AUTHORISE THE NATIONAL TRANSPORT AUTHORITY TO RESTRICT OR OTHERWISE INTERFERE WITH THE FOLLOWING PUBLIC RIGHT OF WAY AS DESCRIBED IN PART III (SECTION B) OF THE SCHEDULE (EXTRACT BELOW).

## SCHEDULE (EXTRACT) PART III (Section B)

Reference on the deposited map at the nominated office locations or NTA website	Description of public rights of way to be restricted or otherwise interfered with
BF	All rights of vehicular traffic (including pedal cycles and other bicycles) over that section of the public right of way at the second access to the access/service road serving 250-258 Templeogue Road in the County of Dublin and between the lines BF1 and BF2, shown coloured green on the deposit map reference 1012-DM-0017.

A copy of the Order and of the maps referred to in it are also available on the National Transport Authority website for the Templeogue / Rathfarnham to City Centre Core Bus Corridor Scheme at: www.templeoguerathfarnhamscheme.ie

Any objection to the order should be made in writing to An Bord Pleanála (Strategic Infrastructure Division), 64 Marlborough Street, Dublin 1, D01 V902, so as to reach the said Board before 5.30pm on the 30<sup>th</sup> day of June 2023.

Additional information in relation to the Templeogue / Rathfarnham to City Centre Core Bus Corridor Scheme including a copy of the Environmental Impact Assessment Report (EIAR) and the Natura Impact Statement (NIS) are also available at the above location for inspection and/or purchase (in the case of the EIAR/NIS) and for inspection and downloading on the above mentioned website. Submissions/observations may be made in writing to An Bord Pleanála in relation to (i) the likely effects on the environment of the proposed road development, if carried out, (ii) the implications of the proposed road development, if carried out, for proper planning and sustainable development in the area in which it is proposed to situate the proposed road development, and (iii) the likely significant effects of the proposed road development on a European site between **Tuesday 25<sup>th</sup> April** and **Tuesday 30<sup>th</sup> June 2023.** 

Any submissions/observations must be accompanied by a fee of €50 (except for certain prescribed bodies) and must be received by the Board not later than 5.30 p.m. on the 30<sup>th</sup> June 2023.

Such submissions/observations must also include the following information:

- The name of the person making the submission or observation, the name of the person acting on his or her behalf, if any, and the address to which any correspondence relating the application should be sent,
- The subject matter of the submission or observation, and
- The reasons, consideration and arguments on which the submission or observation is based in full (Article 217 of the Planning and Development Regulations 2001, as amended, refers)

Submissions/observations can also be made on the An Bord Pleanála website at the following address: <a href="https://online.pleanala.ie/en-ie/sid/observations">https://online.pleanala.ie/en-ie/sid/observations</a>. Any enquiries relating to the application process should be directed to the Strategic Infrastructure Development Section of An Bord Pleanála (Tel. 01-8588100).

A person may question the validity of any decision by the Board on a proposed road development by way of an application for judicial review under the Rules of the Superior Courts (and in particular Order 84 of the Rules of the Superior Courts contained in S.I. No. 15 of 1986 as amended) and in accordance with sections 50, 50A and 50B of the Planning and Development Act 2000 (as amended).

Practical information on the review mechanism can also be accessed under the heading: "Legal Notices - Judicial Review Notice" on An Bord Pleanála website www.pleanala.ie. This information is also available on the Citizens Information Service website www.citizensinformation.ie.

Signed: Date of erection of site notice: 20/04/2023

Aidan Gallagher

Head of Bus Connects Dublin Infrastructure,

National Transport Authority









# TEMPLEOGUE / RATHFARNHAM TO CITY CENTRE CORE BUS CORRIDOR SCHEME COMPULSORY PURCHASE ORDER 2023 SITE NOTICE

NOTICE IS HEREBY GIVEN THAT THE NATIONAL TRANSPORT AUTHORITY HAS MADE:

## TEMPLEOGUE / RATHFARNHAM TO CITY CENTRE CORE BUS CORRIDOR SCHEME COMPULSORY PURCHASE ORDER 2023

WHICH IS BEING SUBMITTED TO AN BORD PLEANÁLA FOR CONFIRMATION

IF CONFIRMED, THIS ORDER WILL AUTHORISE THE NATIONAL TRANSPORT AUTHORITY TO ACQUIRE COMPULSORILY THE FOLLOWING LAND AS DESCRIBED IN PART I AND PART II OF THE SCHEDULE (SEE ACCOMPANYING EXTRACT) FOR THE PURPOSES OF CONSTRUCTION OF THE TEMPLEOGUE / RATHFARNHAM TO CITY CENTRE CORE BUS CORRIDOR SCHEME FOR THE PURPOSES OF FACILITATING PUBLIC TRANSPORT, AND TOGETHER WITH ALL ANCILLARY AND CONSEQUENTIAL WORKS ASSOCIATED THEREWITH.

A copy of the Order and of the maps referred to in it may be seen at:

National Transport Authority
Dún Scéine
Harcourt Lane
Dublin 2, D02 WT20

Opening Hours Monday to Friday 9:15 to 16:00 An Bord Pleanála, 64 Marlborough Street, Dublin 1, D01 V902

Opening Hours Monday to Friday 9:15 to 17:30

on working days between the times shown from Tuesday 25th of April to Tuesday 30th June 2023.

A copy of the Order and of the maps referred to in it are also available on the National Transport Authority website for the Templeogue / Rathfarnham to City Centre Core Bus Corridor Scheme at: www.templeoguerathfarnhamscheme.ie

Any objection to the Order should be made in writing to **An Bord Pleanála** (Strategic Infrastructure Division), 64 Marlborough Street, Dublin 1, D01 V902, so as to reach the said Board before 5.30pm on the 30<sup>th</sup> day of June 2023.

Additional information in relation to the Templeogue / Rathfarnham to City Centre Core Bus Corridor Scheme including a copy of the Environmental Impact Assessment Report (EIAR) and the Natura Impact Statement (NIS) are also available at the above location for inspection and/or purchase (in the case of the EIAR/NIS) and for inspection and downloading on the above mentioned website. Submissions may be made in writing to An Bord Pleanála in relation to (i) the likely effects on the environment of the proposed road development, if carried out, (ii) the implications of the proposed road development, if carried out, for proper planning and sustainable development in the area in which it is proposed to situate the proposed road development, and (iii) the likely significant effects of the proposed road development on European Sites between **Tuesday 25**th **April** and **Tuesday 30**th **June 2023.** Any submissions/observations must be accompanied by a fee of €50 (except for certain prescribed bodies) and must be received by the Board not later than 5.30 p.m. on the 30th June 2023.

Such submissions/observations must also include the following information:

- The name of the person making the submission or observation, the name of the person acting on his or her behalf, if any, and the address to which any correspondence relating the application should be sent,
- The subject matter of the submission or observation, and
- The reasons, consideration and arguments on which the submission or observation is based in full (Article 217 of the Planning and Development Regulations 2001, as amended, refers)

Submissions/observations can also be made on the An Bord Pleanála website at the following address: <a href="https://online.pleanala.ie/en-ie/sid/observation">https://online.pleanala.ie/en-ie/sid/observation</a>. Any enquiries relating to the application process should be directed to the Strategic Infrastructure Development Section of An Bord Pleanála (Tel. 01-8588100).

A person may question the validity of any decision by the Board on a proposed road development by way of an application for judicial review under the Rules of the Superior Courts (and in particular Order 84 of the Rules of the Superior Courts contained in S.I. No. 15 of 1986 as amended) and in accordance with sections 50, 50A and 50B of the Planning and Development Act 2000 (as amended).

Practical information on the review mechanism can also be accessed under the heading: "Legal Notices - Judicial Review Notice" on An Bord Pleanála website www.pleanala.ie. This information is also available on the Citizens Information Service website www.citizensinformation.ie.

Date of erection of site notice: 20/04/2023

Signed:

Aidan Gallagher

Head of Bus Connects Dublin Infrastructure,

**National Transport Authority** 

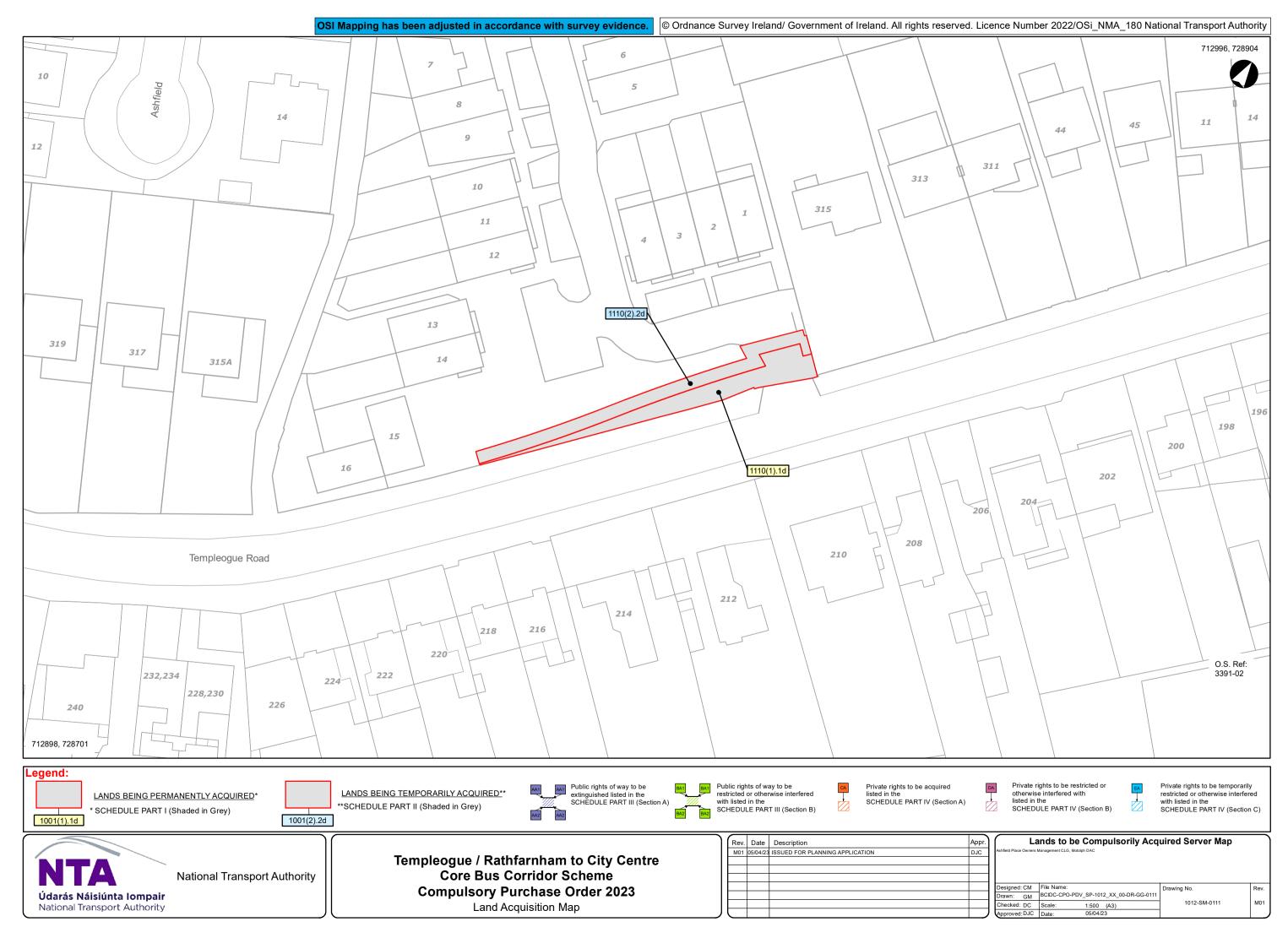
## SCHEDULE (EXTRACT) PART I

Lands Being Permanently Acquired

Number on map	Quantity	y, Description and	Owners or Reputed	Lessees or Reputed	Occupiers
deposited at	situation of land		Owners	Lessees	
NTA					
1110(1).1d	Area (Ha):	0.01234	Ashfield Place Owners	None	VARIOUS - SEE
	Area (m2):	123.4	Management CLG,		WEBSITE FOR
	Description:	House Garden	c/o Gallagher Property		DETAILS
	County:	Dublin	Management,		
	Address:	Green Area at	Broombridge Business		
		Ashfield Place,	Centre,		
		Templeogue Road,	288 Bannow Road,		
		Dublin 6W	Dublin 7,		
			D07PP9T		
			Motolph DAC,		
			Embassy House,		
			Ballsbridge,		
			Dublin 4		

# SCHEDULE (EXTRACT) PART II

F = -		0	Temporarny Acquired		
Number on map	Quantity, Description and		Owners or Reputed	Lessees or Reputed	Occupiers
deposited at	situ	ation of land	Owners	Lessees	
NTA					
1110(2).2d	Area (Ha):	0.01174	Ashfield Place Owners	None	VARIOUS - SEE
	Area (m2):	117.4	Management CLG,		WEBSITE FOR
	Description:	House Garden	c/o Gallagher Property		DETAILS
	County:	Dublin	Management,		
	Address:	Green Area at	Broombridge Business		
		Ashfield Place,	Centre,		
		Templeogue Road,	288 Bannow Road,		
		Dublin 6W	Dublin 7,		
			D07PP9T		
			Motolph DAC,		
			Embassy House,		
			Ballsbridge,		
			Dublin 4		









# TEMPLEOGUE / RATHFARNHAM TO CITY CENTRE CORE BUS CORRIDOR SCHEME COMPULSORY PURCHASE ORDER 2023 SITE NOTICE

NOTICE IS HEREBY GIVEN THAT THE NATIONAL TRANSPORT AUTHORITY HAS MADE:

## TEMPLEOGUE / RATHFARNHAM TO CITY CENTRE CORE BUS CORRIDOR SCHEME COMPULSORY PURCHASE ORDER 2023

WHICH IS BEING SUBMITTED TO AN BORD PLEANÁLA FOR CONFIRMATION

IF CONFIRMED, THIS ORDER WILL AUTHORISE THE NATIONAL TRANSPORT AUTHORITY TO ACQUIRE COMPULSORILY THE FOLLOWING LAND AS DESCRIBED IN PART I AND PART II OF THE SCHEDULE (SEE ACCOMPANYING EXTRACT) FOR THE PURPOSES OF CONSTRUCTION OF THE TEMPLEOGUE / RATHFARNHAM TO CITY CENTRE CORE BUS CORRIDOR SCHEME FOR THE PURPOSES OF FACILITATING PUBLIC TRANSPORT, AND TOGETHER WITH ALL ANCILLARY AND CONSEQUENTIAL WORKS ASSOCIATED THEREWITH.

A copy of the Order and of the maps referred to in it may be seen at:

National Transport Authority
Dún Scéine
Harcourt Lane
Dublin 2, D02 WT20

Opening Hours Monday to Friday 9:15 to 16:00 An Bord Pleanála, 64 Marlborough Street, Dublin 1, D01 V902

Opening Hours Monday to Friday 9:15 to 17:30

on working days between the times shown from Tuesday 25th of April to Tuesday 30th June 2023.

A copy of the Order and of the maps referred to in it are also available on the National Transport Authority website for the Templeogue / Rathfarnham to City Centre Core Bus Corridor Scheme at: www.templeoguerathfarnhamscheme.ie

Any objection to the Order should be made in writing to **An Bord Pleanála (Strategic Infrastructure Division)**, **64 Marlborough Street**, **Dublin 1**, **D01 V902**, so as to reach the said Board before **5.30pm on the 30<sup>th</sup> day** of **June 2023**.

Additional information in relation to the Templeogue / Rathfarnham to City Centre Core Bus Corridor Scheme including a copy of the Environmental Impact Assessment Report (EIAR) and the Natura Impact Statement (NIS) are also available at the above location for inspection and/or purchase (in the case of the EIAR/NIS) and for inspection and downloading on the above mentioned website. Submissions may be made in writing to An Bord Pleanála in relation to (i) the likely effects on the environment of the proposed road development, if carried out, (ii) the implications of the proposed road development, if carried out, for proper planning and sustainable development in the area in which it is proposed to situate the proposed road development, and (iii) the likely significant effects of the proposed road development on European Sites between **Tuesday 25**<sup>th</sup> **April** and **Tuesday 30**<sup>th</sup> **June 2023.** Any submissions/observations must be accompanied by a fee of €50 (except for certain prescribed bodies) and must be received by the Board not later than 5.30 p.m. on the 30<sup>th</sup> June 2023.

Such submissions/observations must also include the following information:

- The name of the person making the submission or observation, the name of the person acting on his or her behalf, if any, and the address to which any correspondence relating the application should be sent,
- The subject matter of the submission or observation, and
- The reasons, consideration and arguments on which the submission or observation is based in full (Article 217 of the Planning and Development Regulations 2001, as amended, refers)

Submissions/observations can also be made on the An Bord Pleanála website at the following address: <a href="https://online.pleanala.ie/en-ie/sid/observation">https://online.pleanala.ie/en-ie/sid/observation</a>. Any enquiries relating to the application process should be directed to the Strategic Infrastructure Development Section of An Bord Pleanála (Tel. 01-8588100).

A person may question the validity of any decision by the Board on a proposed road development by way of an application for judicial review under the Rules of the Superior Courts (and in particular Order 84 of the Rules of the Superior Courts contained in S.I. No. 15 of 1986 as amended) and in accordance with sections 50, 50A and 50B of the Planning and Development Act 2000 (as amended).

Practical information on the review mechanism can also be accessed under the heading: "Legal Notices - Judicial Review Notice" on An Bord Pleanála website www.pleanala.ie. This information is also available on the Citizens Information Service website www.citizensinformation.ie.

Date of erection of site notice: 20/04/2023

Signed:

Aidan Gallagher

Head of Bus Connects Dublin Infrastructure,

National Transport Authority

#### SCHEDULE (EXTRACT)

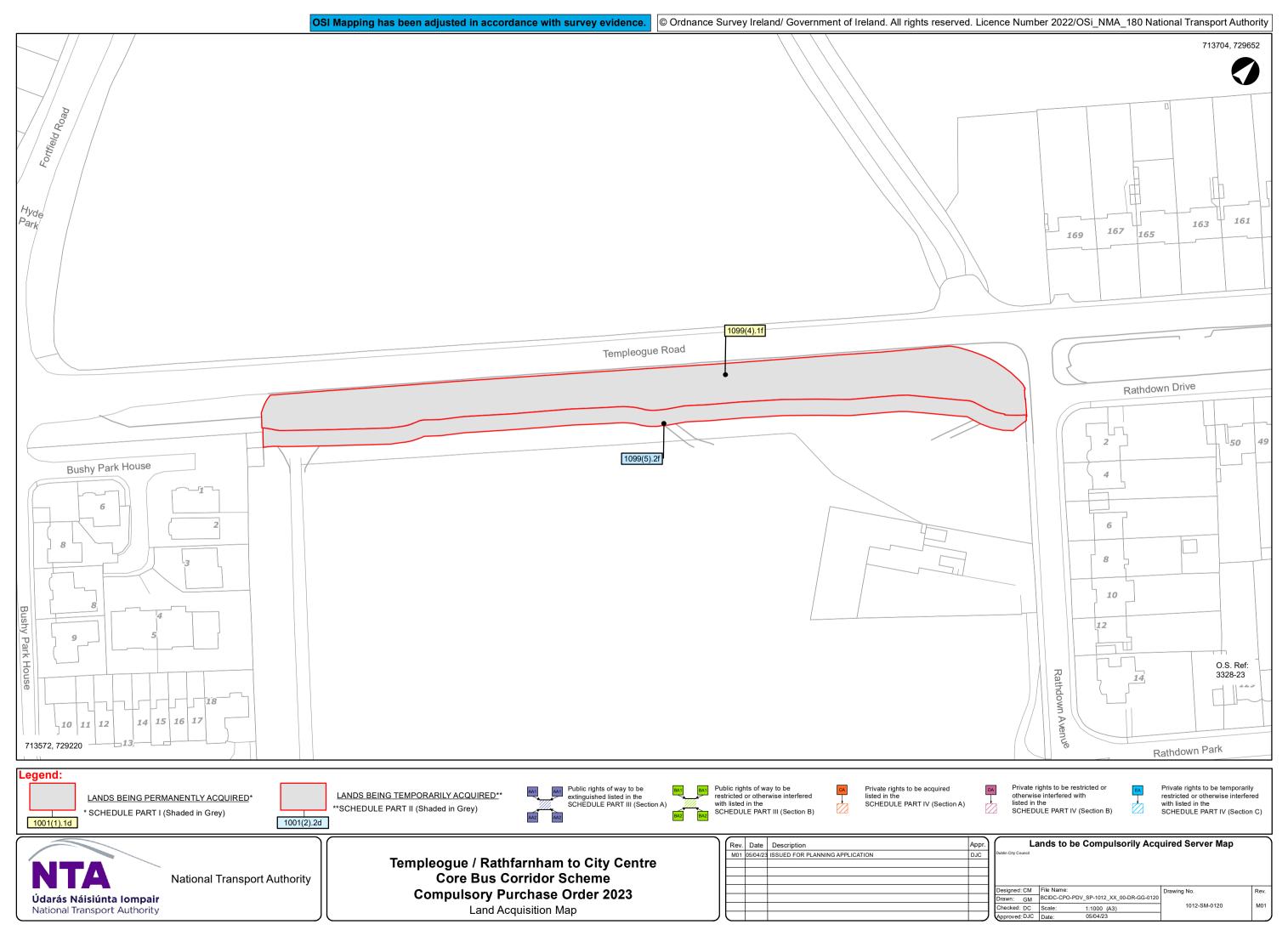
#### PART I

**Lands Being Permanently Acquired** 

Number on map deposited at NTA	,	y, Description and nation of land	Owners or Reputed Owners	Lessees or Reputed Lessees	Occupiers
1099(4).1f	Area (Ha): Area (m2): Description:	0.29916 2991.6 Recreational	Dublin City Council, Civic Offices, Wood Quay,	None	Owner(s)
	County: Address:	Dublin Bushy Park, Terenure, Dublin 6W	Dublin 8, D08 RF3F		

## SCHEDULE (EXTRACT) PART II

Number on map deposited at NTA	,	y, Description and nation of land	Owners or Reputed Owners	Lessees or Reputed Lessees	Occupiers
1099(5).2f	Area (Ha):	0.11909	Dublin City Council,	None	Owner(s)
	Area (m2):	1190.9	Civic Offices,		
	Description:	Recreational	Wood Quay,		
	County:	Dublin	Dublin 8,		
	Address:	Bushy Park,	D08 RF3F		
		Terenure, Dublin 6W			









Project Ireland
2040

# TEMPLEOGUE / RATHFARNHAM TO CITY CENTRE CORE BUS CORRIDOR SCHEME COMPULSORY PURCHASE ORDER 2023 SITE NOTICE

NOTICE IS HEREBY GIVEN THAT THE NATIONAL TRANSPORT AUTHORITY HAS MADE:

## TEMPLEOGUE / RATHFARNHAM TO CITY CENTRE CORE BUS CORRIDOR SCHEME COMPULSORY PURCHASE ORDER 2023

WHICH IS BEING SUBMITTED TO AN BORD PLEANÁLA FOR CONFIRMATION

IF CONFIRMED, THIS ORDER WILL AUTHORISE THE NATIONAL TRANSPORT AUTHORITY TO ACQUIRE COMPULSORILY THE FOLLOWING LAND AS DESCRIBED IN PART I AND PART II OF THE SCHEDULE (SEE ACCOMPANYING EXTRACT) FOR THE PURPOSES OF CONSTRUCTION OF THE TEMPLEOGUE / RATHFARNHAM TO CITY CENTRE CORE BUS CORRIDOR SCHEME FOR THE PURPOSES OF FACILITATING PUBLIC TRANSPORT, AND TOGETHER WITH ALL ANCILLARY AND CONSEQUENTIAL WORKS ASSOCIATED THEREWITH.

A copy of the Order and of the maps referred to in it may be seen at:

National Transport Authority
Dún Scéine
Harcourt Lane
Dublin 2, D02 WT20

Opening Hours Monday to Friday 9:15 to 16:00 An Bord Pleanála, 64 Marlborough Street, Dublin 1, D01 V902

Opening Hours Monday to Friday 9:15 to 17:30

on working days between the times shown from Tuesday 25th of April to Tuesday 30th June 2023.

A copy of the Order and of the maps referred to in it are also available on the National Transport Authority website for the Templeogue / Rathfarnham to City Centre Core Bus Corridor Scheme at: www.templeoguerathfarnhamscheme.ie

Any objection to the Order should be made in writing to **An Bord Pleanála (Strategic Infrastructure Division)**, **64 Marlborough Street**, **Dublin 1**, **D01 V902**, so as to reach the said Board before **5.30pm on the 30<sup>th</sup> day** of **June 2023**.

Additional information in relation to the Templeogue / Rathfarnham to City Centre Core Bus Corridor Scheme including a copy of the Environmental Impact Assessment Report (EIAR) and the Natura Impact Statement (NIS) are also available at the above location for inspection and/or purchase (in the case of the EIAR/NIS) and for inspection and downloading on the above mentioned website. Submissions may be made in writing to An Bord Pleanála in relation to (i) the likely effects on the environment of the proposed road development, if carried out, (ii) the implications of the proposed road development, if carried out, for proper planning and sustainable development in the area in which it is proposed to situate the proposed road development, and (iii) the likely significant effects of the proposed road development on European Sites between **Tuesday 25**th **April** and **Tuesday 30**th **June 2023**. Any submissions/observations must be accompanied by a fee of €50 (except for certain prescribed bodies) and must be received by the Board not later than 5.30 p.m. on the 30th June 2023.

Such submissions/observations must also include the following information:

- The name of the person making the submission or observation, the name of the person acting on his or her behalf, if any, and the address to which any correspondence relating the application should be sent,
- The subject matter of the submission or observation, and
- The reasons, consideration and arguments on which the submission or observation is based in full (Article 217 of the Planning and Development Regulations 2001, as amended, refers)

Submissions/observations can also be made on the An Bord Pleanála website at the following address: <a href="https://online.pleanala.ie/en-ie/sid/observation">https://online.pleanala.ie/en-ie/sid/observation</a>. Any enquiries relating to the application process should be directed to the Strategic Infrastructure Development Section of An Bord Pleanála (Tel. 01-8588100).

A person may question the validity of any decision by the Board on a proposed road development by way of an application for judicial review under the Rules of the Superior Courts (and in particular Order 84 of the Rules of the Superior Courts contained in S.I. No. 15 of 1986 as amended) and in accordance with sections 50, 50A and 50B of the Planning and Development Act 2000 (as amended).

Practical information on the review mechanism can also be accessed under the heading: "Legal Notices - Judicial Review Notice" on An Bord Pleanála website www.pleanala.ie. This information is also available on the Citizens Information Service website <a href="www.citizensinformation.ie">www.citizensinformation.ie</a>.

Date of erection of site notice: 20/04/2023

Signed:

Aidan Gallagher

Head of Bus Connects Dublin Infrastructure,

National Transport Authority

#### SCHEDULE (EXTRACT)

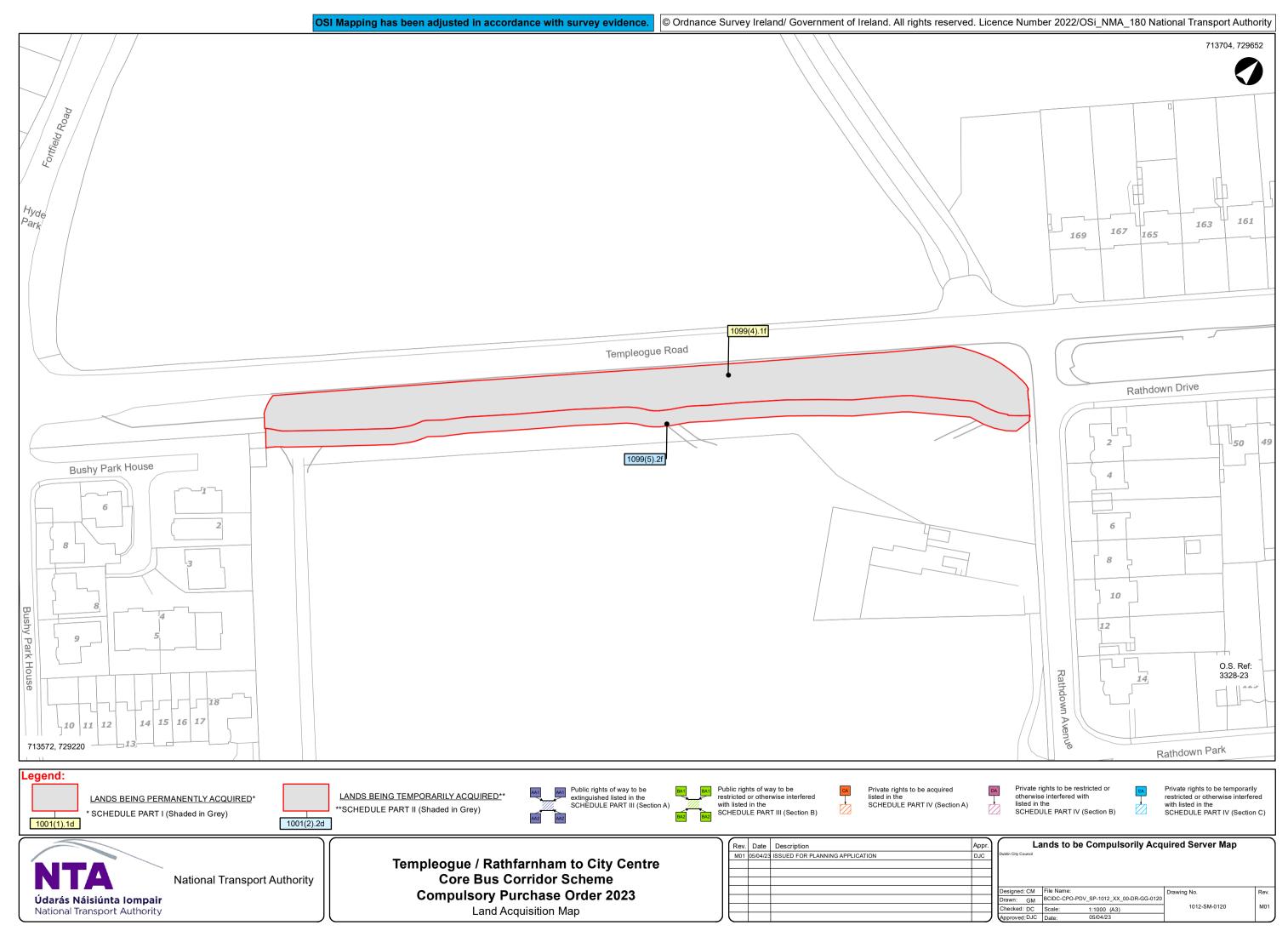
PART I

**Lands Being Permanently Acquired** 

Number on map deposited at NTA		y, Description and aation of land	Owners or Reputed Owners	Lessees or Reputed Lessees	Occupiers
1099(4).1f	Area (Ha): Area (m2): Description: County: Address:	0.29916 2991.6 Recreational Dublin Bushy Park, Terenure, Dublin 6W	Dublin City Council, Civic Offices, Wood Quay, Dublin 8, D08 RF3F	None	Owner(s)

## SCHEDULE (EXTRACT) PART II

Number on map deposited at NTA		y, Description and nation of land	Owners or Reputed Owners	Lessees or Reputed Lessees	Occupiers
1099(5).2f	Area (Ha): Area (m2): Description: County: Address:	0.11909 1190.9 Recreational Dublin Bushy Park, Terenure, Dublin 6W	Dublin City Council, Civic Offices, Wood Quay, Dublin 8, D08 RF3F	None	Owner(s)









# TEMPLEOGUE / RATHFARNHAM TO CITY CENTRE CORE BUS CORRIDOR SCHEME COMPULSORY PURCHASE ORDER 2023 SITE NOTICE

NOTICE IS HEREBY GIVEN THAT THE NATIONAL TRANSPORT AUTHORITY HAS MADE:

## TEMPLEOGUE / RATHFARNHAM TO CITY CENTRE CORE BUS CORRIDOR SCHEME COMPULSORY PURCHASE ORDER 2023

WHICH IS BEING SUBMITTED TO AN BORD PLEANÁLA FOR CONFIRMATION

IF CONFIRMED, THIS ORDER WILL AUTHORISE THE NATIONAL TRANSPORT AUTHORITY TO ACQUIRE COMPULSORILY THE FOLLOWING LAND AS DESCRIBED IN PART I OF THE SCHEDULE (SEE ACCOMPANYING EXTRACT) FOR THE PURPOSES OF CONSTRUCTION OF THE TEMPLEOGUE / RATHFARNHAM TO CITY CENTRE CORE BUS CORRIDOR SCHEME FOR THE PURPOSES OF FACILITATING PUBLIC TRANSPORT, AND TOGETHER WITH ALL ANCILLARY AND CONSEQUENTIAL WORKS ASSOCIATED THEREWITH.

A copy of the Order and of the maps referred to in it may be seen at:

National Transport Authority
Dún Scéine
Harcourt Lane
Dublin 2, D02 WT20

Opening Hours Monday to Friday 9:15 to 16:00 An Bord Pleanála, 64 Marlborough Street, Dublin 1, D01 V902

Opening Hours Monday to Friday 9:15 to 17:30

on working days between the times shown from Tuesday 25th of April to Tuesday 30th June 2023.

A copy of the Order and of the maps referred to in it are also available on the National Transport Authority website for the Templeogue / Rathfarnham to City Centre Core Bus Corridor Scheme at: <a href="https://www.templeoguerathfarnhamscheme.ie">www.templeoguerathfarnhamscheme.ie</a>

Any objection to the Order should be made in writing to **An Bord Pleanála** (Strategic Infrastructure Division), 64 Marlborough Street, Dublin 1, D01 V902, so as to reach the said Board before 5.30pm on the 30<sup>th</sup> day of June 2023.

Additional information in relation to the Templeogue / Rathfarnham to City Centre Core Bus Corridor Scheme including a copy of the Environmental Impact Assessment Report (EIAR) and the Natura Impact Statement (NIS) are also available at the above location for inspection and/or purchase (in the case of the EIAR/NIS) and for inspection and downloading on the above mentioned website. Submissions may be made in writing to An Bord Pleanála in relation to (i) the likely effects on the environment of the proposed road development, if carried out, (ii) the implications of the proposed road development, if carried out, for proper planning and sustainable development in the area in which it is proposed to situate the proposed road development, and (iii) the likely significant effects of the proposed road development on European Sites between **Tuesday 25**th **April** and **Tuesday 30**th **June 2023.** Any submissions/observations must be accompanied by a fee of €50 (except for certain prescribed bodies) and must be received by the Board not later than 5.30 p.m. on the 30th June 2023.

Such submissions/observations must also include the following information:

- The name of the person making the submission or observation, the name of the person acting on his or her behalf, if any, and the address to which any correspondence relating the application should be sent,
- The subject matter of the submission or observation, and
- The reasons, consideration and arguments on which the submission or observation is based in full (Article 217 of the Planning and Development Regulations 2001, as amended, refers)

Submissions/observations can also be made on the An Bord Pleanála website at the following address: <a href="https://online.pleanala.ie/en-ie/sid/observation">https://online.pleanala.ie/en-ie/sid/observation</a>. Any enquiries relating to the application process should be directed to the Strategic Infrastructure Development Section of An Bord Pleanála (Tel. 01-8588100).

A person may question the validity of any decision by the Board on a proposed road development by way of an application for judicial review under the Rules of the Superior Courts (and in particular Order 84 of the Rules of the Superior Courts contained in S.I. No. 15 of 1986 as amended) and in accordance with sections 50, 50A and 50B of the Planning and Development Act 2000 (as amended).

Practical information on the review mechanism can also be accessed under the heading: "Legal Notices - Judicial Review Notice" on An Bord Pleanála website www.pleanala.ie. This information is also available on the Citizens Information Service website www.citizensinformation.ie.

Signed:

Aidan Gallagher

Head of Bus Connects Dublin Infrastructure,

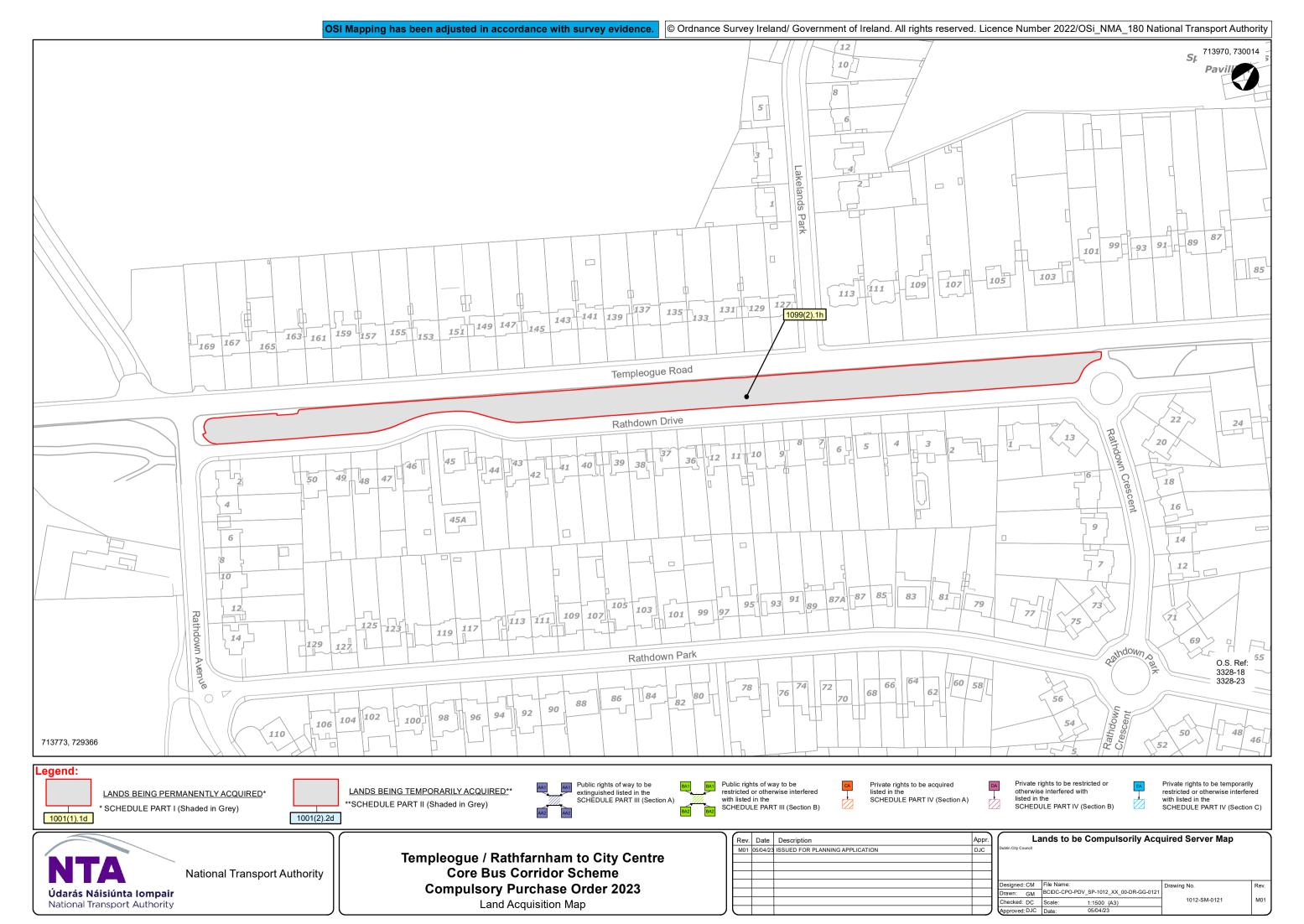
National Transport Authority

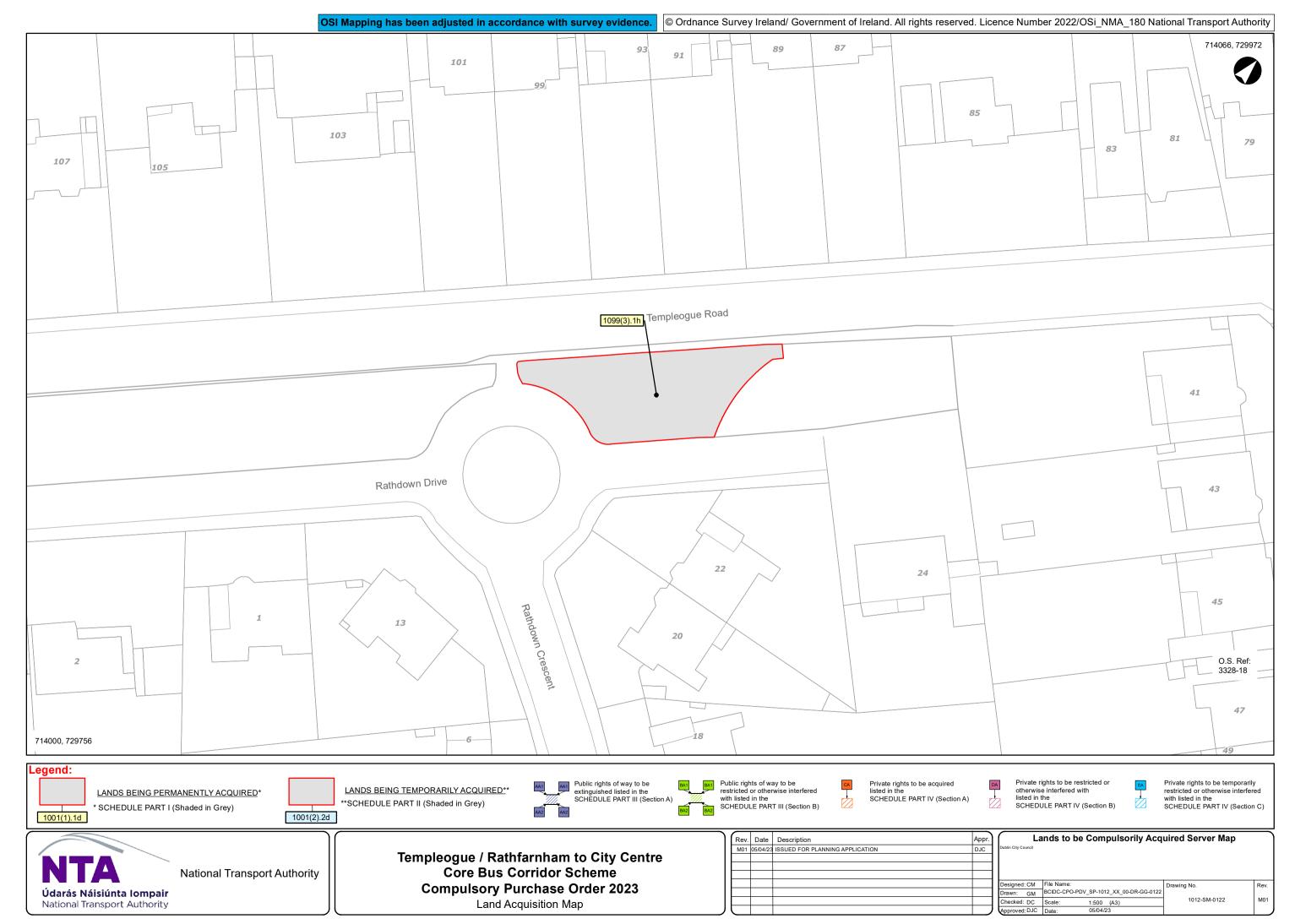
#### SCHEDULE (EXTRACT)

PART I
Lands Being Permanently Acquired

Date of erection of site notice: 20/04/2023

Number on map deposited at NTA	,	y, Description and nation of land	Owners or Reputed Owners	Lessees or Reputed Lessees	Occupiers
1099(2).1h	Area (Ha): Area (m2): Description: County: Address:	0.53459 5345.9 Zoned Dublin Green Area at Rathdown Drive, Terenure, Dublin 6W	Dublin City Council, Civic Offices, Wood Quay, Dublin 8, D08 RF3F	None	Owner(s)
1099(3).1h	Area (Ha): Area (m2): Description: County: Address:	0.04033 403.3 Zoned Dublin Green Area at Rathdown Drive, Terenure, Dublin 6W	Dublin City Council, Civic Offices, Wood Quay, Dublin 8, D08 RF3F	None	Owner(s)











# TEMPLEOGUE / RATHFARNHAM TO CITY CENTRE CORE BUS CORRIDOR SCHEME COMPULSORY PURCHASE ORDER 2023 SITE NOTICE

NOTICE IS HEREBY GIVEN THAT THE NATIONAL TRANSPORT AUTHORITY HAS MADE:

## TEMPLEOGUE / RATHFARNHAM TO CITY CENTRE CORE BUS CORRIDOR SCHEME COMPULSORY PURCHASE ORDER 2023

WHICH IS BEING SUBMITTED TO AN BORD PLEANÁLA FOR CONFIRMATION

IF CONFIRMED, THIS ORDER WILL AUTHORISE THE NATIONAL TRANSPORT AUTHORITY TO ACQUIRE COMPULSORILY THE FOLLOWING LAND AS DESCRIBED IN PART I OF THE SCHEDULE (SEE ACCOMPANYING EXTRACT) FOR THE PURPOSES OF CONSTRUCTION OF THE TEMPLEOGUE / RATHFARNHAM TO CITY CENTRE CORE BUS CORRIDOR SCHEME FOR THE PURPOSES OF FACILITATING PUBLIC TRANSPORT, AND TOGETHER WITH ALL ANCILLARY AND CONSEQUENTIAL WORKS ASSOCIATED THEREWITH.

A copy of the Order and of the maps referred to in it may be seen at:

National Transport Authority
Dún Scéine
Harcourt Lane
Dublin 2, D02 WT20

Opening Hours Monday to Friday 9:15 to 16:00 An Bord Pleanála, 64 Marlborough Street, Dublin 1, D01 V902

Opening Hours Monday to Friday 9:15 to 17:30

on working days between the times shown from Tuesday 25th of April to Tuesday 30th June 2023.

A copy of the Order and of the maps referred to in it are also available on the National Transport Authority website for the Templeogue / Rathfarnham to City Centre Core Bus Corridor Scheme at: www.templeoguerathfarnhamscheme.ie

Any objection to the Order should be made in writing to **An Bord Pleanála** (Strategic Infrastructure Division), 64 Marlborough Street, Dublin 1, D01 V902, so as to reach the said Board before 5.30pm on the 30<sup>th</sup> day of June 2023.

Additional information in relation to the Templeogue / Rathfarnham to City Centre Core Bus Corridor Scheme including a copy of the Environmental Impact Assessment Report (EIAR) and the Natura Impact Statement (NIS) are also available at the above location for inspection and/or purchase (in the case of the EIAR/NIS) and for inspection and downloading on the above mentioned website. Submissions may be made in writing to An Bord Pleanála in relation to (i) the likely effects on the environment of the proposed road development, if carried out, (ii) the implications of the proposed road development, if carried out, for proper planning and sustainable development in the area in which it is proposed to situate the proposed road development, and (iii) the likely significant effects of the proposed road development on European Sites between **Tuesday 25**th **April** and **Tuesday 30**th **June 2023**. Any submissions/observations must be accompanied by a fee of €50 (except for certain prescribed bodies) and must be received by the Board not later than 5.30 p.m. on the 30th June 2023.

Such submissions/observations must also include the following information:

- The name of the person making the submission or observation, the name of the person acting on his or her behalf, if any, and the address to which any correspondence relating the application should be sent,
- The subject matter of the submission or observation, and
- The reasons, consideration and arguments on which the submission or observation is based in full (Article 217 of the Planning and Development Regulations 2001, as amended, refers)

Submissions/observations can also be made on the An Bord Pleanála website at the following address: <a href="https://online.pleanala.ie/en-ie/sid/observation">https://online.pleanala.ie/en-ie/sid/observation</a>. Any enquiries relating to the application process should be directed to the Strategic Infrastructure Development Section of An Bord Pleanála (Tel. 01-8588100).

A person may question the validity of any decision by the Board on a proposed road development by way of an application for judicial review under the Rules of the Superior Courts (and in particular Order 84 of the Rules of the Superior Courts contained in S.I. No. 15 of 1986 as amended) and in accordance with sections 50, 50A and 50B of the Planning and Development Act 2000 (as amended).

Practical information on the review mechanism can also be accessed under the heading: "Legal Notices - Judicial Review Notice" on An Bord Pleanála website www.pleanala.ie. This information is also available on the Citizens Information Service website www.citizensinformation.ie.

Signed:

Aidan Gallagher

Head of Bus Connects Dublin Infrastructure,


National Transport Authority

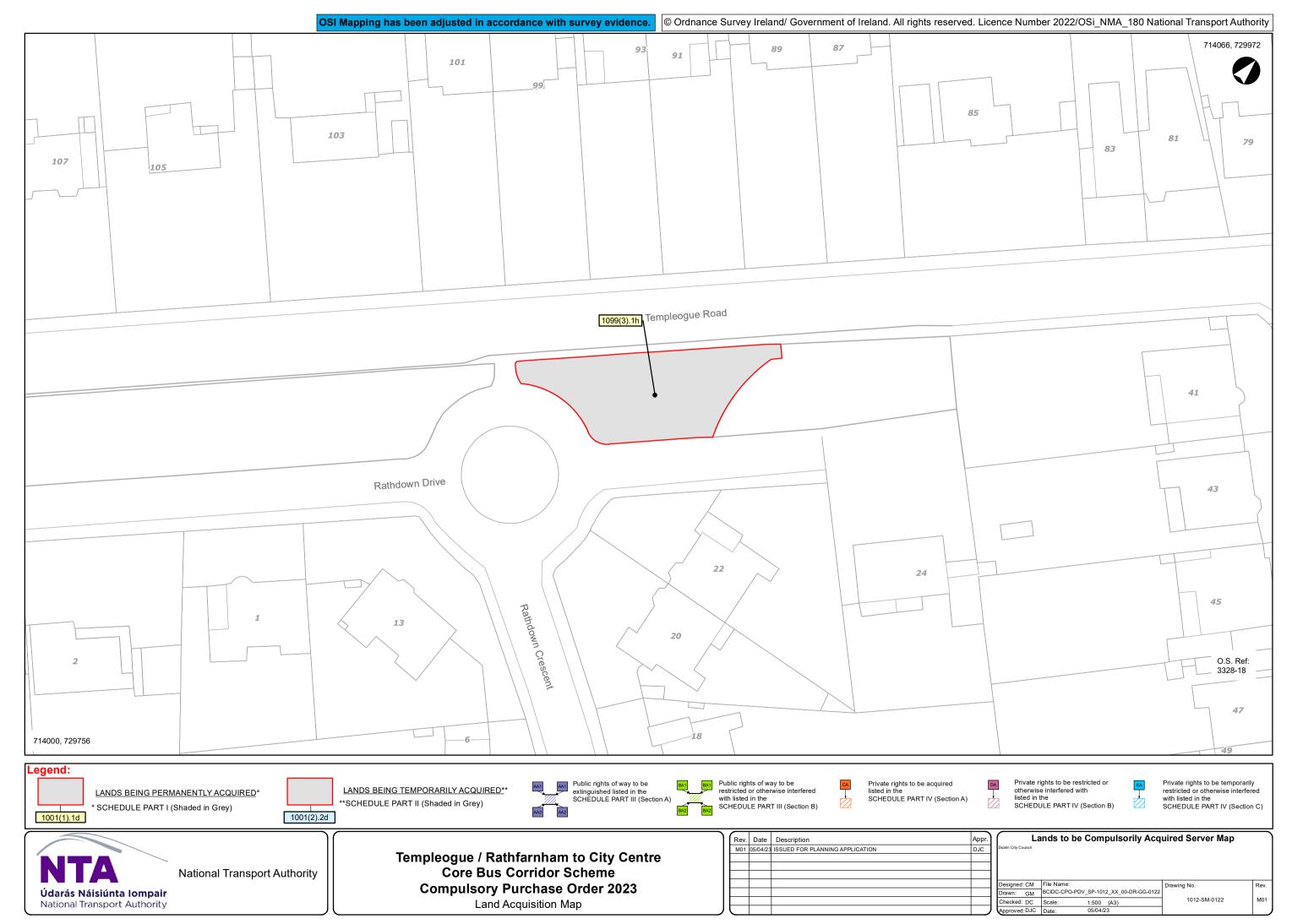
#### SCHEDULE (EXTRACT)

PART I
Lands Being Permanently Acquired

Date of erection of site notice: 20/04/2023

Number on map deposited at NTA	,	y, Description and nation of land	Owners or Reputed Owners	Lessees or Reputed Lessees	Occupiers
1099(2).1h	Area (Ha): Area (m2): Description: County: Address:	0.53459 5345.9 Zoned Dublin Green Area at Rathdown Drive, Terenure, Dublin 6W	Dublin City Council, Civic Offices, Wood Quay, Dublin 8, D08 RF3F	None	Owner(s)
1099(3).1h	Area (Ha): Area (m2): Description: County: Address:	0.04033 403.3 Zoned Dublin Green Area at Rathdown Drive, Terenure, Dublin 6W	Dublin City Council, Civic Offices, Wood Quay, Dublin 8, D08 RF3F	None	Owner(s)













# NOTICE OF EXTINGUISHMENT OF EXISTING PUBLIC RIGHT OF WAY

#### SITE NOTICE

NOTICE IS HEREBY GIVEN THAT THE NATIONAL TRANSPORT AUTHORITY HAS MADE:

## TEMPLEOGUE / RATHFARNHAM TO CITY CENTRE CORE BUS CORRIDOR SCHEME COMPULSORY PURCHASE ORDER 2023

WHICH IS BEING SUBMITTED TO AN BORD PLEANÁLA FOR CONFIRMATION

IF CONFIRMED, THIS ORDER WILL AUTHORISE THE NATIONAL TRANSPORT AUTHORITY TO EXTINGUISH THE FOLLOWING PUBLIC RIGHT OF WAY AS DESCRIBED IN PART III (SECTION A) OF THE SCHEDULE (EXTRACT BELOW).

# SCHEDULE (EXTRACT) PART III (Section A)

Reference on the deposited	Description of public rights of way to be extinguished
map at the nominated office	
locations or NTA website	
AC	All rights over that section of the public right of way on Templeogue Road
	adjacent to Rathdown Drive in the County of Dublin and between the lines
	AC1 and AC2, shown coloured purple on the Deposit Map reference 1012-
	DM-0019.

A copy of the Order and of the maps referred to in it are also available on the National Transport Authority website for the Templeogue / Rathfarnham to City Centre Core Bus Corridor Scheme at: www.templeoguerathfarnhamscheme.ie

Any objection to the order should be made in writing to An Bord Pleanála (Strategic Infrastructure Division), 64 Marlborough Street, Dublin 1, D01 V902, so as to reach the said Board before 5.30pm on the 30<sup>th</sup> day of June 2023.

Additional information in relation to the Templeogue / Rathfarnham to City Centre Core Bus Corridor Scheme including a copy of the Environmental Impact Assessment Report (EIAR) and the Natura Impact Statement (NIS) are also available at the above location for inspection and/or purchase (in the case of the EIAR/NIS) and for inspection and downloading on the above mentioned website. Submissions/observations may be made in writing to An Bord Pleanála in relation to (i) the likely effects on the environment of the proposed road development, if carried out, (ii) the implications of the proposed road development, if carried out, for proper planning and sustainable development in the area in which it is proposed to situate the proposed road development, and (iii) the likely significant effects of the proposed road development on a European site between **Tuesday 25<sup>th</sup> April** and **Tuesday 30<sup>th</sup> June 2023.** 

Any submissions/observations must be accompanied by a fee of €50 (except for certain prescribed bodies) and must be received by the Board not later than 5.30 p.m. on the 30<sup>th</sup> June 2023.

Such submissions/observations must also include the following information:

- The name of the person making the submission or observation, the name of the person acting on his or her behalf, if any, and the address to which any correspondence relating the application should be sent,
- The subject matter of the submission or observation, and
- The reasons, consideration and arguments on which the submission or observation is based in full (Article 217 of the Planning and Development Regulations 2001, as amended, refers)

Submissions/observations can also be made on the An Bord Pleanála website at the following address: <a href="https://online.pleanala.ie/en-ie/sid/observations">https://online.pleanala.ie/en-ie/sid/observations</a>. Any enquiries relating to the application process should be directed to the Strategic Infrastructure Development Section of An Bord Pleanála (Tel. 01-8588100).

A person may question the validity of any decision by the Board on a proposed road development by way of an application for judicial review under the Rules of the Superior Courts (and in particular Order 84 of the Rules of the Superior Courts contained in S.I. No. 15 of 1986 as amended) and in accordance with sections 50, 50A and 50B of the Planning and Development Act 2000 (as amended).

Practical information on the review mechanism can also be accessed under the heading: "Legal Notices - Judicial Review Notice" on An Bord Pleanála website www.pleanala.ie. This information is also available on the Citizens Information Service website <a href="www.citizensinformation.ie">www.citizensinformation.ie</a>.

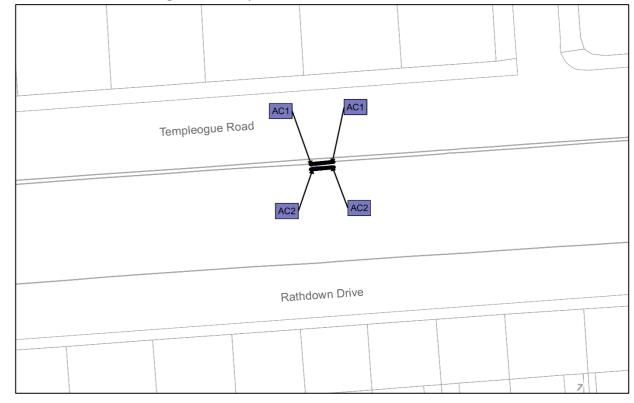
Date of erection of site notice: 20/04/2023

Signed:

Aidan Gallagher

Head of Bus Connects Dublin Infrastructure,

**National Transport Authority** 





Public rights of way to be extinguished listed in the SCHEDULE PART III (Section A)







# TEMPLEOGUE / RATHFARNHAM TO CITY CENTRE CORE BUS CORRIDOR SCHEME COMPULSORY PURCHASE ORDER 2023 SITE NOTICE

NOTICE IS HEREBY GIVEN THAT THE NATIONAL TRANSPORT AUTHORITY HAS MADE:

## TEMPLEOGUE / RATHFARNHAM TO CITY CENTRE CORE BUS CORRIDOR SCHEME COMPULSORY PURCHASE ORDER 2023

WHICH IS BEING SUBMITTED TO AN BORD PLEANÁLA FOR CONFIRMATION

IF CONFIRMED, THIS ORDER WILL AUTHORISE THE NATIONAL TRANSPORT AUTHORITY TO ACQUIRE COMPULSORILY THE FOLLOWING LAND AS DESCRIBED IN PART I OF THE SCHEDULE (SEE ACCOMPANYING EXTRACT) FOR THE PURPOSES OF CONSTRUCTION OF THE TEMPLEOGUE / RATHFARNHAM TO CITY CENTRE CORE BUS CORRIDOR SCHEME FOR THE PURPOSES OF FACILITATING PUBLIC TRANSPORT, AND TOGETHER WITH ALL ANCILLARY AND CONSEQUENTIAL WORKS ASSOCIATED THEREWITH.

A copy of the Order and of the maps referred to in it may be seen at:

National Transport Authority
Dún Scéine
Harcourt Lane
Dublin 2, D02 WT20

Opening Hours Monday to Friday 9:15 to 16:00 An Bord Pleanála, 64 Marlborough Street, Dublin 1, D01 V902

Opening Hours Monday to Friday 9:15 to 17:30

on working days between the times shown from Tuesday 25th of April to Tuesday 30th June 2023.

A copy of the Order and of the maps referred to in it are also available on the National Transport Authority website for the Templeogue / Rathfarnham to City Centre Core Bus Corridor Scheme at: <a href="https://www.templeoguerathfarnhamscheme.ie">www.templeoguerathfarnhamscheme.ie</a>

Any objection to the Order should be made in writing to **An Bord Pleanála** (Strategic Infrastructure Division), 64 Marlborough Street, Dublin 1, D01 V902, so as to reach the said Board before 5.30pm on the 30<sup>th</sup> day of June 2023.

Additional information in relation to the Templeogue / Rathfarnham to City Centre Core Bus Corridor Scheme including a copy of the Environmental Impact Assessment Report (EIAR) and the Natura Impact Statement (NIS) are also available at the above location for inspection and/or purchase (in the case of the EIAR/NIS) and for inspection and downloading on the above mentioned website. Submissions may be made in writing to An Bord Pleanála in relation to (i) the likely effects on the environment of the proposed road development, if carried out, (ii) the implications of the proposed road development, if carried out, for proper planning and sustainable development in the area in which it is proposed to situate the proposed road development, and (iii) the likely significant effects of the proposed road development on European Sites between **Tuesday 25**th **April** and **Tuesday 30**th **June 2023.** Any submissions/observations must be accompanied by a fee of €50 (except for certain prescribed bodies) and must be received by the Board not later than 5.30 p.m. on the 30th June 2023.

Such submissions/observations must also include the following information:

- The name of the person making the submission or observation, the name of the person acting on his or her behalf, if any, and the address to which any correspondence relating the application should be sent,
- The subject matter of the submission or observation, and
- The reasons, consideration and arguments on which the submission or observation is based in full (Article 217 of the Planning and Development Regulations 2001, as amended, refers)

Submissions/observations can also be made on the An Bord Pleanála website at the following address: <a href="https://online.pleanala.ie/en-ie/sid/observation">https://online.pleanala.ie/en-ie/sid/observation</a>. Any enquiries relating to the application process should be directed to the Strategic Infrastructure Development Section of An Bord Pleanála (Tel. 01-8588100).

A person may question the validity of any decision by the Board on a proposed road development by way of an application for judicial review under the Rules of the Superior Courts (and in particular Order 84 of the Rules of the Superior Courts contained in S.I. No. 15 of 1986 as amended) and in accordance with sections 50, 50A and 50B of the Planning and Development Act 2000 (as amended).

Practical information on the review mechanism can also be accessed under the heading: "Legal Notices - Judicial Review Notice" on An Bord Pleanála website www.pleanala.ie. This information is also available on the Citizens Information Service website www.citizensinformation.ie.

Signed:

Aidan Gallagher

Head of Bus Connects Dublin Infrastructure,

National Transport Authority

#### SCHEDULE (EXTRACT)

PART I
Lands Being Permanently Acquired

Date of erection of site notice: 20/04/2023

Number on map deposited at		y, Description and nation of land	Owners or Reputed Owners	Lessees or Reputed Lessees	Occupiers
NTA					
1099(2).1h	Area (Ha): Area (m2): Description: County: Address:	0.53459 5345.9 Zoned Dublin Green Area at Rathdown Drive, Terenure, Dublin 6W	Dublin City Council, Civic Offices, Wood Quay, Dublin 8, D08 RF3F	None	Owner(s)
1099(3).1h	Area (Ha): Area (m2): Description: County: Address:	0.04033 403.3 Zoned Dublin Green Area at Rathdown Drive, Terenure, Dublin 6W	Dublin City Council, Civic Offices, Wood Quay, Dublin 8, D08 RF3F	None	Owner(s)

