Templeogue/Rathfarnham to City Centre Core Bus Corridor Scheme April 2023

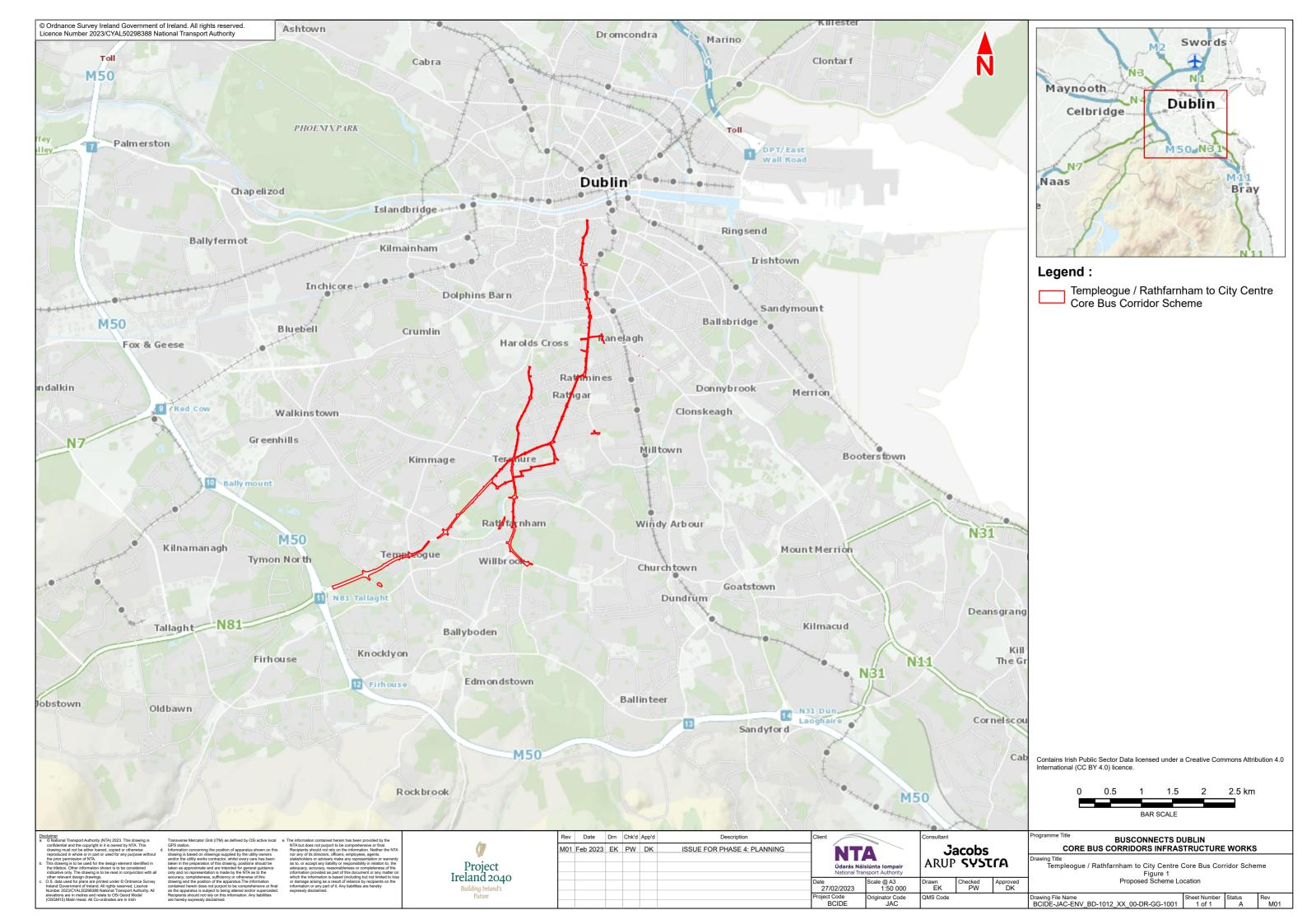
Natura Impact Statement

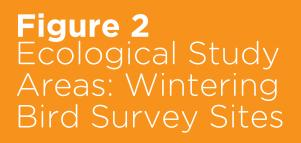
**NIS Figures 1-5** 



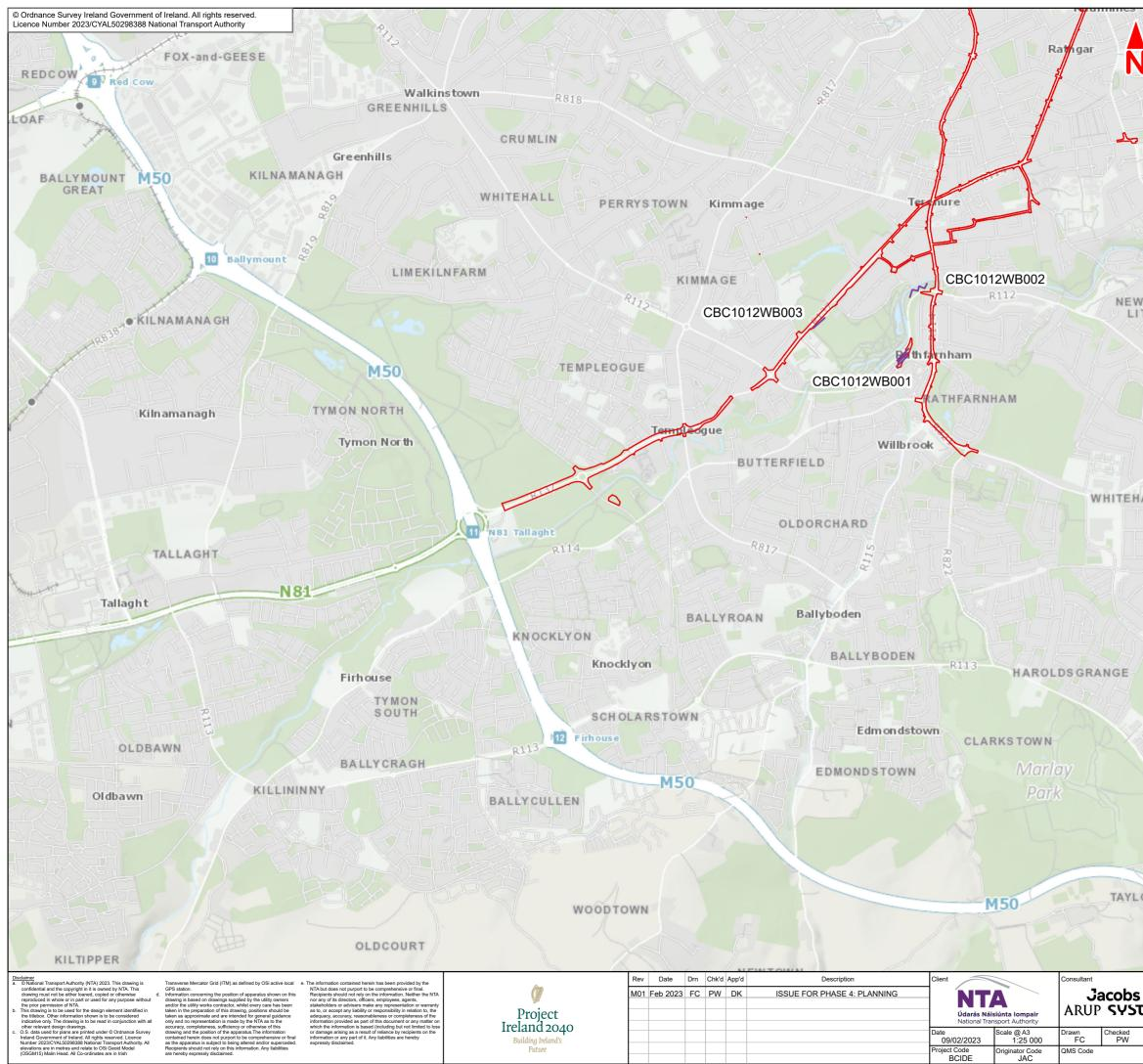
## **Figure 1** Proposed Scheme Location





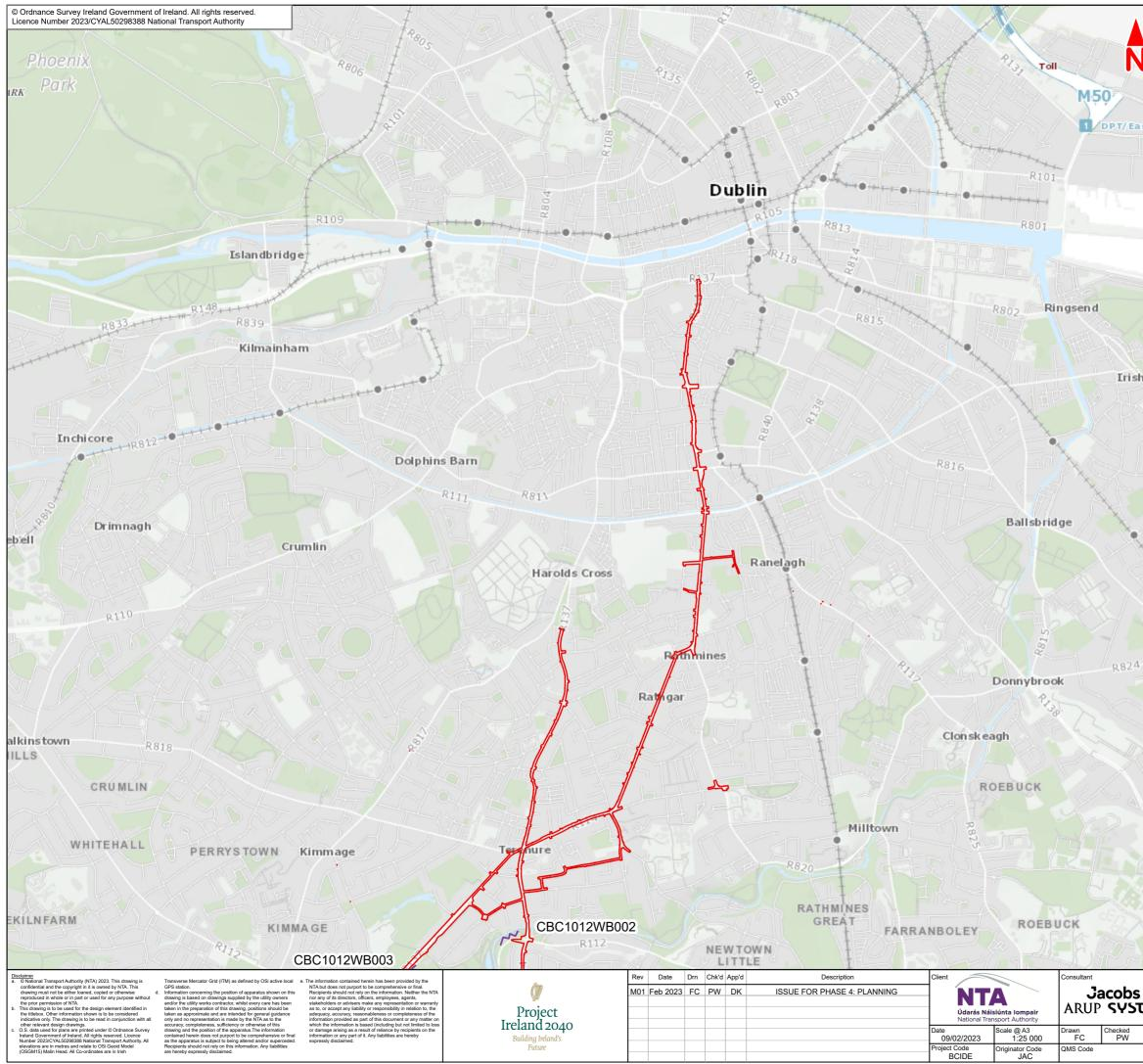






	almerston Chapelizod Ballyfermot wm Dolphins barn Sandymot Sandymot Sandymot Sandymot Sandymot Sandymot Sandymot Sandymot Sandymot Sandymot Sandymot Sandymot Sandymot Sandymot Sandymot Sandymot Boote Tymon Rathfarnhain North 1 Churchtown N Tallaght Ballybod en town M50 Rockbrook
NTOWN	Lenned
TTLE	Legend :
	Templeogue / Rathfarnham to City Centre Core Bus Corridor Scheme
	—— Wintering Bird Survey Transects
142	
150	
ALL	
In	
A# _	
1	
2L	This drawing is not to be used in whole or in part other than for the intended purpose
ORSGR	and project as defined on this drawing. Contains Irish Public Sector Data licensed under a Creative Commons Attribution 4.0 International (CC BY 4.0) licence.
	0 0.2 0.4 0.6 0.8 1 km
4-1	BAR SCALE
	Programme Title BUSCONNECTS DUBLIN
	CORE BUS CORRIDORS INFRASTRUCTURE WORKS Drawing Title
	Templeogue / Rathfarnham to City Centre Core Bus Corridor Scheme Figure 2
Approved DK	Ecological Study Areas: Wintering Bird Transect Routes

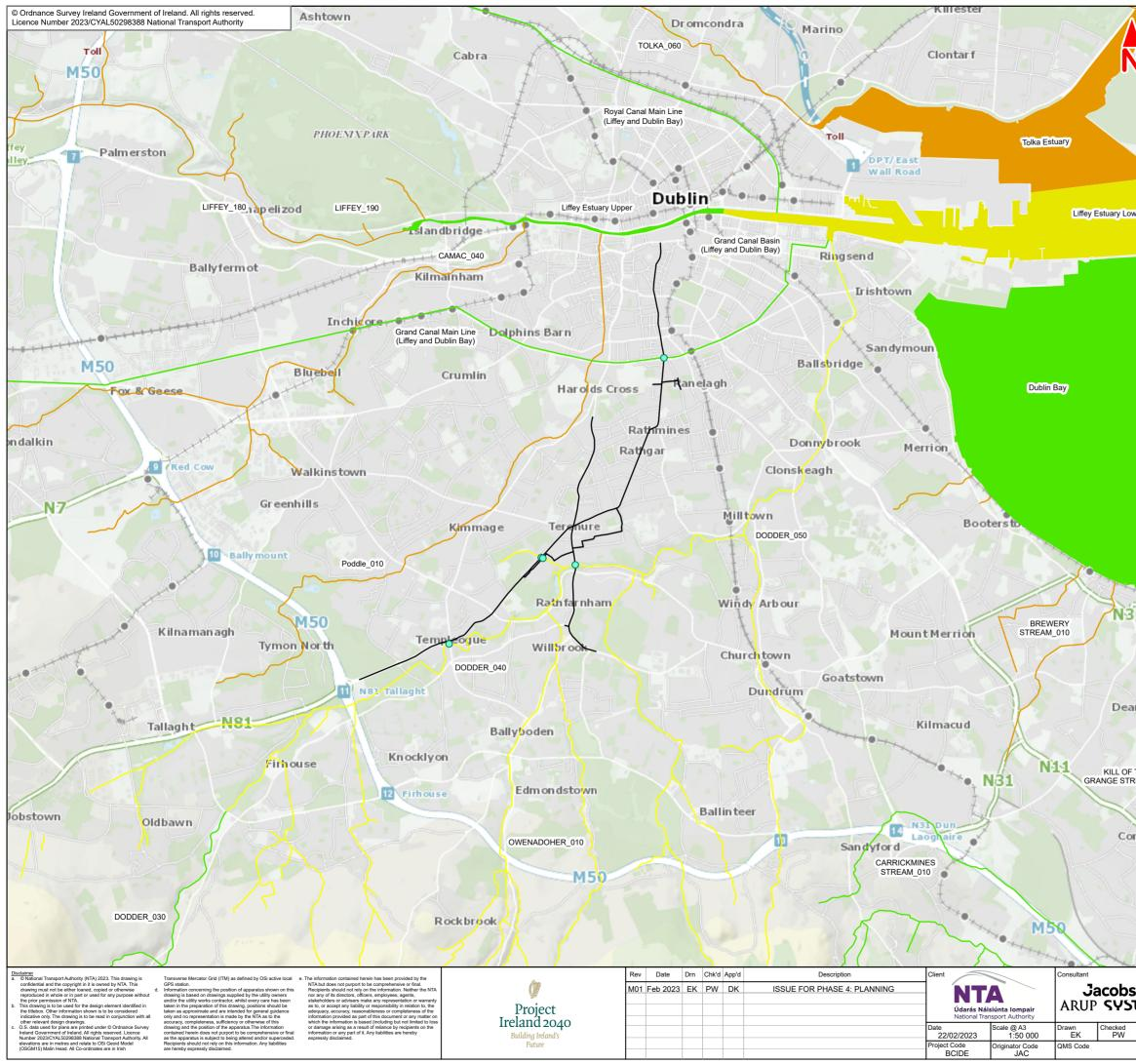
	Sheet Number	Status	Rev
BCIDE-JAC-ENV_BD-1012_XX_00-DR-GG-1301	1 of 2	A	M01



ast Wall R	almerston Chapelizod Ballyfermot Dolphins Darn Sandymou ox & Geese alkin Greenhills Clonskeagh Boote Tymon Rathfarnham North 1 Churchtown N Tallaght Ballyboden town Ballinteer N3 Rockbrook
35	Legend :
OH	Templeogue / Rathfarnham to City Centre
XX	Core Bus Corridor Scheme
htown	—— Wintering Bird Survey Transects
Sandyi	
R110	
	This drawing is not to be used in whole or in part other than for the intended purpose and project as defined on this drawing. Contains Irish Public Sector Data licensed under a Creative Commons Attribution 4.0 International (CC BY 4.0) licence.
	0 0.2 0.4 0.6 0.8 1 km
The	BAR SCALE
	Programme Title BUSCONNECTS DUBLIN CORE BUS CORRIDORS INFRASTRUCTURE WORKS
τία	Drawing Title Templeogue / Rathfarnham to City Centre Core Bus Corridor Scheme
Approved	Figure 2 Ecological Study Areas: Wintering Bird Transect Routes
DK	Drawing File Name         Sheet Number         Status         Rev           BCIDE-JAC-ENV         BD-1012         XX         00-DR-GG-1302         2 of 2         A         M01

## **Figure 3** Hydrological Connectivity to the Proposed Scheme

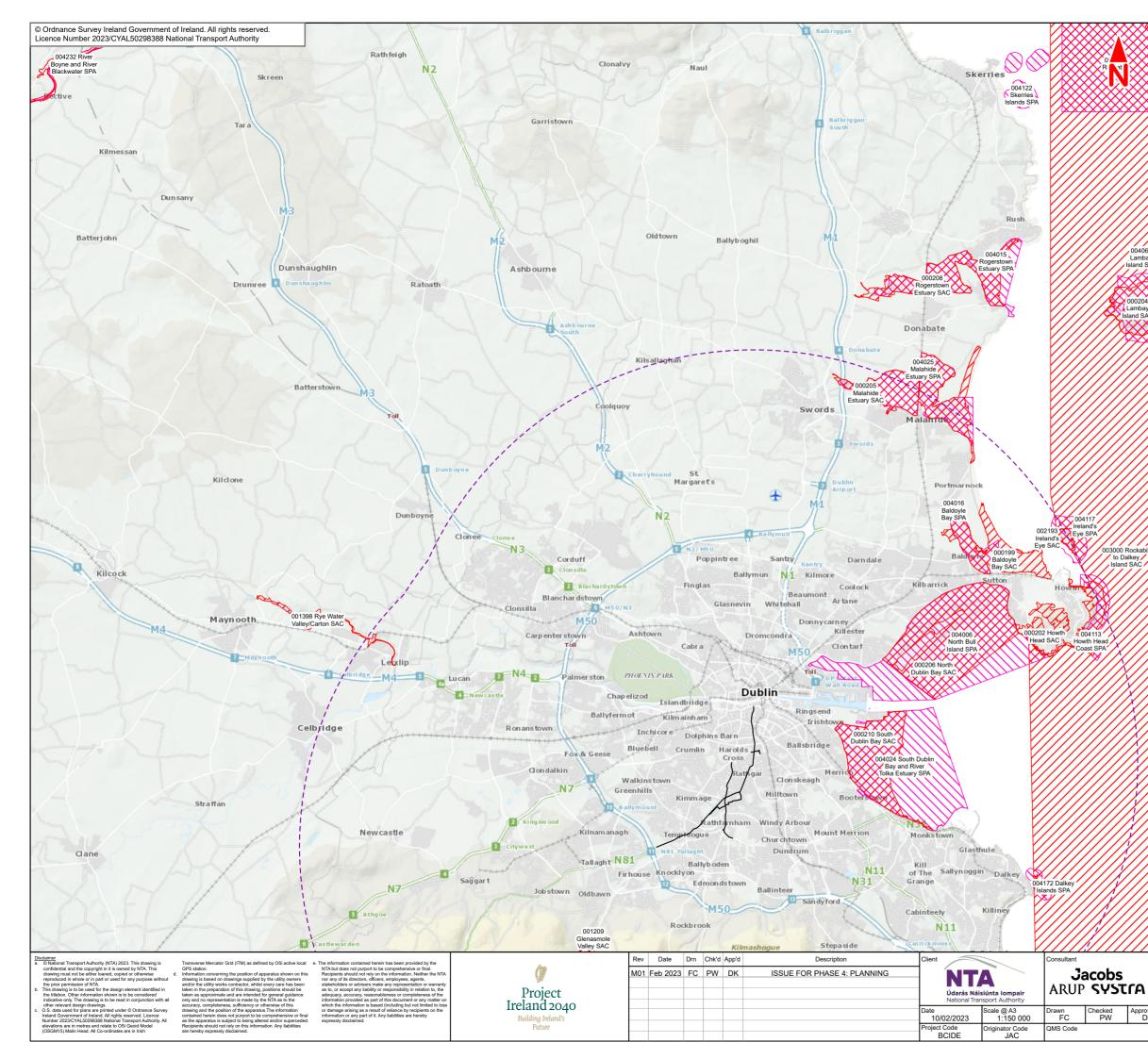


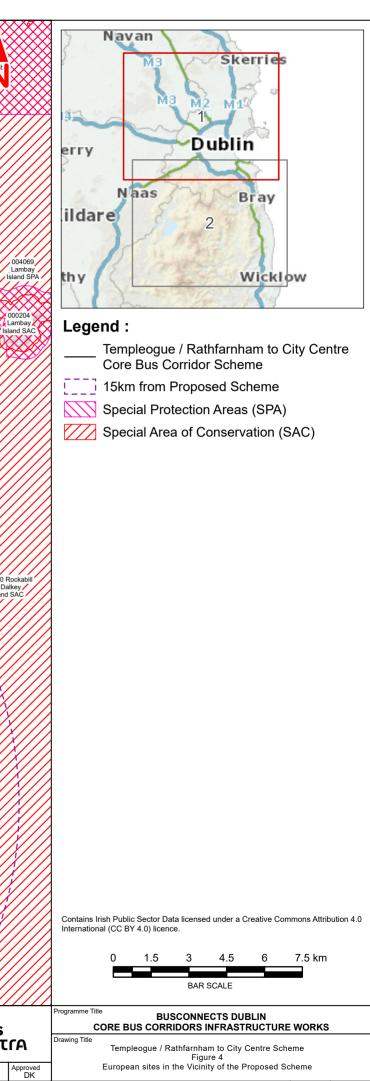


ver	Maynooth NB NI Celbridge ND Dublin M50-NB1 M11 Bray
	Legend :
	Templeogue / Rathfarnham to City Centre
	Core Bus Corridor Scheme
	Scheme Waterbody Crossings
	Canal Waterbody WFD Status 2016 - 2021
	Good
	River Waterbody WFD Status 2016 - 2021 Good
	Good Moderate
	Poor
	Transitional Waterbody WFD Status 2016 - 2021
	Good
	Moderate
	Poor
The second	Coastal Waterbody WFD Status 2016 - 2021
1	Good
$\boldsymbol{\mathcal{L}}$	
$\langle \rangle$	
nsgrang	
Kill	
THE Gr EAM_010	
$\leq$	
nelscou	
Cab	Contains Irish Public Sector Data licensed under a Creative Commons Attribution 4.0 International (CC BY 4.0) licence.
1	0 0E 1 1E 0 0Ekm
	0 0.5 1 1.5 2 2.5 km
	BAR SCALE
	Programme Title BUSCONNECTS DUBLIN CORE BUS CORRIDORS INFRASTRUCTURE WORKS
TA	Drawing Title Templeogue / Rathfarnham to City Centre Core Bus Corridor Scheme
Approved	Figure 3 Hydrological Connectivity to the Proposed Scheme
DK	Drawing File Name         Sheet Number         Status         Rev           BCIDE-JAC-ENV_BD-1012_XX_00-DR-GG-1003         1 of 1         A         M01

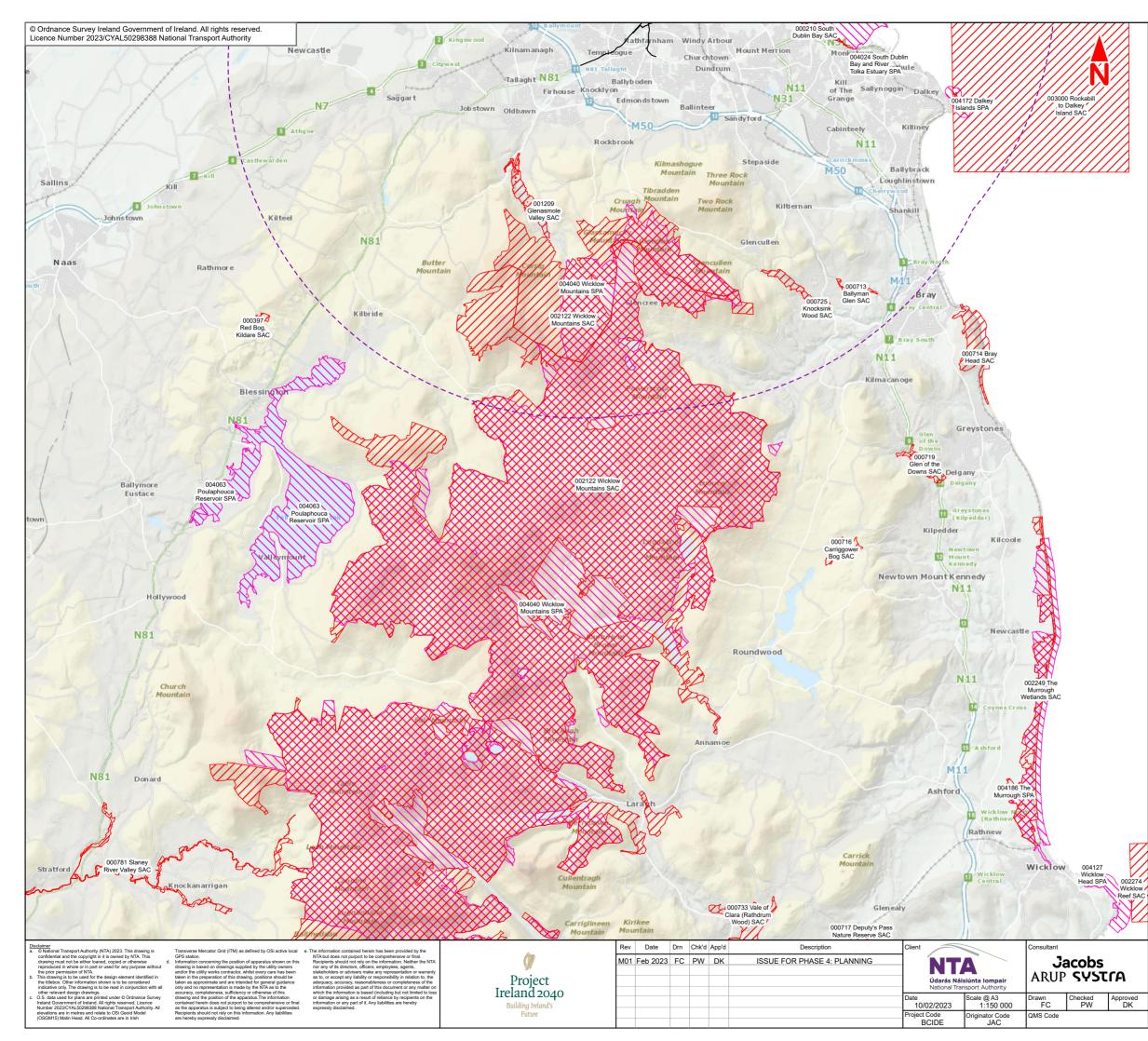
## **Figure 4** European Sites in the Vicinity of the Proposed Scheme







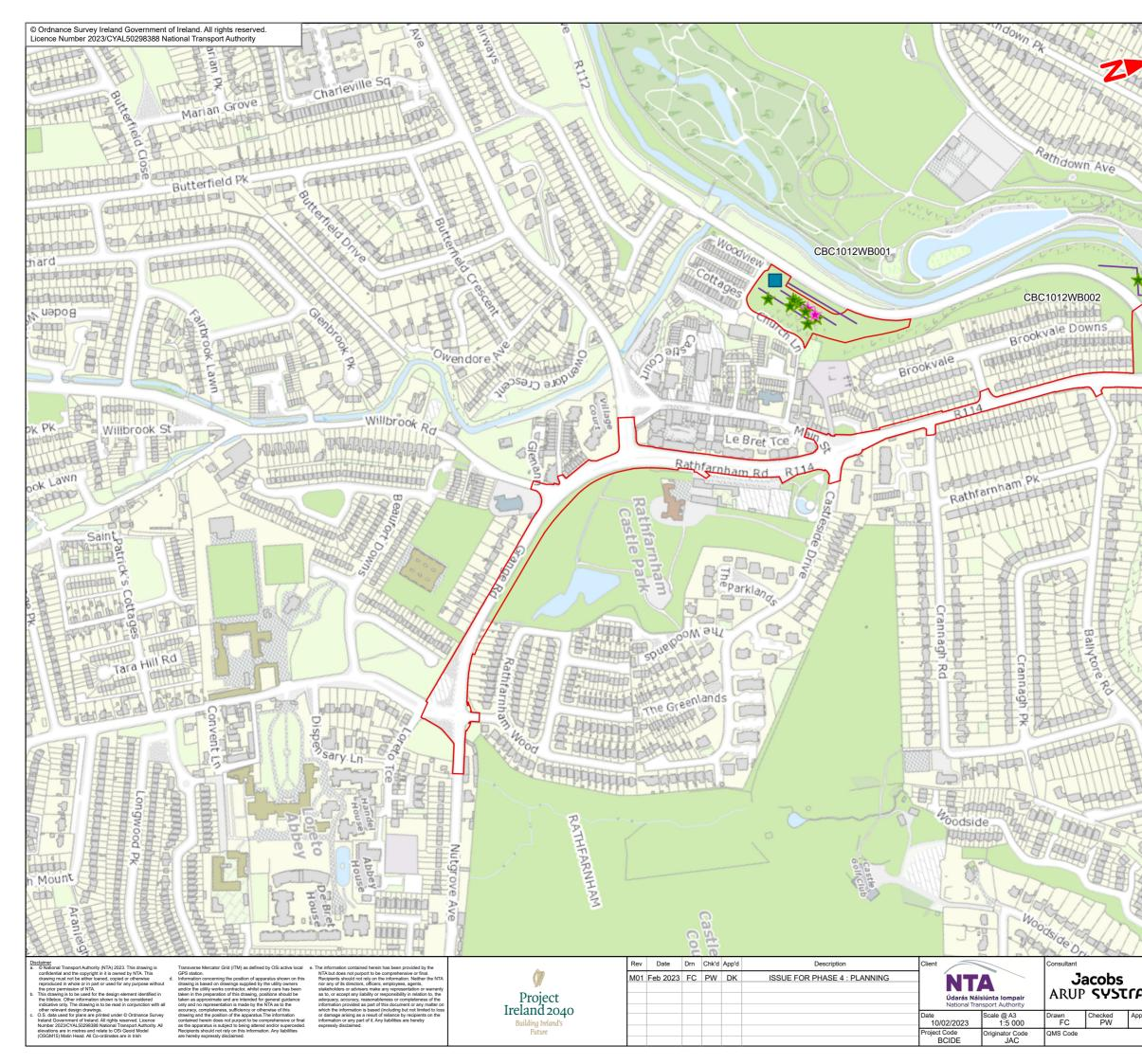
BCIDE-JAC-EINV_BD-1012_XX_00-DR-GG-1090	1012	A	IVIU I
BCIDE-JAC-ENV BD-1012 XX 00-DR-GG-1090		A	M01
Drawing File Name	Sheet Number	Status	Rev



Navan
M3 Skerries
a bar at a
M3 M2 M12
and the second
erry Dublin
Naas Bray
ildare 2
A MARCE A
1 Property A
thy Wicklow
Logond :
Legend :
Templeogue / Rathfarnham to City Centre Core Bus Corridor Scheme
15km from Proposed Scheme
Special Protection Areas (SPA)
Special Area of Conservation (SAC)
Contains Irish Public Sector Data licensed under a Creative Commons Attribution 4.0
International (CC BY 4.0) licence.
0 1.5 3 4.5 6 7.5 km
BAR SCALE
Programme Title BUSCONNECTS DUBLIN
CORE BUS CORRIDORS INFRASTRUCTURE WORKS Drawing Title
Templeogue / Rathfarnham to City Centre Scheme Figure 4
European sites in the Vicinity of the Proposed Scheme
Drawing File Name         Sheet Number         Status         Rev           BCIDE-JAC-ENV         BD-1012         XX         00-DR-GG-1091         2 of 2         A         M01

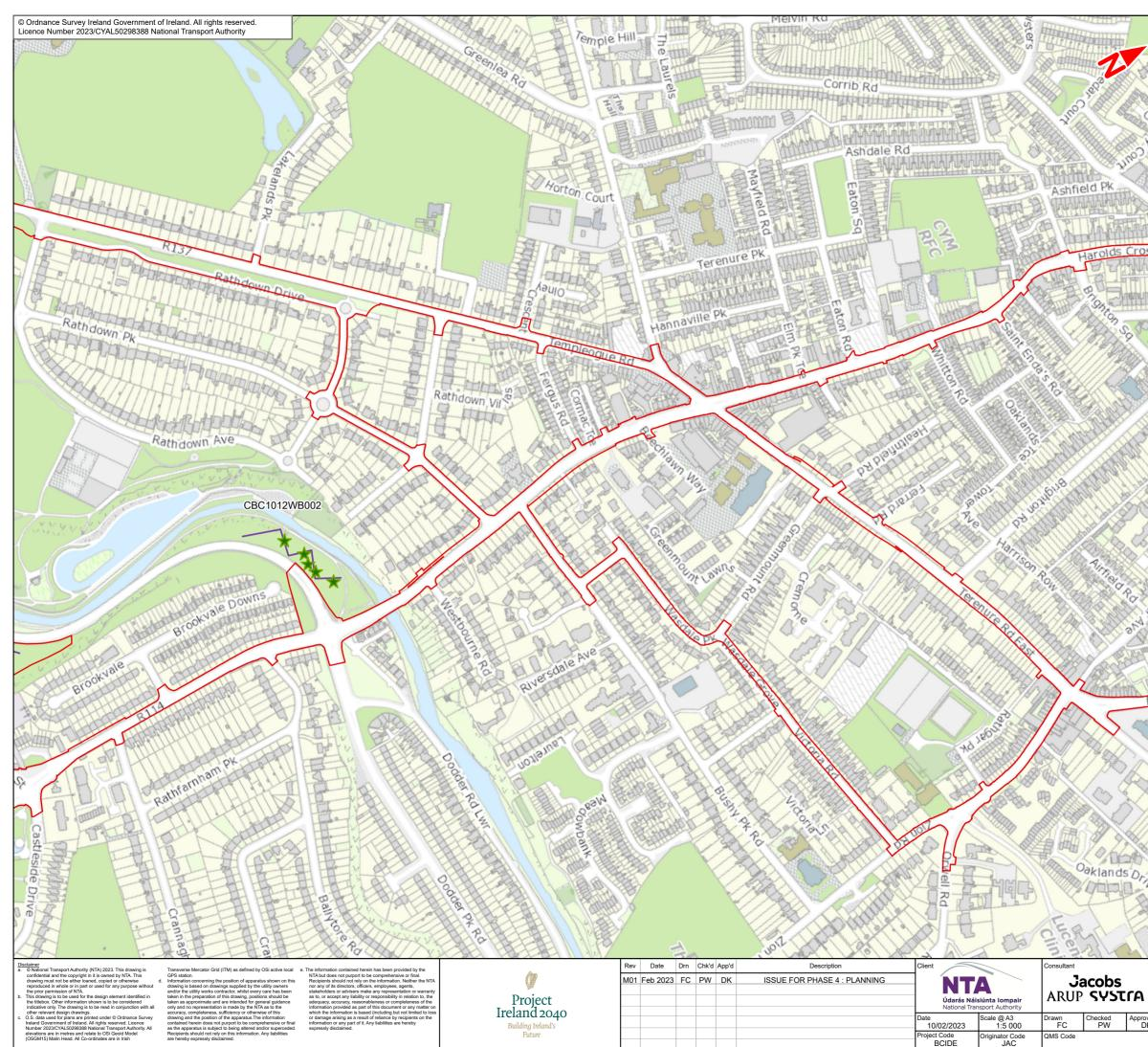
## **Figure 5** Wintering Bird Survey Results





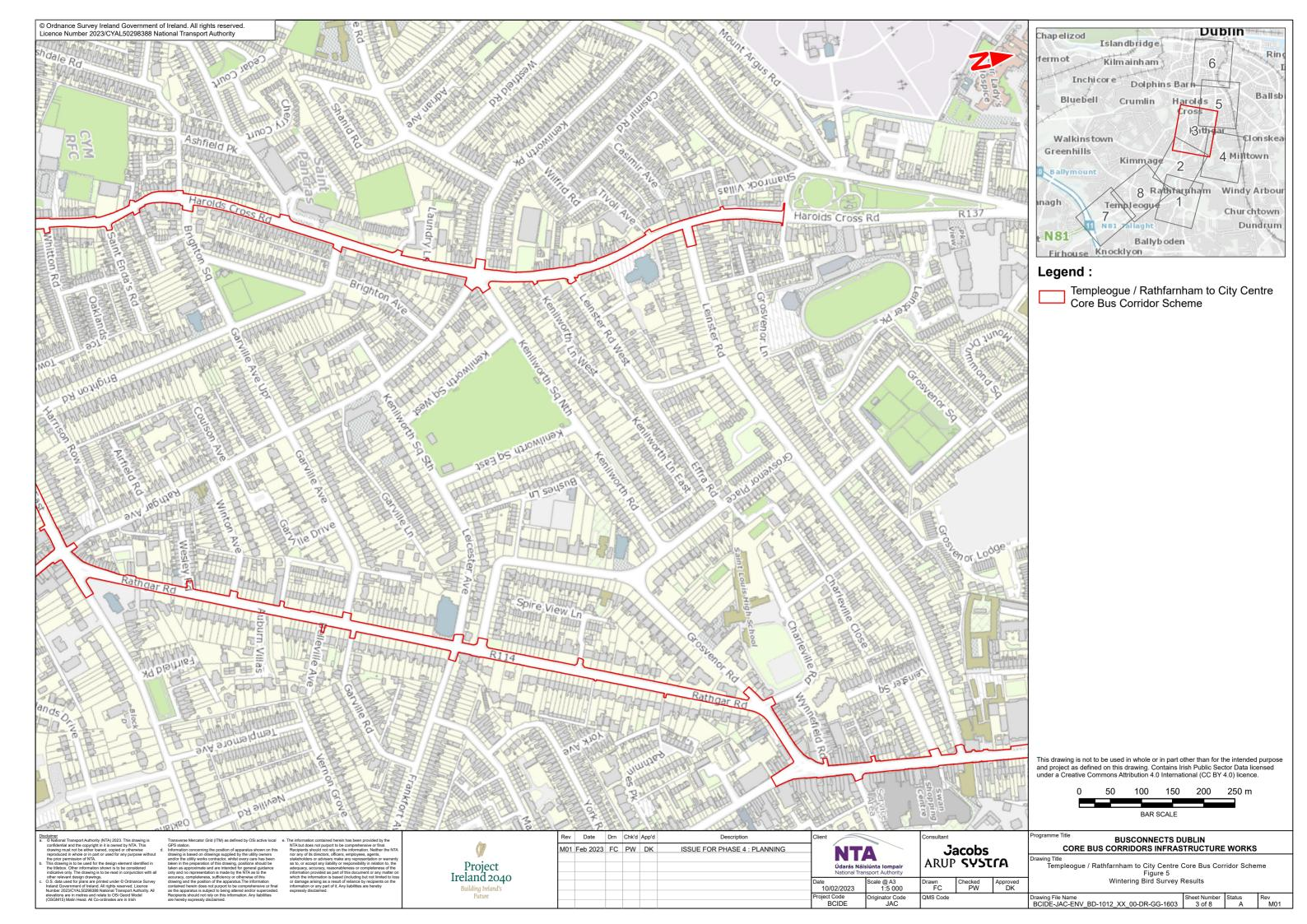
PAD	Chap elizod Dublin
<u>1</u>	Islandbridge Ring
HT.	
X	Inchicore Dolphins Bark Ballsb
HAR	Bluebell Crumlin Harold's 5
HA	13ith dat
YD	Greenhills
AT	Ballymount Kimmage 2
A	8 Raditauham Windy Arbour
	inagh Templeogue 1 Churchtown
$\times$	II NS1 allaght Dundrum
	t-N81 Eirhouse Knocklyon
X	Legend : Templeogue / Rathfarnham to City Centre
	Core Bus Corridor Scheme
	—— Winter Bird Survey Transects
	BoCCI Amber List Bird Species
]	★ Black-headed Gull
71	★ Herring Gull
4	BoCCI Green List Bird Species
14	Grey heron
14	
-	
E	
E	
AF	
AL.	
7.4	
XXX	
$\bigcirc$	
H-	
T	
日田	
时日	
TA	
The second	
21	
Ad	This drawing is not to be used in whole or in part other than for the intended purpose and project as defined on this drawing. Contains Irish Public Sector Data licensed
2H	under a Creative Commons Attribution 4.0 International (CC BY 4.0) licence. 0 50 100 150 200 250 m
AB.	
Tr	BAR SCALE
	Programme Title BUSCONNECTS DUBLIN CORE BUS CORRIDORS INFRASTRUCTURE WORKS
A	Drawing Title Templeogue / Rathfarnham to City Centre Core Bus Corridor Scheme
proved DK	Figure 5 Wintering Bird Survey Results

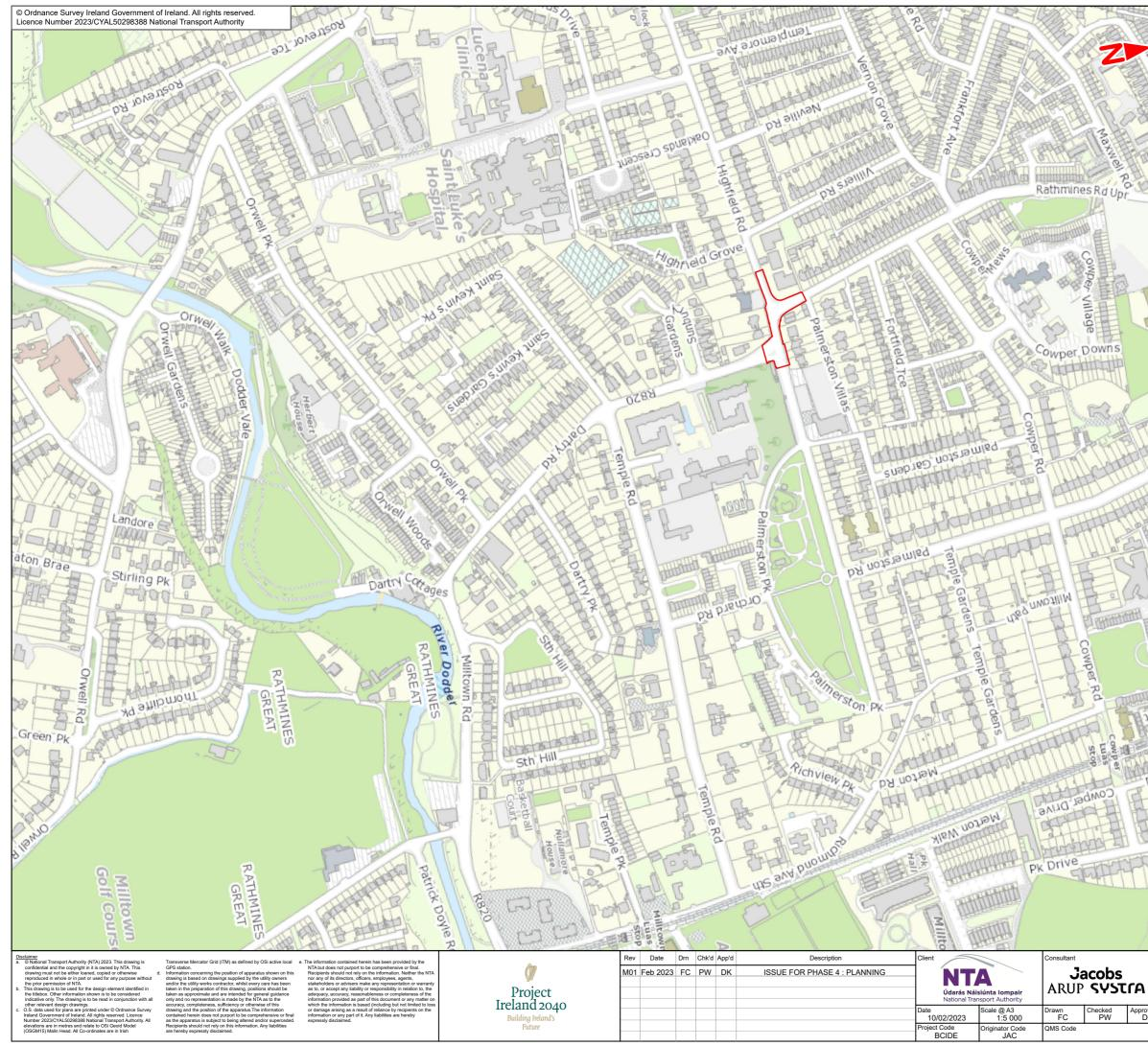
Drawing File Name	Sheet Number	Status	Rev
BCIDE-JAC-ENV_BD-1012_XX_00-DR-GG-1601	1 of 8	A	M01



Dublin Chap elizod Islandbridge Rin fermot Kilmainham 6 Inchicore **Dolphins Barr** Ballsb Bluebell Crumlin Harolds 5 Cross Bithgar Walkinstown Clonskea Greenhills 4 Milltown Kimmage Ballymount 8 Rathar Windy Arbour nagh Templeogu Churchtown Dundrum N81 Ballyboden Firhouse Knocklyon Legend : Templeogue / Rathfarnham to City Centre Core Bus Corridor Scheme — Winter Bird Survey Transects **BoCCI Amber List Bird Species** ★ Black-headed Gull This drawing is not to be used in whole or in part other than for the intended purpose and project as defined on this drawing. Contains Irish Public Sector Data licensed under a Creative Commons Attribution 4.0 International (CC BY 4.0) licence. 100 150 200 250 m 50 BAR SCALE rogramme Title Title BUSCONNECTS DUBLIN CORE BUS CORRIDORS INFRASTRUCTURE WORKS Drawing Title Templeogue / Rathfarnham to City Centre Core Bus Corridor Scheme Figure 5 Wintering Bird Survey Results Approved DK

Drawing File Name	Sheet Number	Status	Rev
BCIDE-JAC-ENV_BD-1012_XX_00-DR-GG-1602	2 of 8	A	M01

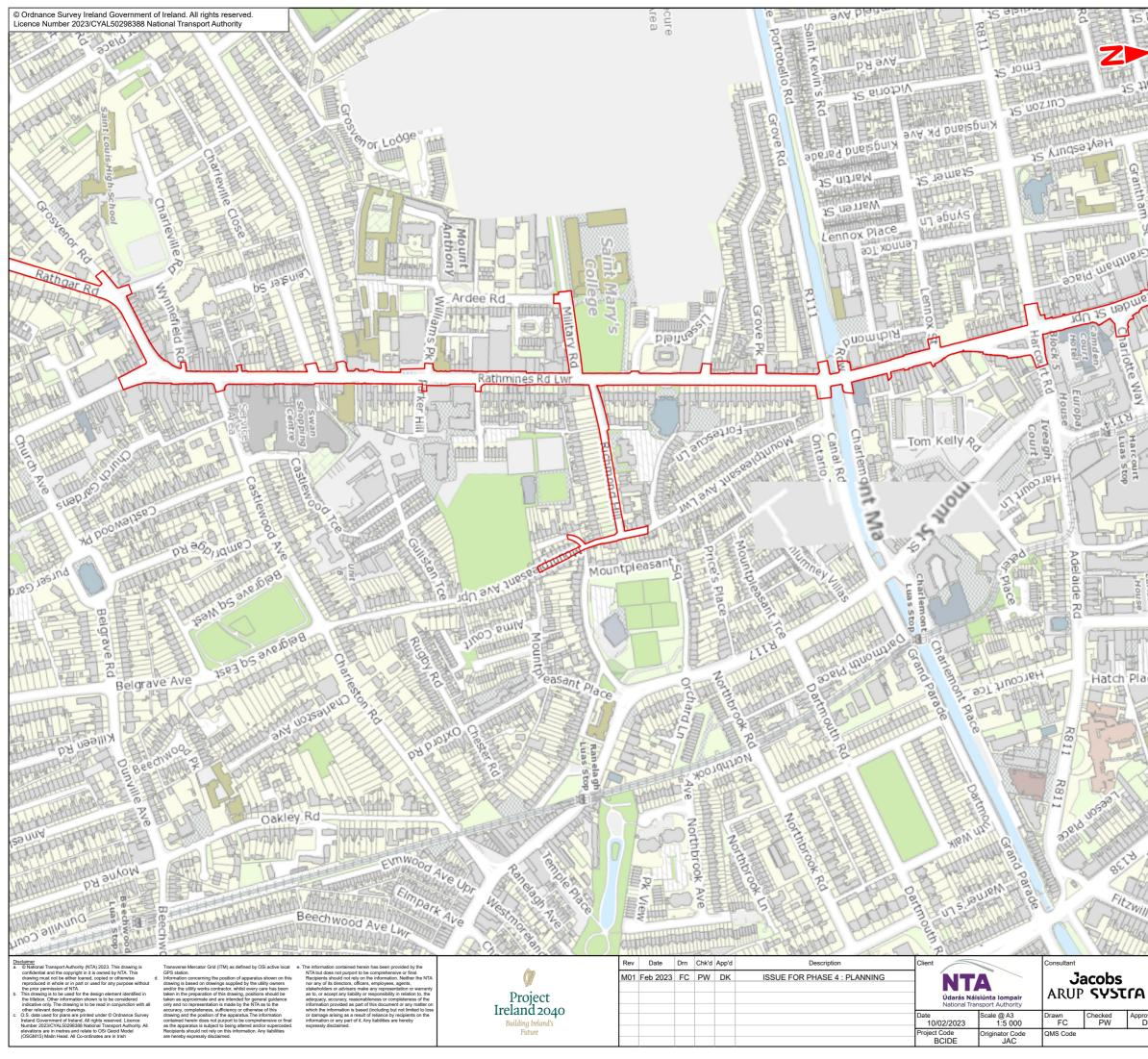




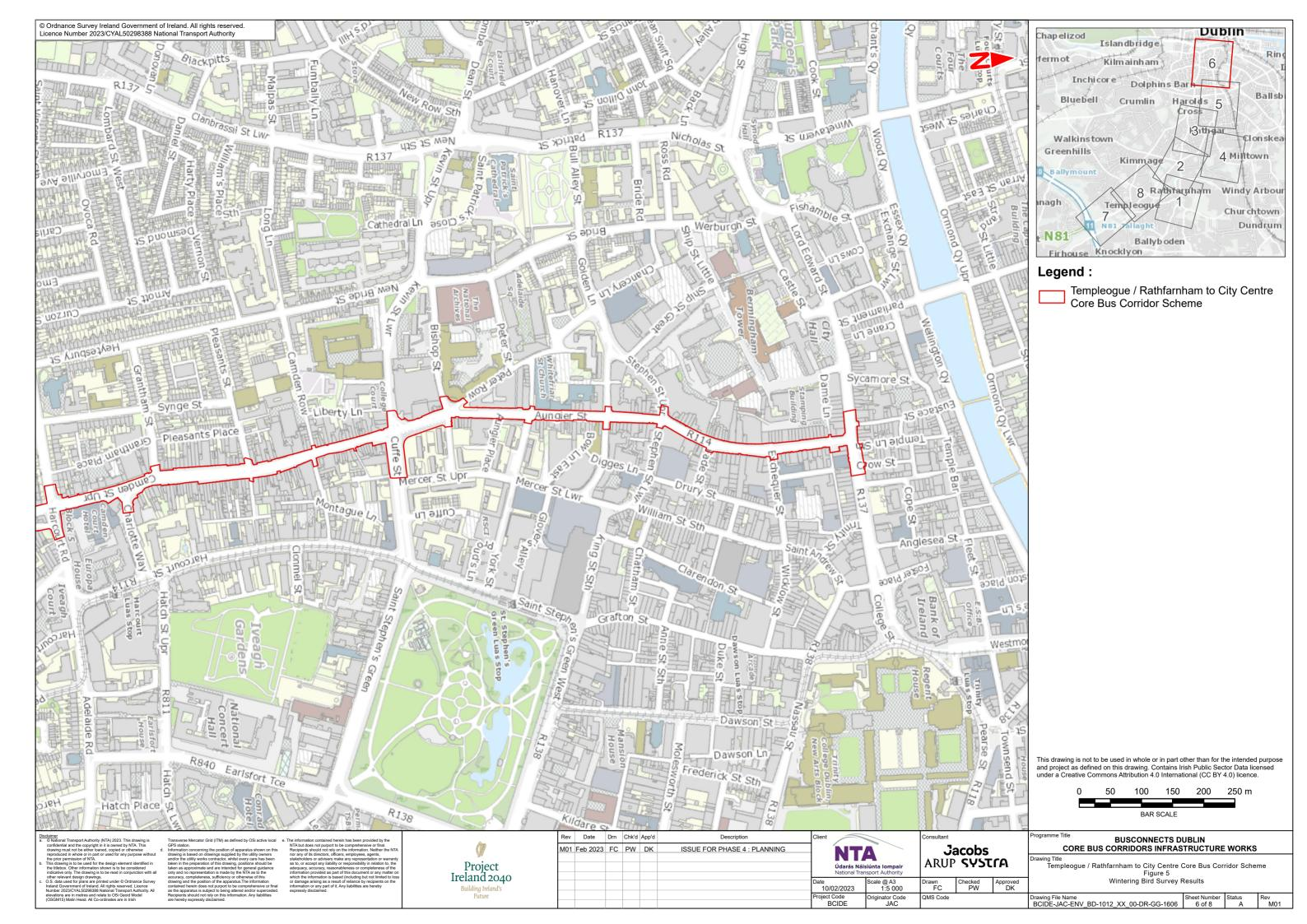
Dublin Chap elizod Islandbridge Rin 7 fermot Kilmainham 6 Inchicore **Dolphins Barn** Ballsb Bluebell Harolds 5 Crumlin Cross Bithga Walkinstown Clonskea Greenhills 4 Milltown Kimm,ag∉ Rd 2 8 Rathan Windy Arbour nagh Templeogu Churchtown Dundrum N81 Ballyboden Eirhouse Knocklyon Legend : Templeogue / Rathfarnham to City Centre Core Bus Corridor Scheme This drawing is not to be used in whole or in part other than for the intended purpose and project as defined on this drawing. Contains firsh Public Sector Data licensed under a Creative Commons Attribution 4.0 International (CC BY 4.0) licence. 100 150 200 250 m 50 0 BAR SCALE Programme Title Title BUSCONNECTS DUBLIN CORE BUS CORRIDORS INFRASTRUCTURE WORKS wina Title Templeogue / Rathfarnham to City Centre Core Bus Corridor Scheme Figure 5 Wintering Bird Survey Results Approved DK

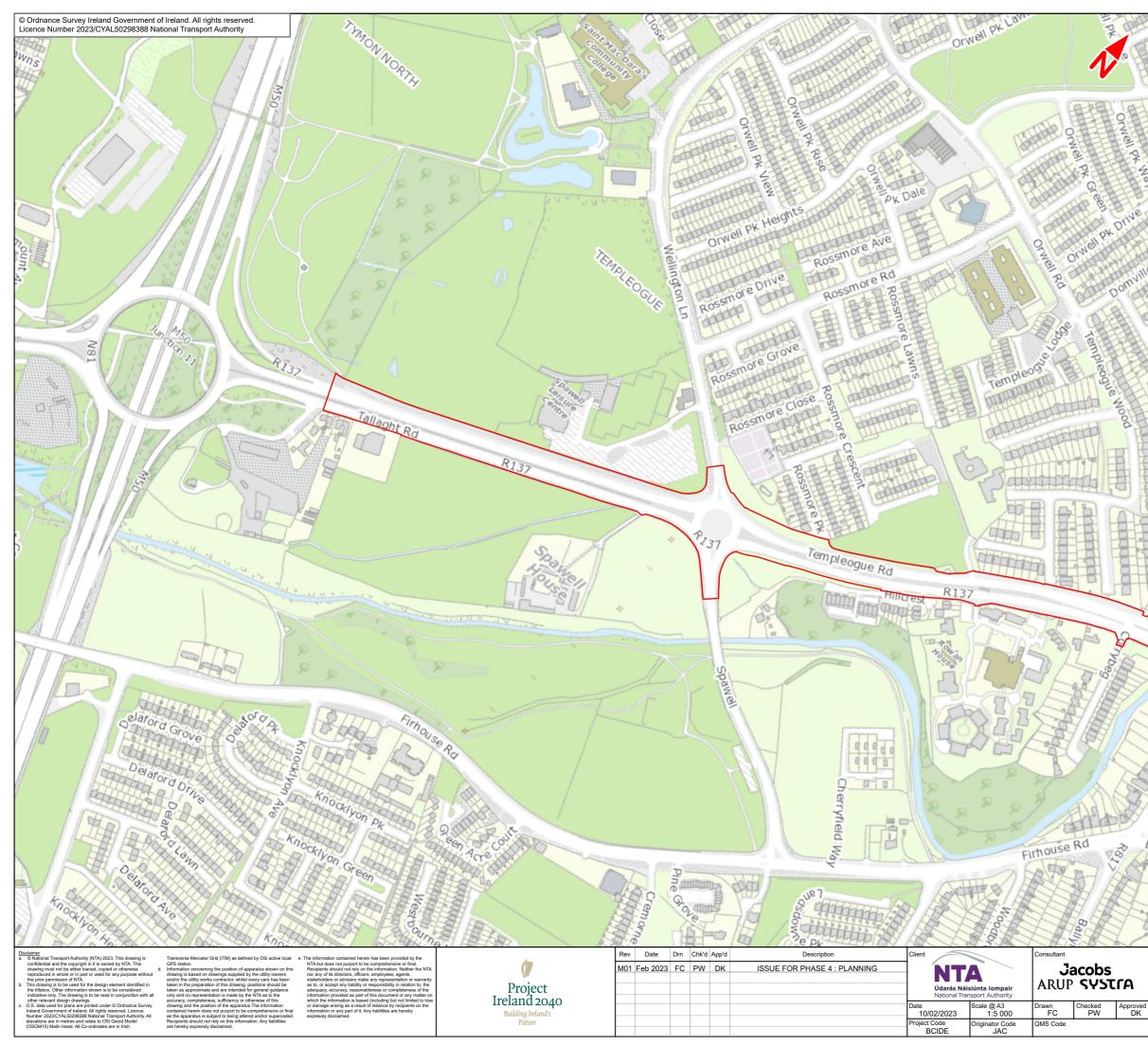
 Drawing File Name
 Sheet Number
 Status
 Rev

 BCIDE-JAC-ENV\_BD-1012\_XX\_00-DR-GG-1604
 4 of 8
 A
 M01



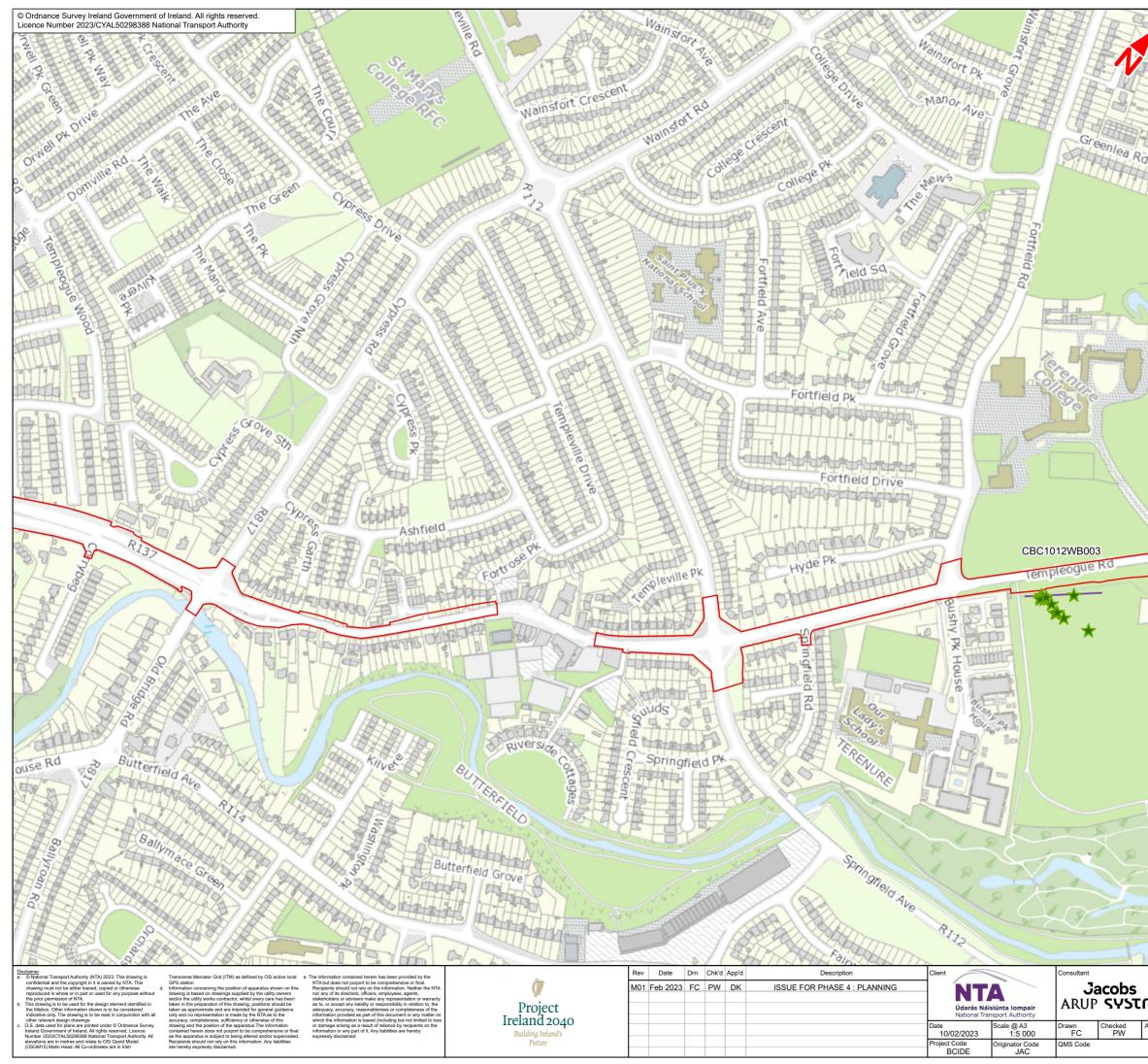
Dublin Chapelizod Islandbridge Rin ZD fermot Kilmainham 6 Inchicore **Dolphins Barr** 15, 2201 Ballsb Bluebell Crumlin Harolds 5 Cros Bithgar Walkinstown Clonskea Greenhills 4 Milltown Kimmage 2 8 Rathan Windy Arbour nagh Templeogu 5 Churchtown 7 Dundrum 24JUB10 N81 Ballyboden Firhouse Knocklyon Legend : uəpu Templeogue / Rathfarnham to City Centre  $\cap$ Core Bus Corridor Scheme Hatch Place BELA This drawing is not to be used in whole or in part other than for the intended purpose and project as defined on this drawing. Contains firsh Public Sector Data licensed under a Creative Commons Attribution 4.0 International (CC BY 4.0) licence. 100 150 200 250 m 50 BAR SCALE Title BUSCONNECTS DUBLIN CORE BUS CORRIDORS INFRASTRUCTURE WORKS rogramme Title wing Title Templeogue / Rathfarnham to City Centre Core Bus Corridor Scheme Figure 5 Wintering Bird Survey Results Approved DK Drawing File Name BCIDE-JAC-ENV\_BD-1012\_XX\_00-DR-GG-1605 heet Number 5 of 8 M01





Dublin Chap elizod Islandbridge Rin fermot Kilmainham 6 Inchicore **Dolphins Barr** Ballsb Bluebell Harolds 5 Crumlin Cross Bithgar 3 Walkinstown Clonskea Greenhills 4 Milltown Kimmage Ballymount B 8 Rathan Windy Arbour nagh Templeogu # Churchtown Dundrum N81 Ballyboden Dom Firhouse Knocklyon Legend : Templeogue / Rathfarnham to City Centre Core Bus Corridor Scheme Pap This drawing is not to be used in whole or in part other than for the intended purpose and project as defined on this drawing. Contains firsh Public Sector Data licensed under a Creative Commons Attribution 4.0 International (CC BY 4.0) licence. 100 150 200 250 m 50 0 BAR SCALE rogramme Title Title BUSCONNECTS DUBLIN CORE BUS CORRIDORS INFRASTRUCTURE WORKS Drawing Title Templeogue / Rathfarnham to City Centre Core Bus Corridor Scheme Figure 5 Wintering Bird Survey Results Approved DK

	Sheet Number	Status	Rev
BCIDE-JAC-ENV_BD-1012_XX_00-DR-GG-1607	7 01 8	A	M01



	Chapelizod
H	ferm ot Kilmainham 6
	Inchicore Dolphins Barn
THE	Bluebell Crumlin Harolds 5 Ballsb
田田	cross
时国	Walkinstown
HH-	Greenhills Kimmage 2 4 Milltown
UT	Ballymount
\$	nagh Templeogue 1
Colle	7 NS1 allaght Dundrum
03	t-N81 Ballyboden
	Eichouse Knocklyon
	Templeogue / Rathfarnham to City Centre
	Core Bus Corridor Scheme
	—— Winter Bird Survey Transects
	BoCCI Amber List Bird Species
	★ Black-headed Gull
No. No.	
and c	
9	
Re	
-	This drawing is not to be used in whole or in part other than for the interded summer
$\leq$	This drawing is not to be used in whole or in part other than for the intended purpose and project as defined on this drawing. Contains Irish Public Sector Data licensed under a Creative Commons Attribution 4.0 International (CC BY 4.0) licence.
2	0 50 100 150 200 250 m
	BAR SCALE
	Programme Title BUSCONNECTS DUBLIN
ſA	CORE BUS CORRIDORS INFRASTRUCTURE WORKS Drawing Title
Approved	Templeogue / Rathfarnham to City Centre Core Bus Corridor Scheme Figure 5 Wintering Bird Survey Results
DK	

Drawing File Name	Sheet Number	Status	Rev
BCIDE-JAC-ENV_BD-1012_XX_00-DR-GG-1608	8 of 8	A	M01