
Chapter 10 Population

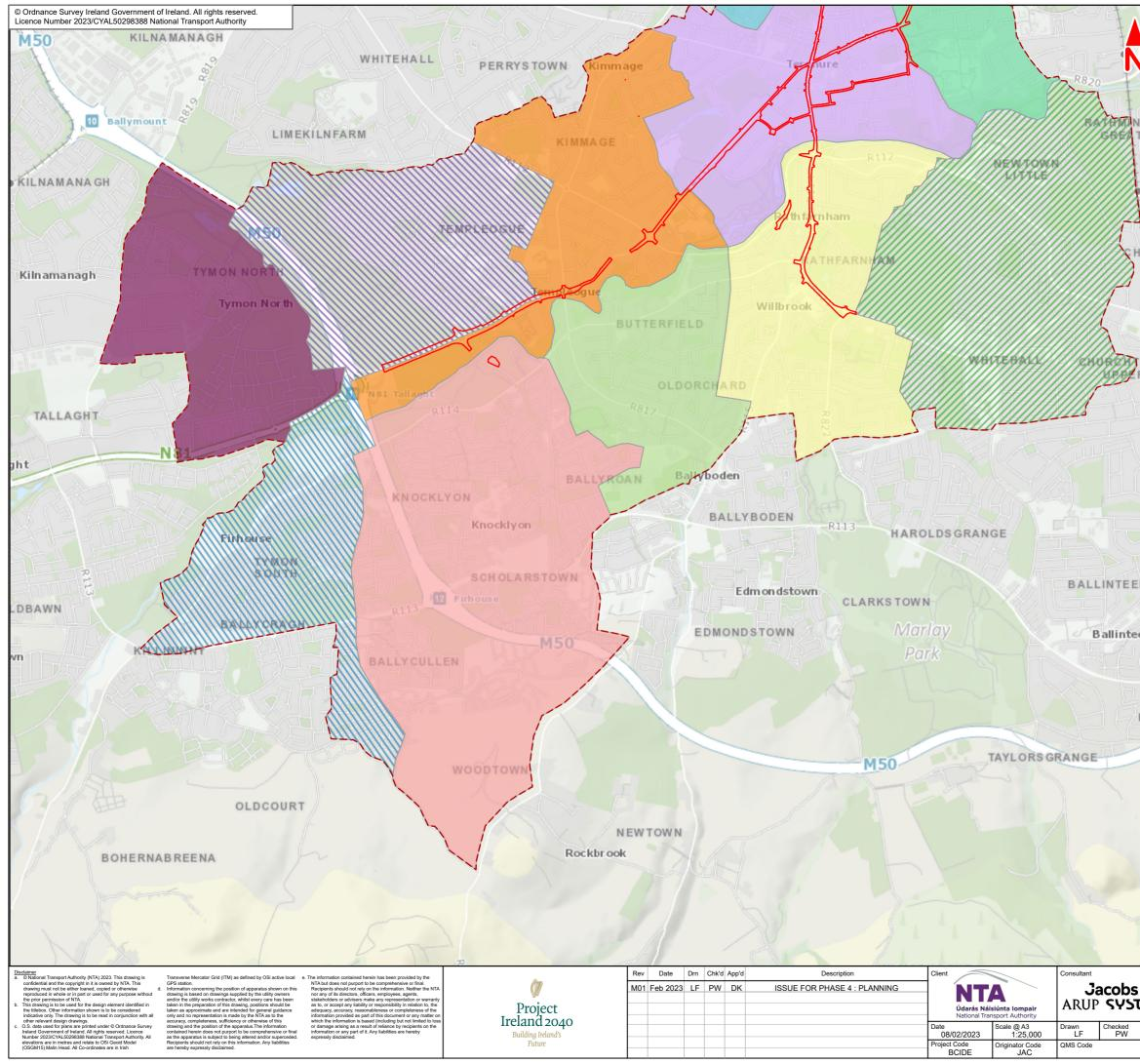




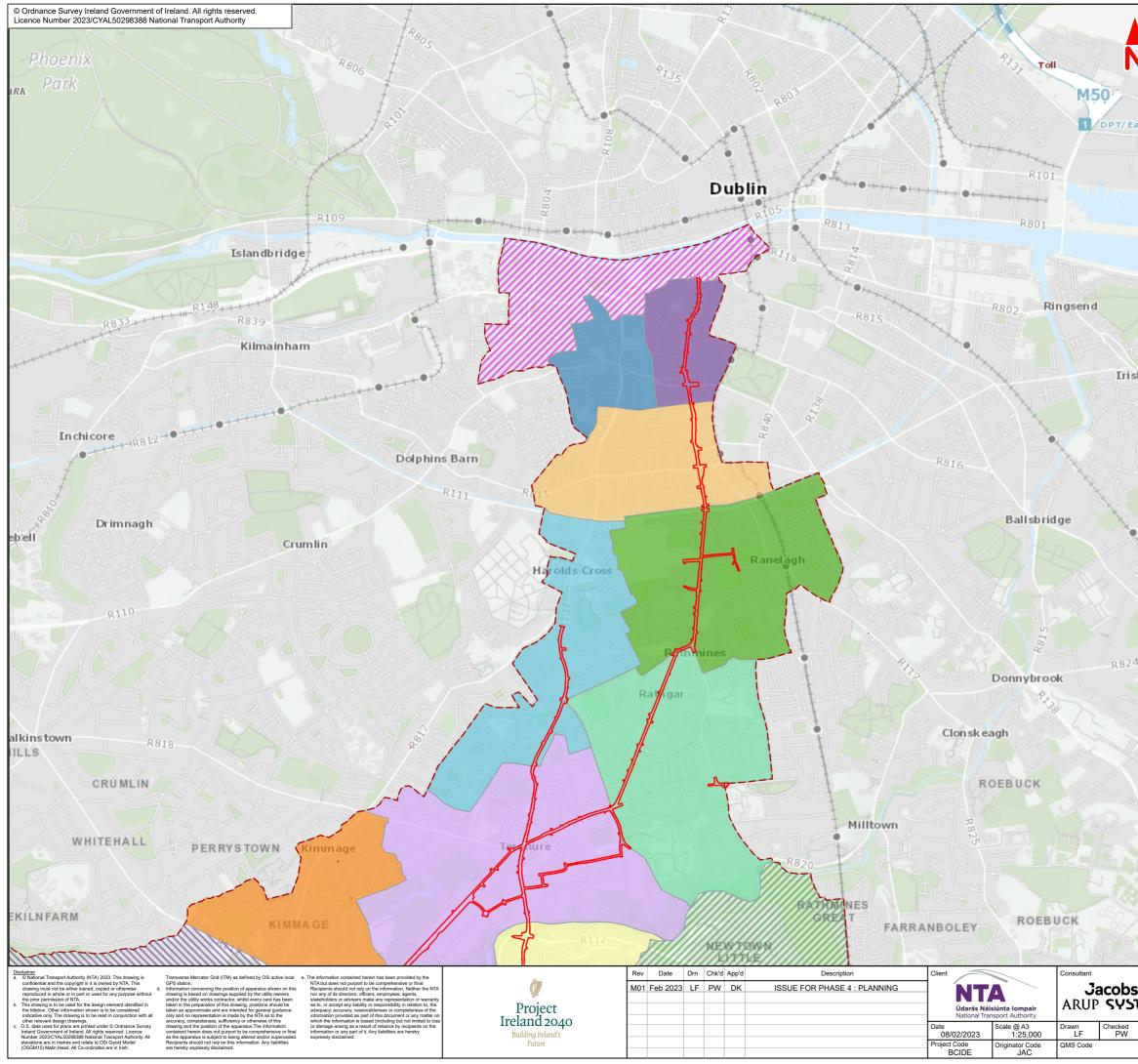
10.1 Community Study Area







NES T Win HURC	нт	Celbridge Dublin Celbridge Dublin Newcastle I M50 N31 Bray Blessington Greystones
Chur	cht	Tamplaagua / Bathfamham ta City Cantra Cara Bua Carridar Sahama
	IDF	Study Area Community Area Knocklyon Firhouse Tallaght Tymon Willington Rathfarnham Churchtown Terenure Rathgar Harolds Cross
		This drawing is not to be used in whole or in part other than for the intended purpose and project as defined on this drawing. Contains Irish Public Sector Data licensed under a Creative Commons Attribution 4.0 International (CC BY 4.0) license.
		0 0.25 0.5 1 1.5 km
		BAR SCALE
1	4	Programme Title BUSCONNECTS DUBLIN
5		BUSCONNECTS DUBLIN CORE BUS CORRIDORS INFRASTRUCTURE WORKS Drawing Title
ΑΊΤ		Figure 10.1 Community Study Area
Approv DI		Drawing File Name Sheet Number Status Rev
		Drawing File Name Sheet Number Status Rev BCIDE-JAC-ENV PO-1012 XX 00-DR-GG-0001 1 of 2 A M01



ast Wall R	Donabate M1 M2 M2 Malahide N1 M1 M1 M1 M1 M1 M1 M1 M1 M1 M1 M1 M1 M1
	Bray
	Legend :
	Templeogue / Rathfarnham to City Centre Core Bus Corridor Scheme
	Study Area
	Community Area
shtown	Willington
	Templeogue
	Rathfarnham
	Churchtown
	Terenure
	Rathgar
Sandyi	Harolds Cross
	Rathmines
\mathcal{A}	Harrington Street
AV C	Whitefriar Street
- X -	Francis Street
ST	Meath Street and Merchants Quay
RIJO	
A-A	This drawing is not to be used in whole or in part other than for the intended purpose
	and project as defined on this drawing. Contains Irish Public Sector Data licensed under a Creative Commons Attribution 4.0 International (CC BY 4.0) license.
	0 0.25 0.5 1 1.5 km
	BAR SCALE
	Programme Title BUSCONNECTS DUBLIN
5	CORE BUS CORRIDORS INFRASTRUCTURE WORKS
S TIA	Drawing Title Figure 10.1 Community Study Area
Approved DK	
	Drawing File Name Sheet Number Status Rev BCIDE-JAC-ENV PO-1012 XX 00-DR-GG-0002 2 of 2 A M01